ORDINANCE NO. 3456

AN ORDINANCE ANNEXING TERRITORY TO THE CITY OF GRAND JUNCTION, COLORADO

DM SOUTH ANNEXATION #2

APPROXIMATELY 1.712 ACRES

LOCATED AT 511 30 ROAD AND INCLUDES A PORTION OF 30 ROAD R.O.W.

WHEREAS, on the 4th day of September, 2002, the City Council of the City of Grand Junction considered a petition for the annexation of the following described territory to the City of Grand Junction; and

WHEREAS, a hearing on the petition was duly held after proper notice on the 16th day of October, 2002; and

WHEREAS, the City Council determined that said territory was eligible for annexation and that no election was necessary to determine whether such territory should be annexed;

NOW, THEREFORE, BE IT ORDAINED BY THE CITY COUNCIL OF THE CITY OF GRAND JUNCTION, COLORADO:

That the property situate in Mesa County, Colorado, and described to wit:

A certain parcel of land lying in the Southeast Quarter of the Southeast Quarter (SE 1/4 SE 1/4) of Section 8 and the Southwest Quarter of the Southwest Quarter (SW 1/4 SW 1/4) of Section 9, all lying in Township 1 South, Range 1 East of the Ute Meridian, County of Mesa, State of Colorado, being more particularly described as follows:

COMMENCING at the Northwest corner of said SW 1/4 SW 1/4 of Section 9, and considering the West line of the SW 1/4 SW 1/4 of said Section 9 to bear S 00°07'28" E with all bearings contained herein being relative thereto; thence from said Point of Commencement, N 89°58'02" E along the North line of the SW 1/4 SW 1/4 of said Section 9, a distance of 40.00 feet; thence S 00°07'28" E along a line 40.00 feet East of and parallel to, the West line of the SW 1/4 SW 1/4 of said Section 9, also being the existing East right of way for 30 Road as now in use, a distance of 141.00 feet; thence S 89°58'02" W a distance of 2.00 feet to the POINT OF BEGINNING; thence from said Point of Beginning, S 00°07'28" E along a line 38.00 feet East of and parallel to the West line of the SW 1/4 SW 1/4 of said Section 9, a distance of 450.00 feet; thence N 89°52'32" E a distance of 2.00 feet; thence S 00°07'28" E, along said East right of way for 30 Road, a

distance of 88.86 feet; thence S 89°52'32" W a distance of 370.62 feet, more or less, to a point on the East line of Ford Subdivision, as same is recorded in Plat Book 7, Page 50 of the Public Records of Mesa County, Colorado; thence N 00°06'27" W, along said East line, a distance of 200.00 feet; thence N 89°52'32" E a distance of 366.56 feet, more or less, to a point on a line 36.00 feet East of and parallel to the West line of the SW 1/4 SW 1/4 of said Section 9; thence N 00°07'28" W, along said parallel line, a distance of 338.87 feet; thence N 89°58'02" E a distance of 2.00 feet, more or less, to the Point of Beginning.

CONTAINING 1.7120 Acres (74,574.22 Square Feet) more or less, as described

INTRODUCED on first reading on the 4th day of September, 2002.

ADOPTED and ordered published this 16th day of October, 2002.

Attest:

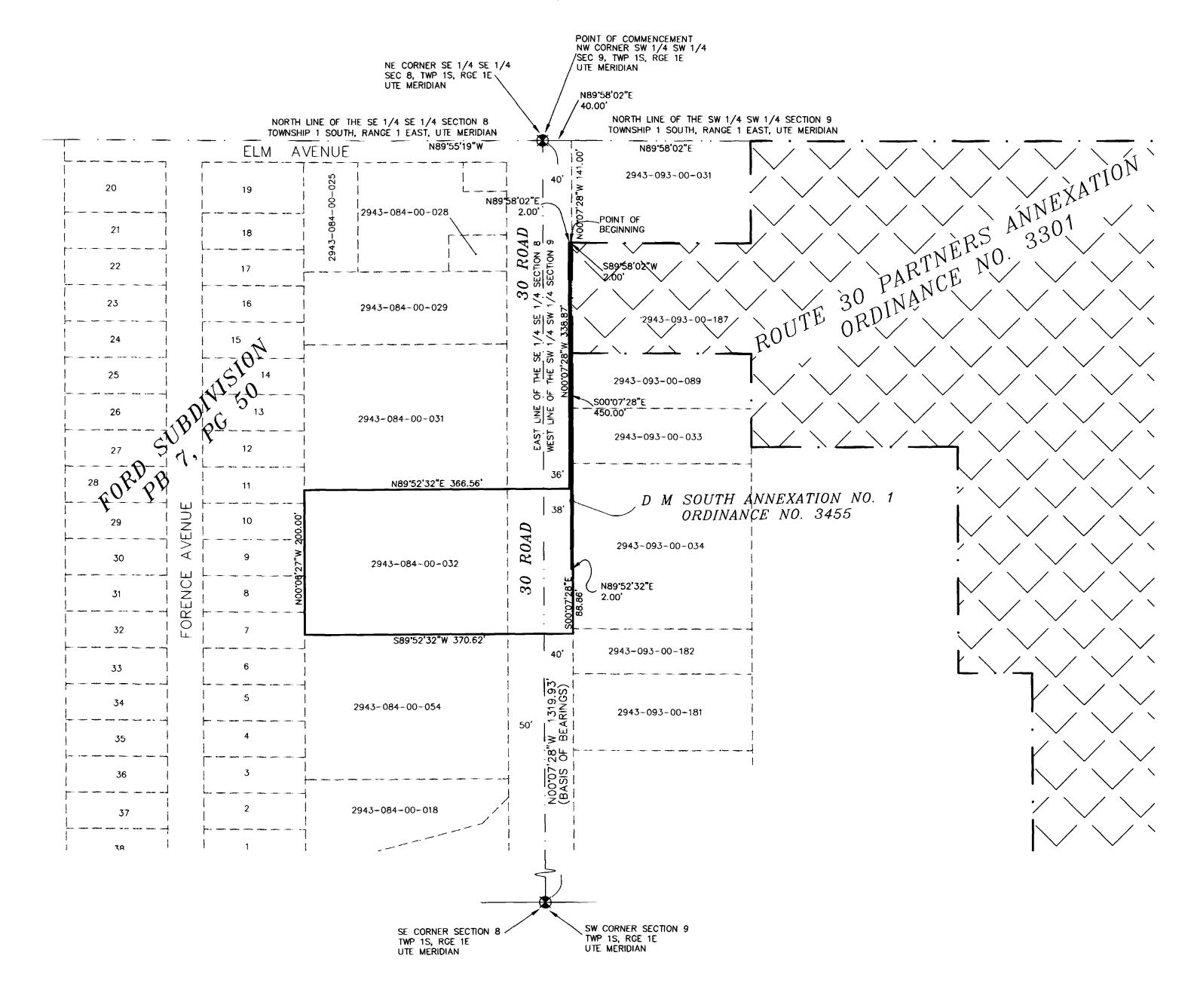
/s/: Cindy Enos-Martinez President of the Council

/s/: Stephanie Tuin

City Clerk

D M SOUTH ANNEXATION NO. 2

SITUATE IN THE SW 1/4 OF THE SW 1/4 OF SECTION 9
AND THE SE 1/4 OF THE SE 1/4 OF SECTION 8
TOWNSHIP 1 SOUTH, RANGE 1 EAST, UTE MERIDIAN
COUNTY OF MESA, STATE OF COLORADO



THIS IS NOT A BOUNDARY SURVEY


AREA OF ANNEXATION

ANNEXATION PERIMETER
CONTIGUOUS PERIMETER
AREA IN SQUARE FEET
AREA IN ACRES

1818.92 FT. 452.00 FT. 74,574.22 1.7120

ORDINANCE NO. 3456

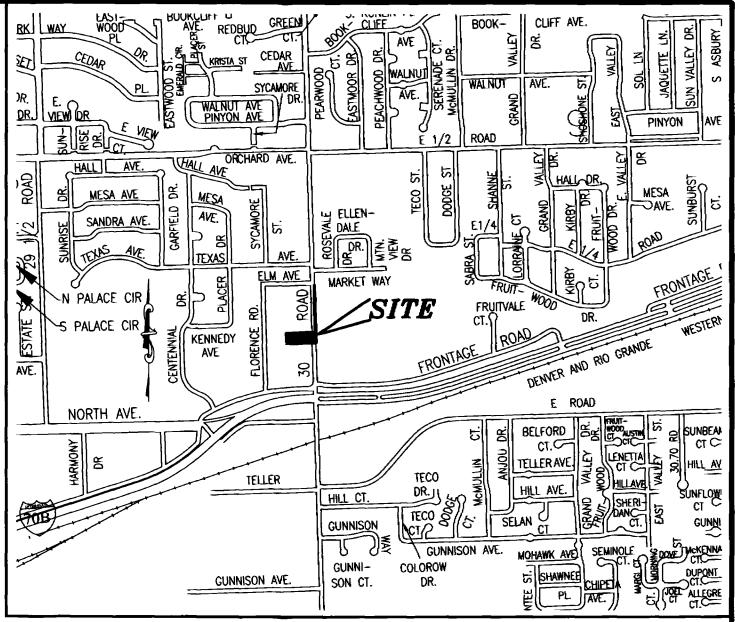
<u>EFFECTIVE DATE</u> November 17th, 2002



ANNEXATION BOUNDARY

EXISTING CITY LIMITS

SECTION OR ALIQUOT CORNER



VICINITY MAP (NOT TO SCALE)

Legal Description

A certain parcel of land lying in the Southeast Quarter of the Southeast Quarter (SE 1/4 SE 1/4) of Section 8 and the Southwest Quarter of the Southwest Quarter (SW 1/4 SW 1/4) of Section 9, all lying in Township 1 South, Range 1 East of the Ute Meridian, County of Mesa, State of Colorado, being more particularly described as follows

COMMENCING at the Northwest corner of said SW 1/4 SW 1/4 of Section 9, and considering the West line of the SW 1/4 SW 1/4 of said Section 9 to bear S 00°07'28" E with all bearings contained herein being relative thereto; thence from said Point of Commencement, N 89'58'02" E along the North line of the SW 1/4 SW 1/4 of said Section 9, a distance of 40.00 feet; thence S 00°07'28" E along a line 40 00 feet East of and parallel to, the West line of the SW 1/4 SW 1/4 of said Section 9, also being the existing East right of way for 30 Road as now in use, a distance of 141.00 feet; thence S 89'58'02" W a distance of 2.00 feet to the POINT OF BEGINNING, thence from said Point of Beginning, S 00°07′28″ E along a line 38 00 feet East of and parallel to the West line of the SW 1/4 SW 1/4 of said Section 9, a distance of 450.00 feet; thence N 89'52'32" E a distance of 2.00 feet, thence S 00°07'28" E, along said East right of way for 30 Road, a distance of 88 86 feet; thence S 89°52'32" W a distance of 370.62 feet, more or less, to a point on the East line of Ford Subdivision, as same is recorded in Plat Book 7, Page 50 of the Public Records of Mesa County, Colorado; thence N 00°06'27" W, along said East line, a distance of 200.00 feet; thence N 89'52'32" E a distance of 366.56 feet, more or less, to a point on a line 36 00 feet East of and parallel to the West line of the SW 1/4 SW 1/4 of said Section 9, thence N 00°07'28" W, along said parallel line, a distance of 338.87 feet; thence N 89'58'02" E a distance of 200 feet, more or less, to the Point of Beginning.

CONTAINING 1 7120 Acres (74,574 22 Square Feet) more or less, as described

The Description contained herein has been derived from subdivision plats and deed descriptions as they appear in the office of the Mesa County Clerk and Recorder This plat does not constitute a legal survey, and is not intended to be used as a means for establishing or verifying property boundary



D M SOUTH ANNEXATION NO. 2

Notice

According to Colorado law you have 60 days from the effective date shown hereon to file a complaint based upon any defect on this plat if no complaint is filed within said 60 days then said plat stands despite all defects and or errors

DEPARTMENT OF PUBLIC WORKS AND UTILITIES ENGINEERING AND TECHNICAL SERVICES DIVISIONS CITY OF GRAND JUNCTION, COLORADO