### **CITY OF GRAND JUNCTION, COLORADO**

#### **ORDINANCE NO. 3510**

### AN ORDINANCE ANNEXING TERRITORY TO THE CITY OF GRAND JUNCTION, COLORADO

### GRAND MEADOWS SOUTH ANNEXATION APPROXIMATELY 4.8995 ACRES LOCATED AT 466 30 ROAD

**WHEREAS**, on the 19<sup>th</sup> day of February, 2003, the City Council of the City of Grand Junction considered a petition for the annexation of the following described territory to the City of Grand Junction; and

**WHEREAS**, a hearing on the petition was duly held after proper notice on the 16th day of April, 2003; and

WHEREAS, the City Council determined that said territory was eligible for annexation and that no election was necessary to determine whether such territory should be annexed;

### NOW, THEREFORE, BE IT ORDAINED BY THE CITY COUNCIL OF THE CITY OF GRAND JUNCTION, COLORADO:

That the property situate in Mesa County, Colorado, and described to wit:

### GRAND MEADOWS SOUTH ANNEXATION

A certain parcel of land lying in the Southwest Quarter of the Northwest Quarter (SW 1/4 NW 1/4) of Section 16, Township 1 South, Range 1 East of the Ute Meridian, County of Mesa, State of Colorado, being more particularly described as follows:

COMMENCING at the Northeast corner of the SW 1/4 NW 1/4 of said Section 16, and considering the East line of the SW 1/4 NW 1/4 of said Section 16 to bear S 00°05"30" E with all other bearings contained herein being relative thereto; thence from said Point of Commencement, S 00°05'30" E along the East line of the SW 1/4 NW 1/4 of said Section 16 a distance of 329.80 feet to a point being the Southeast corner of Grand Meadows Subdivision, as same is recorded in Plat Book 19, Pages 61 and 62, Public Records of Mesa County, Colorado, said point being the POINT OF BEGINNING; thence from said Point of Beginning, continue S 00° 05'30" E along the East line of the SW 1/4 NW 1/4 of said Section 16, a distance of 165.15 feet; thence S 89°55'30" W along the South line of the North 165.15 feet of the South-half of the SW 1/4 NW 1/4 of said Section 16, a distance of 1292.42 feet to a point; thence N 00°00'00" E along a line 30.00 feet East of and parallel to, the West line of the SW 1/4 NW 1/4 of said Section 16, a distance of 165.15 feet to a point; thence N 89°55'30" E along the North line of the North 165.15 feet of the South-half of the SW 1/4 NW 1/4 of said Section 16, a distance of 1292.42 feet to a point; thence N 89°55'30" E along the North line of the North 165.15 feet to a point; thence N 89°55'30" E along the North line of the North 165.15 feet of the South-half of the SW 1/4 NW 1/4 of said Section 16, a distance of 165.15 feet to a point; thence N 89°55'30" E along the North line of the North 165.15 feet of the South-half of the SW 1/4 NW 1/4 of said Section 16, a distance of 165.15 feet to a point; thence N 89°55'30" E along the North line of the North 165.15 feet of the South-half of the North-half of the SW 1/4 NW 1/4 of said Section 16, a distance of 165.15 feet to a point; thence N 89°55'30" E along the North line of the North 165.15 feet of the South-half of the North-half of the SW 1/4 NW 1/4 of said Section 16, also being the

South line of said Grand Meadows Subdivision, a distance of 1292.16 feet, more or less, to the Point of Beginning.

CONTAINING 4.8995 Acres (213,421.56 Sq. Ft), more or less, as described.

be and is hereby annexed to the City of Grand Junction, Colorado.

**INTRODUCED** on first reading on the 19<sup>th</sup> day of February 2003.

**ADOPTED** and ordered published this 16th day of April, 2003.

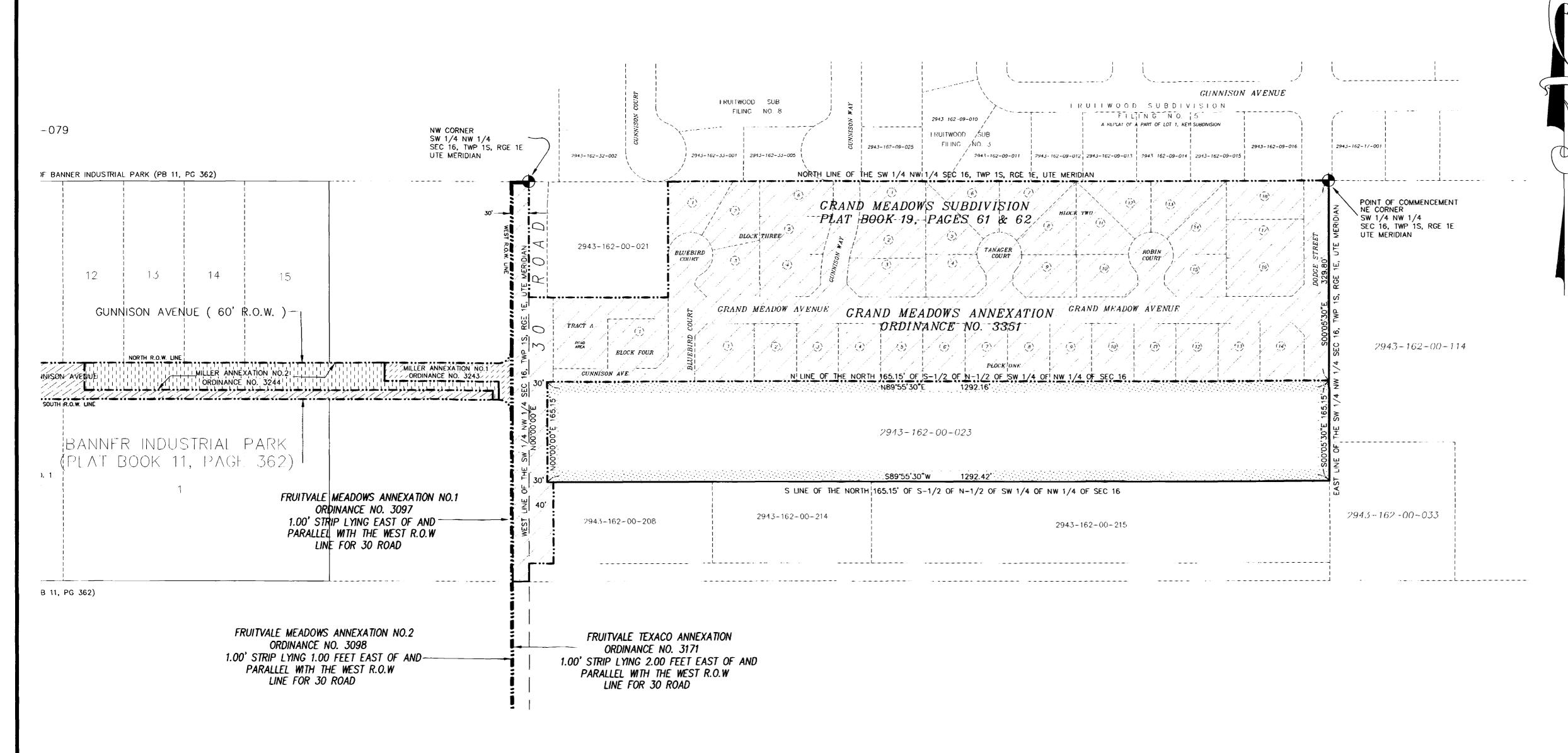
Attest:

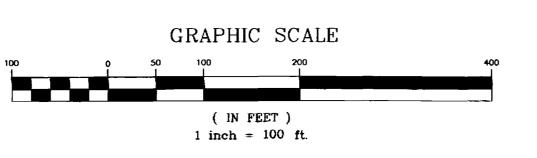
/s/: Cindy Enos-Martinez President of the Council

/s/: Stephanie Tuin City Clerk

SRAND VAR SCOLORIANS	







\_\_\_\_AREA\_OF\_ANNEXATION

ANNEXATION PERIMETER CONTIGUOUS PERIMETER AREA IN SQUARE FEET AREA IN ACRES

**2,914.88** FT 1,467.31 FT. 213,421.56\*\* 4.8995

\*\*INCLUDES 0.0 SQ. FT OF DEDICATED RIGHT OF WAY

LEGEND

ANNEXATION BOUNDARY EXISTING CITY LIMITS

Notice:	DRAWN BY	P.T.K.	DATE 01-30-2003	SCALE
this survey wihin three years after you first discover such defect. In no event may any action based upon any defect in this survey be commenced more than ten years from the date of the certification shown hereon.	DESIGNED BY		DATE	
	CHECKED BY	T.W.	DATE	1" = 100'
	APPROVED BY	, 	DATE	

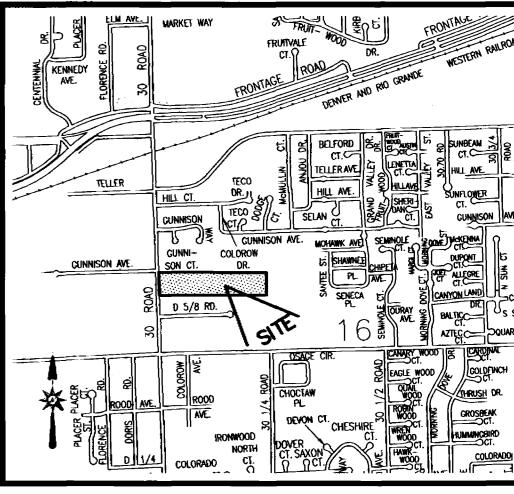
# GRAND MEADOWS SOUTH ANNEXATI () N SITUATE IN SW 1/4 OF THE NW 1/4 SECTION 16, T1S, R1E, U.M. COUNTY OF MESA, STATE OF COLORADO

ORDINANCE NO. 3510

EFFECTIVE DATE May 18th, 2003

THIS IS NOT A BOUNDARY SURVEY

DEPARTMENT OF PUBLIC WORKS AND UTILITIES ENGINEERING AND TECHNICAL SERVICES DIVISIONS CITY OF GRAND JUNCTION, COLORADO



LOCATION MAP: NOT-TO-SCALE

## LEGAL DESCRIPTION

A certain parcel of land lying in the Southwest Quarter of the Northwest Quarter (SW 1/4 NW 1/4) of Section 16, Township 1 South, Range 1 East of the Ute Meridian, County of Mesa, State of Colorado, being more particularly described as follows:

COMMENCING at the Northeast corner of the SW 1/4 NW 1/4 of said Section 16, and considering the East line of the SW 1/4 NW 1/4 of said Section 16 to bear S 00°05"30" E with all other bearings contained herein being relative thereto; thence from said Point of Commencement, S 00°05'30" E along the East line of the SW 1/4 NW 1/4 of said Section 16 a distance of 329.80 feet to a point being the Southeast corner of Grand Meadows Subdivision, as same is recorded in Plat Book 19, Pages 61 and 62, Public Records of Mesa County, Colorado, said point being the POINT OF BEGINNING; thence from said Point of Beginning, continue S 00° 05'30" E along the East line of the SW 1/4 NW 1/4 of said Section 16, a distance of 165.15 feet to a point; thence S 89'55'30" W along the South line of the North 165.15 feet of the South-half of the North-half of the SW 1/4 NW 1/4 of said Section 16, a distance of 1292.42 feet to a point; thence N 00°00'00" E along a line 30.00 feet East of and parallel to, the West line of the SW 1/4 NW 1/4 of said Section 16, a distance of 165.15 feet to a point; thence N 89'55'30" E along the North line of the North 165.15 feet of the South-half of the North-half of the SW 1/4 NW 1/4 of said Section 16, also being the South line of said Grand Meadows Subdivision, a distance of 1292.16 feet, more or less, to the Point of Beginning.

CONTAINING 4.8995 Acres (213,421.56 Sq. Ft), more or less, as described.

THE DESCRIPTION CONTAINED HEREIN HAS BEEN DERIVED FROM SUBDIVISION PLATS AND DEED DESCRIPTIONS AS THEY APPEAR IN THE OFFICE OF THE MESA COUNTY CLERK AND RECORDED. THIS PLAT DOES NOT CONSTITUTE A LEGAL SURVEY, AND IS NOT INTENDED TO BE USED AS A MEANS FOR ESTABLISHING OR ORTHON COPROPERTY BOUNDARY LINES.

PETER T. KRICK. Professional Land Surveyor City of Grand Junction DATE: <u>4-17-2003</u>

GRAND MEADOWS SOUTH ANNEXATION