ORDINANCE NO. 3795

AN ORDINANCE ANNEXING TERRITORY TO THE CITY OF GRAND JUNCTION, COLORADO

BEAGLEY II ANNEXATION

APPROXIMATELY 12.43 ACRES

LOCATED AT 2932 AND 2938 D ½ ROAD INCLUDING A PORTION OF THE D ½ ROAD RIGHT-OF-WAY

WHEREAS, on the 18th day of May, 2005, the City Council of the City of Grand Junction considered a petition for the annexation of the following described territory to the City of Grand Junction; and

WHEREAS, a hearing on the petition was duly held after proper notice on the 6th day of July, 2005; and

WHEREAS, the City Council determined that said territory was eligible for annexation and that no election was necessary to determine whether such territory should be annexed;

NOW, THEREFORE, BE IT ORDAINED BY THE CITY COUNCIL OF THE CITY OF GRAND JUNCTION, COLORADO:

That the property situate in Mesa County, Colorado, and described to wit:

BEAGLEY II ANNEXATION

A parcel of land located in the Southeast Quarter of the Northwest Quarter (SE1/4 NW 1/4) of Section 17, Township 1South, Range 1 East of the Ute Principal Meridian, County of Mesa, State of Colorado being more particularly described as follows:

Commencing at the SW corner of the SE 1/4 NW 1/4 of said Section 17, and assuming the South line of the SE 1/4 NW 1/4 of said Section 17 to bear S89°59'32"E with all bearings contained herein relative thereto; thence S89°59'32"E along the South line of the SE 1/4 NW 1/4 of said Section 17 a distance of 330.36 feet to the Point of Beginning; thence N00°00'28"E a distance of 1012.95 feet to the South line of Southern Pacific Railroad Annexation No. 1, Ordinance No. 3158, City of Grand Junction; thence N73°02'58"E along the South line of said Southern Pacific Railroad Annexation No. 1 a distance of 552.61 feet; thence S00°00'28"W a distance of 1174.13 feet to the South line of

the SE 1/4 NW 1/4 of said Section 17, thence N89°59'32"W along the South line of the SE 1/4 NW 1/4 of said Section 17 a distance of 106.72 feet to the Southeast corner of Holley Annexation No. 1, Ordinance No. 3638, City of Grand Junction; thence N00'00"28"E along the East line of said Holley Annexation No. 1 and Holley Annexation No. 2, Ordinance No. 3639, City of Grand Junction, a distance of 400.00 feet to the Northeast corner of said Holley Annexation No. 2; thence N89°59'32"W along the North line of said Holley Annexation No. 2 a distance of 91.50 feet to the Northwest corner of said Holley Annexation No. 2; thence S00°00'28"W along the West line of said Holley Annexation No. 2; thence S00°00'28"W along the South line of the SE 1/4 NW 1/4 of said Section 17; thence N89°59'32"W along the South line of the SE 1/4 NW 1/4 of said Section 17; thence N89°59'32"W along the South line of the SE 1/4 NW 1/4 of said Section 17; a distance of 330.37 feet to the Point of Beginning.

Said parcel contains 12.43 acres (541,425 sq. ft.) more or less as described.

Be and is hereby annexed to the City of Grand Junction, Colorado.

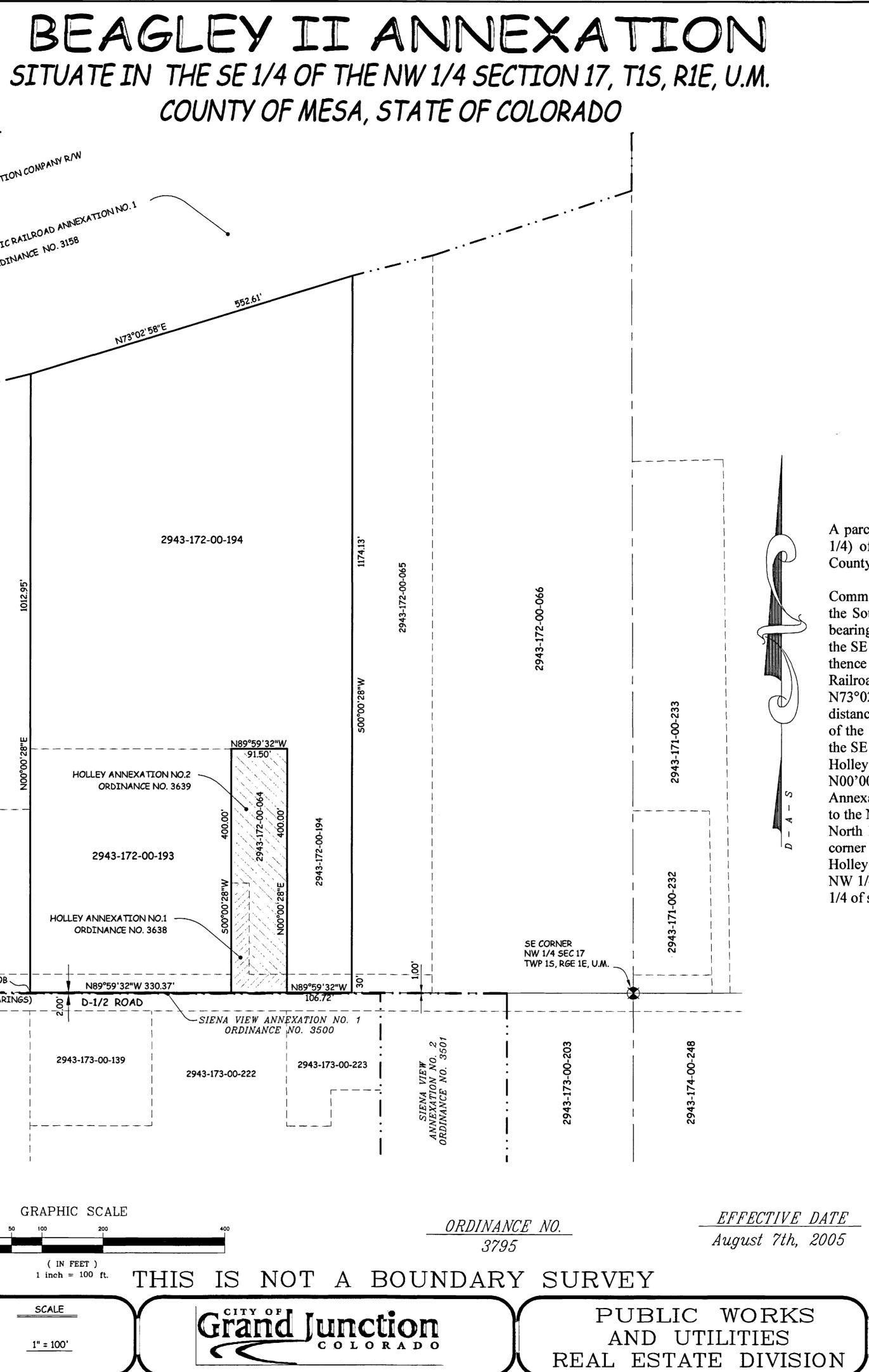
INTRODUCED on first reading on the 18th day of May, 2005 and ordered published.

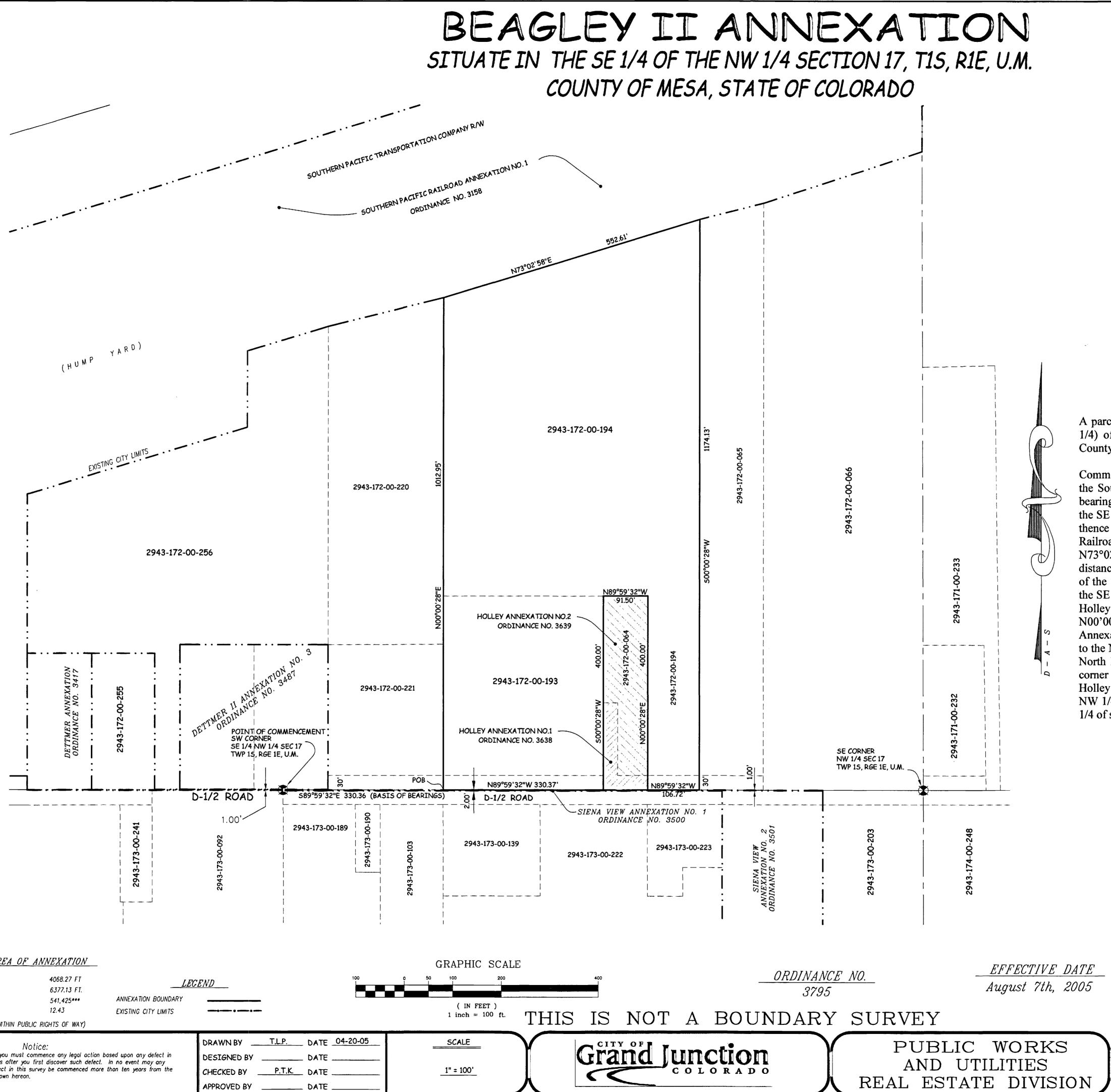
ADOPTED on second reading this 6th day of July, 2005.

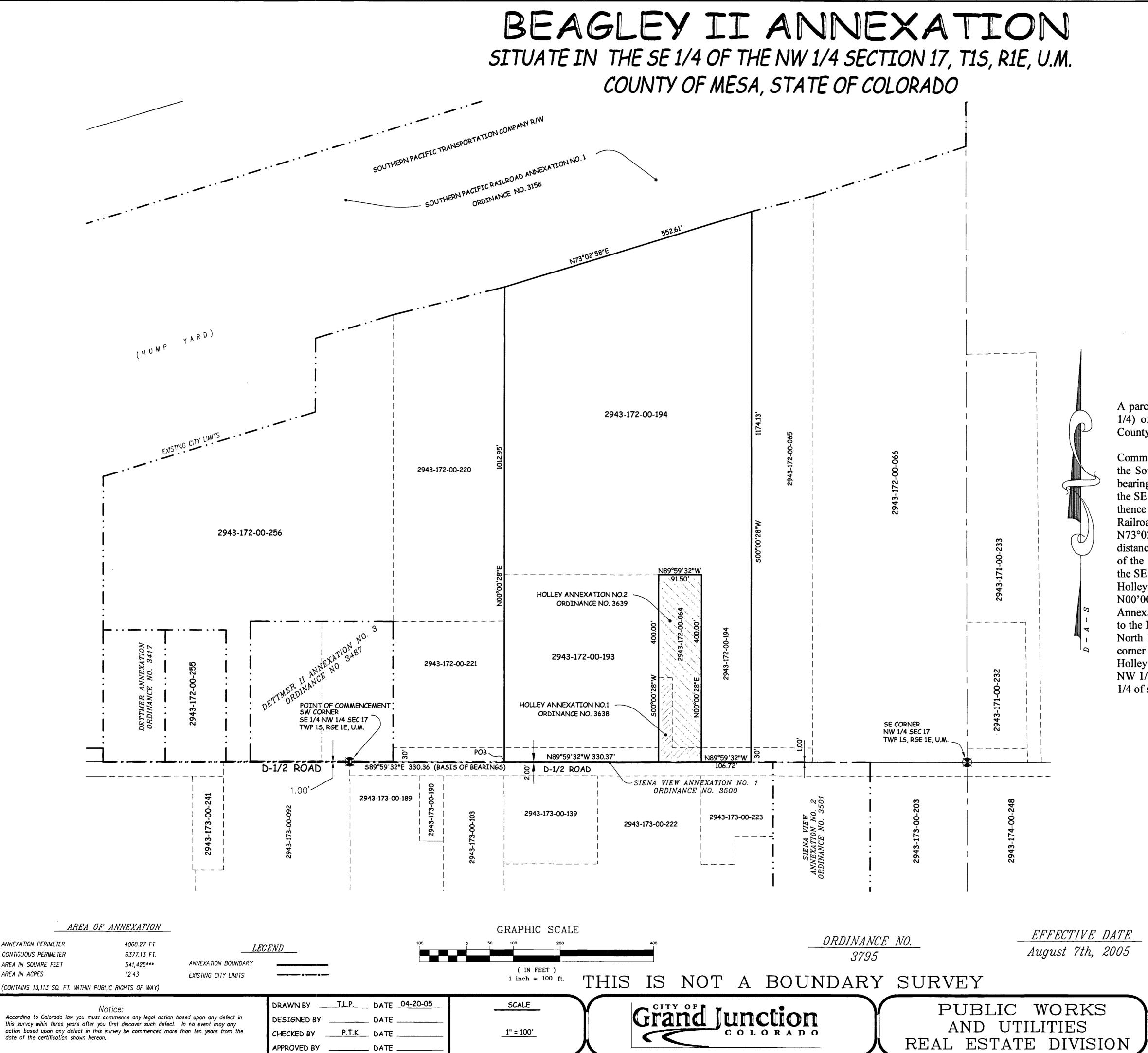
Attest:

/s/: Bruce Hill President of the Council

/s/: Stephanie Tuin City Clerk







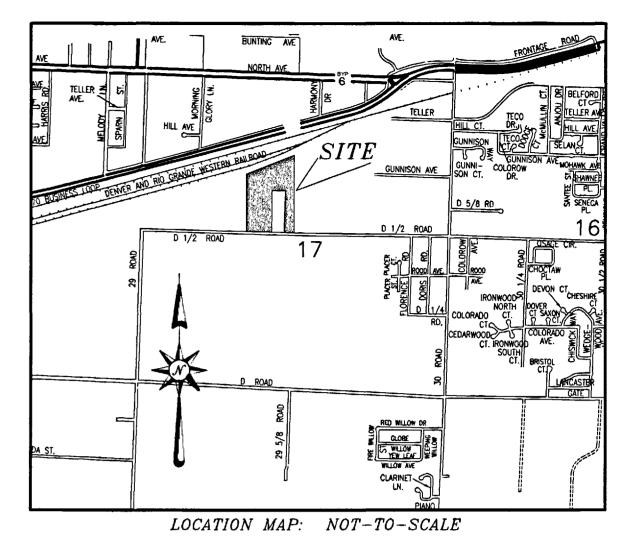
According to Colorado law you must commence any legal action based upon any defect in this survey wihin three years after you first discover such defect. In no event may any action based upon any defect in this survey be commenced more than ten years from the date of the certification shown hereon.

ANNEXATION PERIMETER

CONTIGUOUS PERIMETER

AREA IN SQUARE FEET

AREA IN ACRES



LEGAL DESCRIPTION

A parcel of land located in the Southeast Quarter of the Northwest Quarter (SE1/4 NW 1/4) of Section 17, Township 1South, Range 1 East of the Ute Principal Meridian, County of Mesa, State of Colorado being more particularly described as follows:

Commencing at the SW corner of the SE 1/4 NW 1/4 of said Section 17, and assuming the South line of the SE 1/4 NW 1/4 of said Section 17 to bear S89°59'32"E with all bearings contained herein relative thereto; thence S89°59'32"E along the South line of the SE 1/4 NW 1/4 of said Section 17 a distance of 330.36 feet to the Point of Beginning; thence N00°00'28"E a distance of 1012.95 feet to the South line of Southern Pacific Railroad Annexation No. 1, Ordinance No. 3158, City of Grand Junction; thence N73°02'58"E along the South line of said Southern Pacific Railroad Annexation No. 1 a distance of 552.61 feet; thence S00°00'28"W a distance of 1174.13 feet to the South line of the SE 1/4 NW 1/4 of said Section 17, thence N89°59'32"W along the South line of the SE 1/4 NW 1/4 of said Section 17 a distance of 106.72 feet to the Southeast corner of Holley Annexation No. 1, Ordinance No. 3638, City of Grand Junction; thence N00'00"28"E along the East line of said Holley Annexation No. 1 and Holley Annexation No. 2, Ordinance No. 3639, City of Grand Junction, a distance of 400.00 feet to the Northeast corner of said Holley Annexation No. 2; thence N89°59'32"W along the North line of said Holley Annexation No. 2 a distance of 91.50 feet to the Northwest corner of said Holley Annexation No. 2; thence S00°00'28"W along the West line of said Holley Annexation No. 1 and 2 a distance of 400.00 feet to the South line of the SE 1/4 NW 1/4 of said Section 17; thence N89°59'32"W along the South line of the SE 1/4 NW 1/4 of said Section 17 a distance of 330.37 feet to the Point of Beginning.

The Description(s) contained herein have been derived from subdivision plats and deed descriptions as they appear in the office of the Mesa County Clerk and Recorder. This plat does not constitute a legal survey, and is not intended to be used as a
means for establishing or verifying property boundary lines.
T. I. I. ST. T. A.P. HE
PETER T. KRICK, PLS No. 32824 Professional Land Surveyor for the City of Grand Junction
DATE: July 8th, 2005

BEAGLEY II ANNEXATION 13060000.tif