GRAND JUNCTION CITY COUNCIL WORKSHOP

MONDAY, JULY 1, 2013, 11:30 A.M. ADMINISTRATION CONFERENCE ROOM CITY HALL 250 N. 5TH STREET, 2ND FLOOR

To become the most livable community west of the Rockies by 2025

- 1. Meet with Colorado Municipal League Executive Director Sam Mamet
- City Addressing Discussion: Staff will address questions and concerns regarding addressing anomalies and inconsistencies within the City limits.
 Attach W-1
- 3. Large Vehicle Storage Discussion: The City owns three large vehicles that are required to be parked indoors. It is becoming increasingly more difficult to find storage space for these vehicles. Within the last three months, these vehicles have been moved to three different locations and have yet to find a permanent storage solution.
 Attach W-2
- 4. Other Business
 - Urban Trails Plan

- District E Vacancy Next Steps

Attach W-3



CITY COUNCIL STAFF REPORT WORKSHOP SESSION

Attach W-1

Date: 06/26/2013
Author: Mike Nordine
Title/ Phone Ext: Deputy Chief of

Police/549-5111

Proposed Meeting Date:

07-01-2013

Topic: Discussion of City Addressing

Staff: Mike Nordine, Deputy Chief of Police

Summary:

Staff will address questions and concerns regarding addressing anomalies and inconsistencies within the City limits.

Background, Analysis and Options:

Council presented two questions to staff reference addressing challenges in Grand Junction.

- 1) What is the extent of the problem within the City? In other words is this primarily a county problem, or do we have issues too? What are they?
- 2) Are there any technical solutions that we can identify? For example, there was some discussion of grid "layover" that might be helpful. Have there been any technological solutions implemented in other jurisdictions to solve this problem?

The multi-jurisdictional addressing committee, working under the authority of the Communication Center Authority Board, has identified four main issues with addressing in the City; overlapping ranges; fractional addresses; mixed addressing standards across jurisdictional lines; and multiple names for a single street.

Board or Committee Recommendation:

Not at this time.

Financial Impact/Budget:

None at this time

Legal issues:

None at this time

NA .
Previously presented or discussed:
Some of this information was presented to Council during the Municipalities Dinner held at Colorado Mesa University on May 20th
Attachments:
None

Other issues:



CITY COUNCIL STAFF REPORT WORKSHOP SESSION

Attach W-2

Date: 6/28/13
Author: Jay Valentine
Title/ Phone Ext: 1517
Proposed Meeting Date:
7/1/13

Topic: Large Emergency Vehicle Storage

Staff (Name & Title): Jay Valentine, Internal Services Manager

Summary:

The City owns three large vehicles that are required to be parked indoors. It is becoming increasingly more difficult to find storage space for these vehicles. Within the last three months, these vehicles have been moved to three different locations and have yet to find a permanent storage solution.

Background, Analysis and Options:

In 2009, as plans were in the works to construct a new public safety facility that was to include vehicle storage to house the City's 3 large vehicles that were being stored at off-site leased facilities. These vehicles include the SWAT vehicle, Bomb Squad vehicle and the mobile Emergency Communication Center vehicle. To bridge the gap until the new building was constructed, these vehicles were moved to the Fleet services building and were parked in un-utilized maintenance bays. Since that time Fleet operations has had to make use of these maintenance bays so an extensive search began to find adequate space to lease. In February of this year, Council gave direction to lease a large hangar at Grand Junction Regional Airport to house the vehicles.

After all of the apparatus and associated gear was moved in to the airport hangar in April, the City was notified that we were to move out of the hangar since "the Airport Authority Board did not give approval for a lease to be entered into" and that any use of a hangar at the airport had to be for "aeronautical use".

After increased pressure from the airport to move out, a team of city employees started looking for alternative spaces to lease. In early June, after looking at several buildings that were not viable, they settle on and entered into a lease of four vehicle bays at a multi-use building. After moving into that building, various issues with the building were discovered and it is no longer a viable option. Because of this, another search for adequate space to lease has begun.

Board or Committee Recommendation:

Staff would like to have a dialogue with Council to discuss a more permanent solution for the large vehicle storage needs.

Financial Impact/Budget:
The lease payments for adequate vehicle storage are expected to range from $\$3,000$ - $\$4,000$ per month.
Legal issues:
N/A
Other issues:
N/A
Previously presented or discussed:

This topic was discussed at a City Council Workshop on February 4, 2013.

Attachments:

N/A

Attach W-3

The following pages contain the slide presentation on the Urban Trails Plan. This is provided so that if time allows, the City Council can have a brief discussion on the topic.

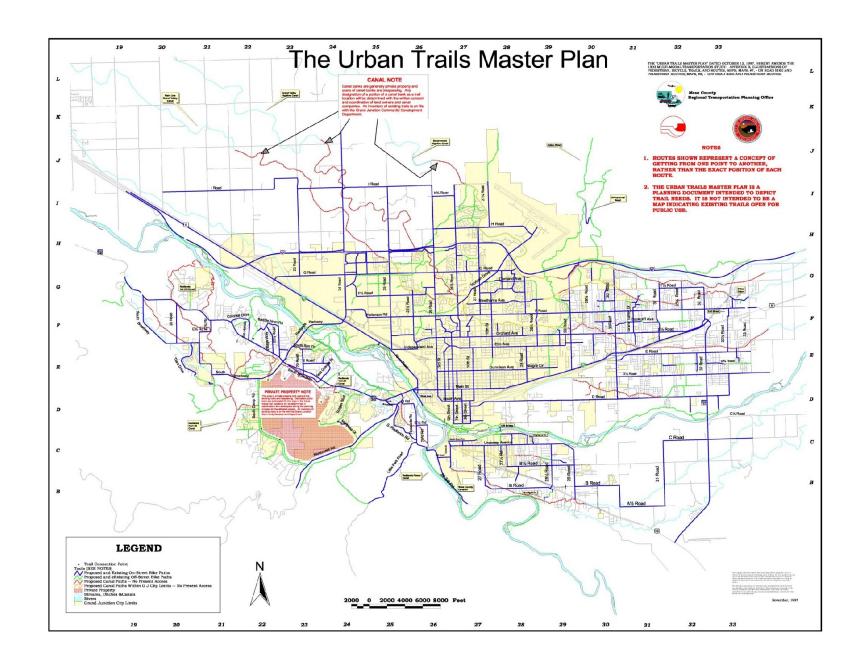


Purpose and Need

The Grand Valley Trails Master Plan (GVTMP) is needed as a strategic tool to guide the future course of non-motorized facility development in the Grand Valley.

History

- •1992 Multi-Modal Plan
- •1995 Urban Trails Master Plan (UTMP)
- •1997 UTMP update Adopted by Mesa County and City of Grand Junction





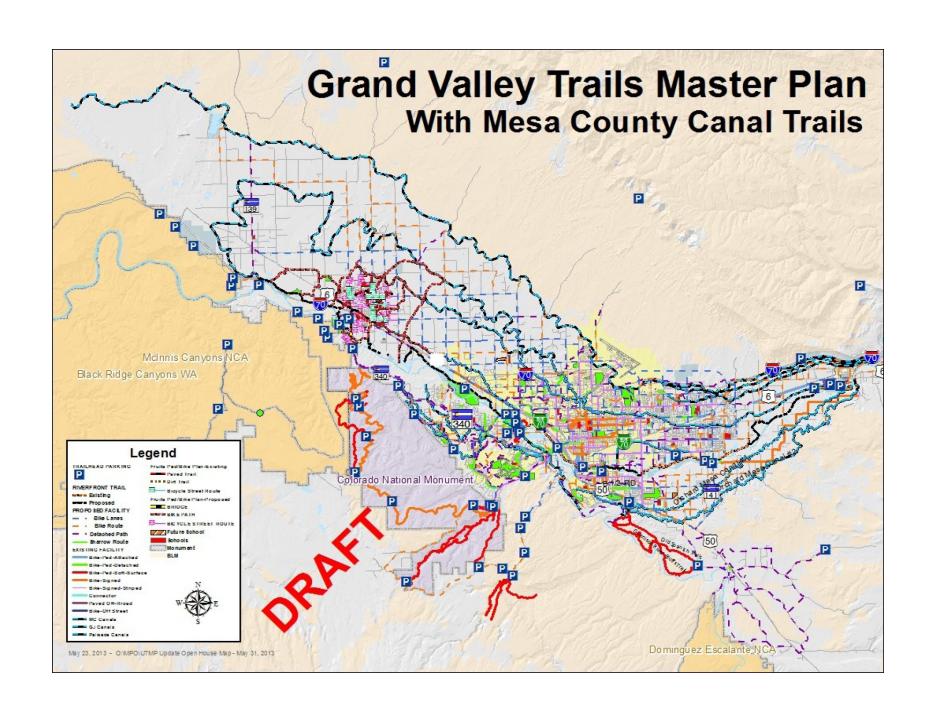
History

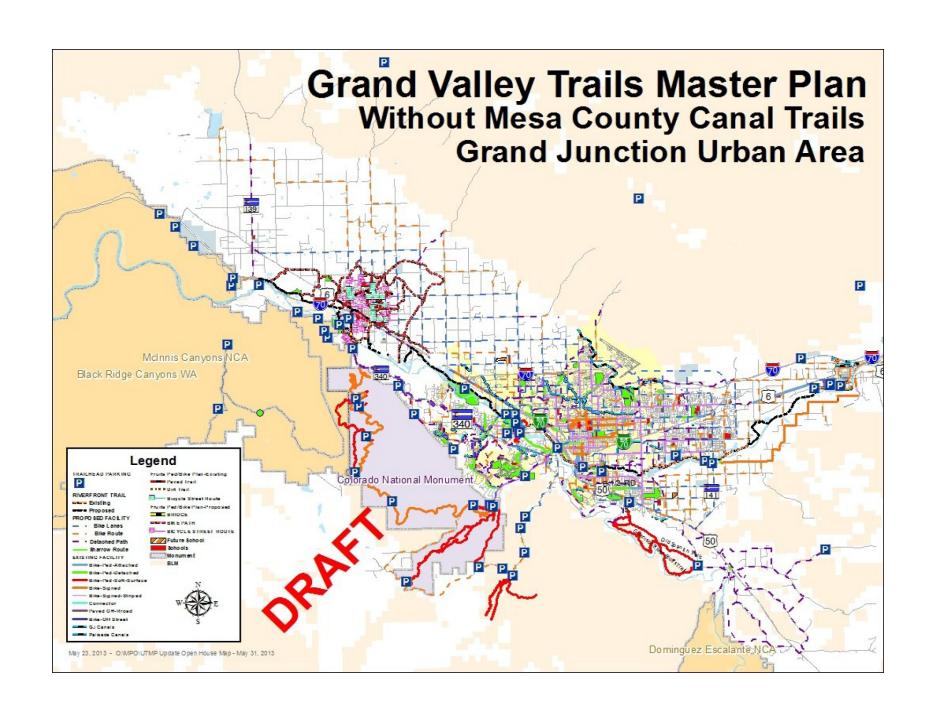
•2001 - UTMP Update — Adopted by City of Grand Junction

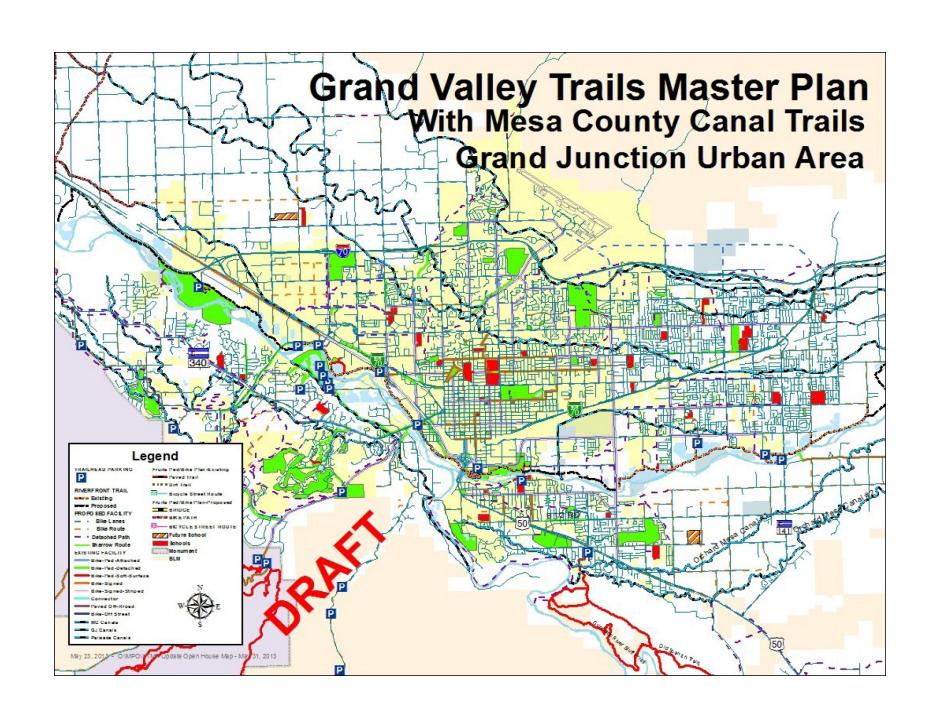


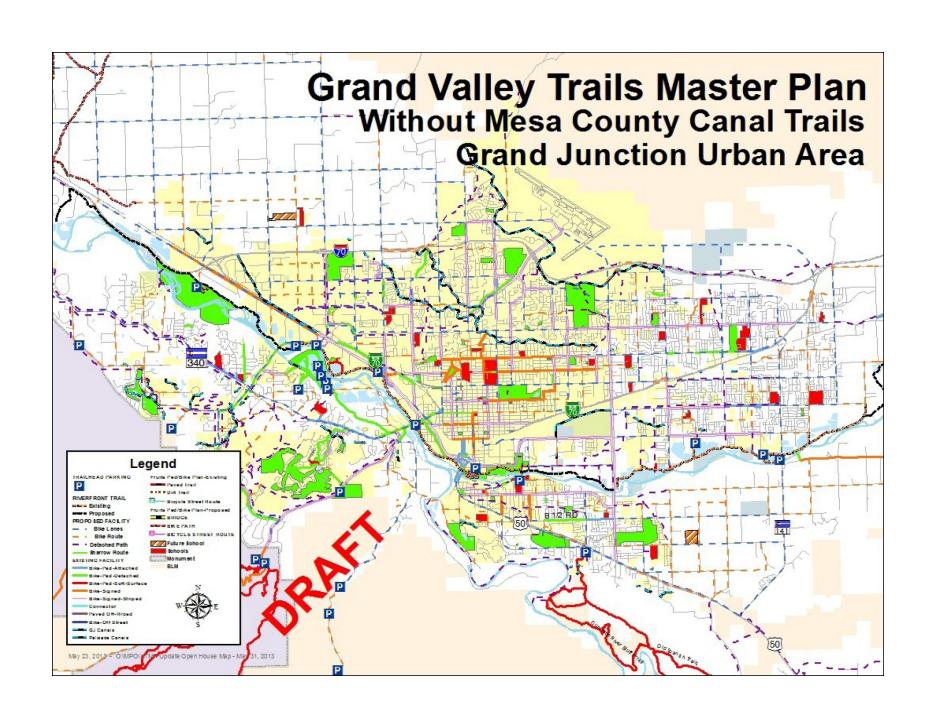
History

•2013 - UTMP updated & renamed *Grand* Valley Trails Master Plan









Relationship to Development

The GVTMP, in conjunction with local governments' land use and zoning codes, will serve to guide and manage the development, protection, management, operations and use of the trail system over the next 10 years as the community meets new challenges and opportunities.

Next Steps

- Complete workshops w/Planning
 Commissions and Elected Officials
- Revise Plan as needed based on comments received
- Adoption by Planning Commissions,
 Boards and Councils as required
- Develop a "User's Map" based on existing facilities section of plan

