CITY OF GRAND JUNCTION UPPER KANNAH CREEK WATERLINE REPLACEMENT

GRAND JUNCTION, CO CONSTRUCTION DOCUMENTS

CONTACTS

CITY OF GRAND JUNCTION 333 WEST AVENUE, BUILDING C

JOHN EKLUND, P.E. (970) 224-1558

GRAND JUNCTION, CO 81501

JOHNE@GJCITY.ORG

ENVIRONMENTAL ENGINEER: JVA, INC

817 COLORADO AVENUE, SUITE 301 (303) 565-4925

GLENWOOD SPRINGS, CO 81601

COOPER BEST, P.E.

CBEST@JVAJVA.COM

SURVEYOR:

WILLIAM H. SMITH & ASSOCIATES

1048 INDEPENDENT AVE, SUITE A207 (307) 875-3638 GRAND JUNCTION, CO 81505 RWHITSON@WHSMITHPC.COM ONSULTING ENGINEERS

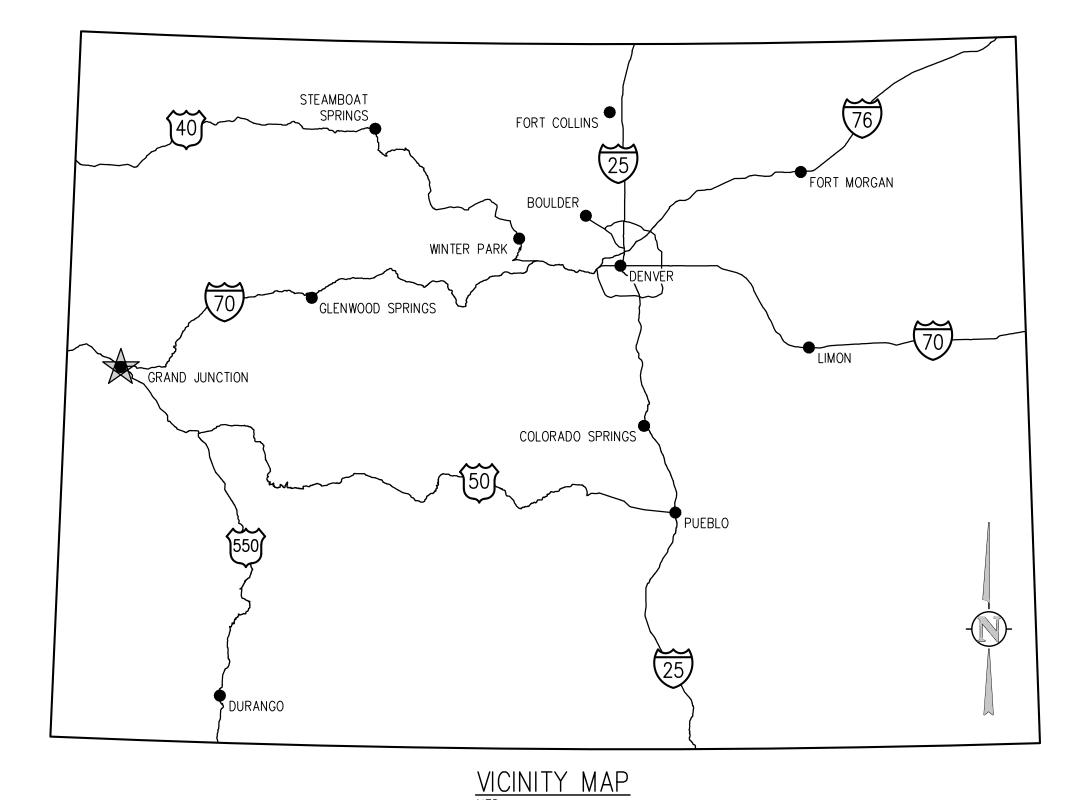
JVA, Inc. 817 Colorado Ave., Suite 301 Glenwood Springs, CO Zip 81601 970.404.3100 www.jvajva.com

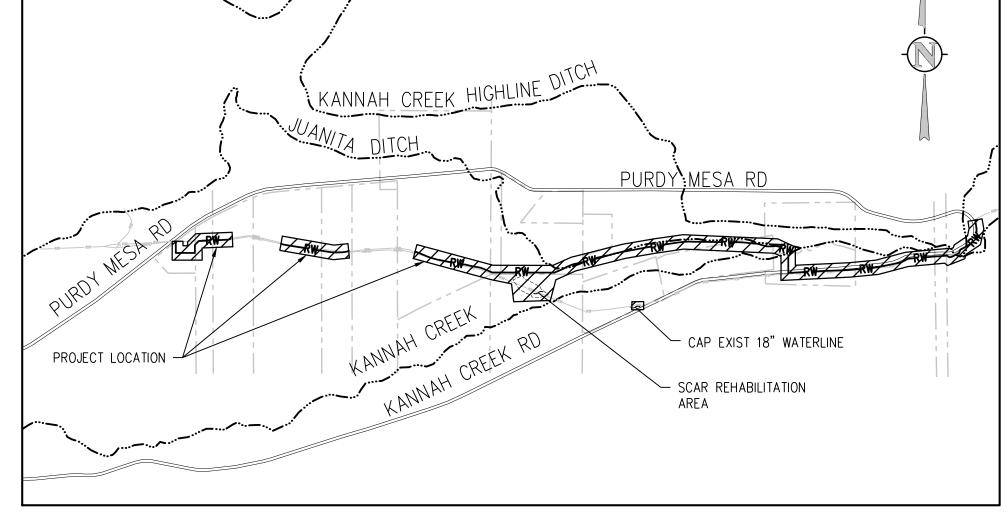
Boulder ● Fort Collins ● Winter Park Glenwood Springs ● Denver

MARCH 2023

JVA, Inc.

PREPARED UNDER THE SUPERVISION OF





DRAWING INDEX

COVER

LEGENDS, NOTES & ABBREVIATIONS

UPPER KANNAH CREEK WATERLINE PLAN & PROFILE

UPPER KANNAH CREEK HORIZONTAL CONTROL PLAN

SCAR REHABILITATION AND EROSION CONTROL

UPPER KANNAH CREEK EXIST 18-INCH ABANDONMENT

SHEET NO. TITLE

G0.1

C3.1

C3.6

C3.7

C3.13

C3.14

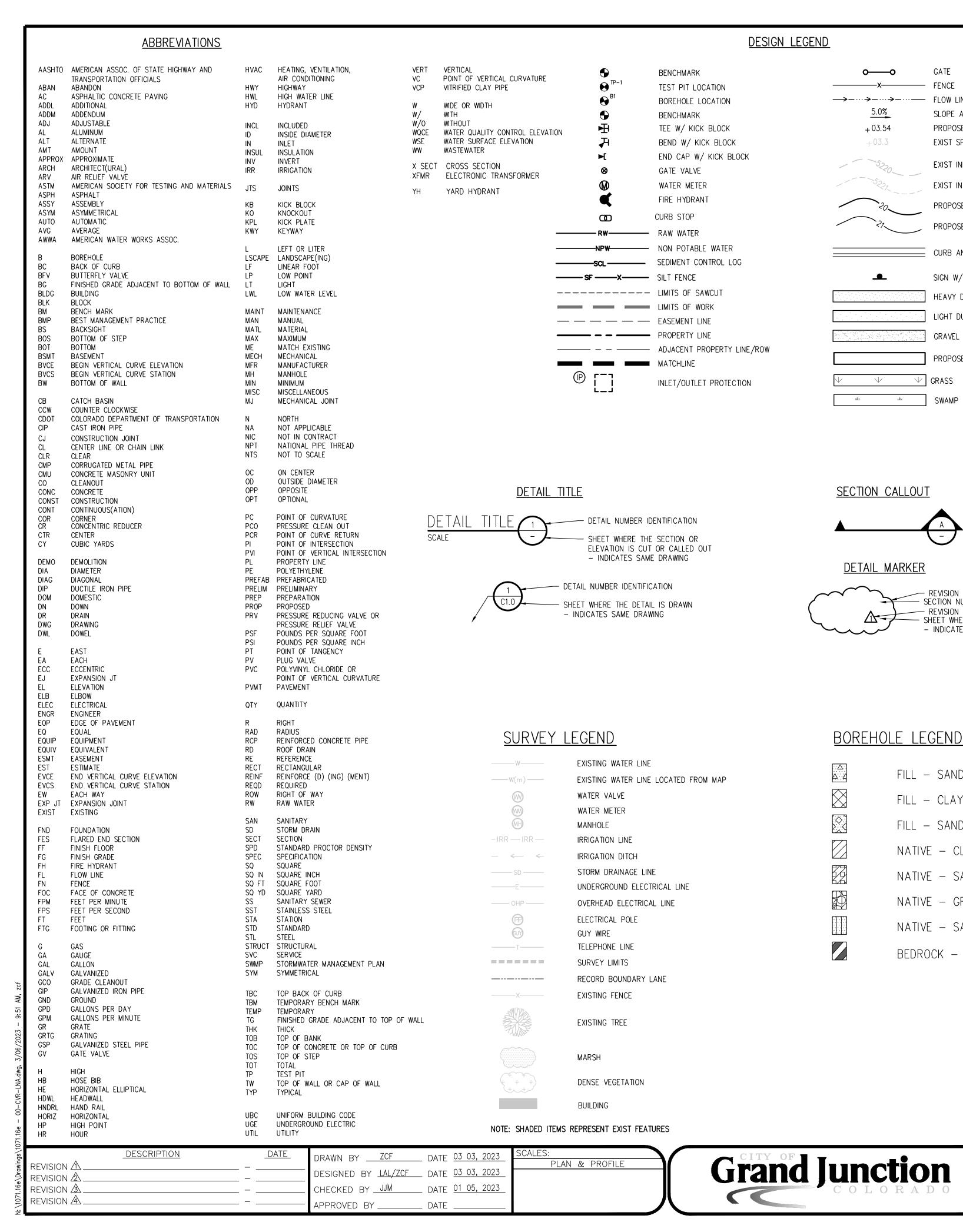
C3.16

C4.0

C5.0

C6.0

PROJECT LOCATION MAP



GENERAL NOTES

GATE

SLOPE ARROW

EXIST SPOT ELEVATION

EXIST INDEX CONTOUR

CURB AND GUTTER

SIGN W/ POST

GRAVEL

EXIST INTERMEDIATE CONTOUR

PROPOSED INTERMEDIATE CONTOUR

LIGHT DUTY ASPHALT PAVING

PROPOSED BUILDING

REVISION CLOUD

— REVISION NUMBER

FILL - SAND, GRAVELLY

NATIVE - SAND, CLAYEY

NATIVE - GRAVEL, SILTY

NATIVE - SAND, SILTY

FILL - SAND, CLAYEY TO SILTY

BEDROCK - CLAYSTONE (MANCOS SHALE)

FILL - CLAY, SANDY

NATIVE - CLAY

SECTION NUMBER IDENTIFICATION

SHEET WHERE THE SECTION IS

- INDICATES SAME DRAWING

HEAVY DUTY ASPHALT PAVING Know what's below.

PROPOSED INDEX CONTOUR

 \circ

DETAIL MARKER

——X———— FENCE

- 1. ALL MATERIALS AND WORKMANSHIP SHALL BE IN CONFORMANCE WITH THE LATEST STANDARDS AND SPECIFICATIONS OF THE CITY OF GRAND JUNCTION, COLORADO DEPARTMENT OF TRANSPORTATION, MESA COUNTY FIRE PROTECTION REQUIREMENTS, AND APPLICABLE STATE AND LOCAL STANDARDS AND SPECIFICATIONS. THE CONTRACTOR SHALL HAVE IN POSSESSION AT THE JOB SITE AT ALL TIMES ONE (1) SIGNED COPY OF APPROVED PLANS, STANDARDS AND SPECIFICATIONS. CONTRACTOR SHALL CONSTRUCT AND MAINTAIN EMERGENCY ACCESS ROUTES TO THE SITE AND STRUCTURE AT ALL TIMES PER THE APPLICABLE CITY OF GRAND JUNCTION FIRE PROTECTION DISTRICT REQUIREMENTS. THE CONTRACTOR SHALL OBTAIN WRITTEN APPROVAL FOR ANY VARIANCE TO THE ABOVE DOCUMENTS. NOTIFY ENGINEER OF ANY CONFLICTING STANDARDS OR SPECIFICATIONS. →-···→-··· FLOW LINE OF DITCH OR WASH IN THE EVENT OF ANY CONFLICTING STANDARD OR SPECIFICATION, THE MORE STRINGENT OR HIGHER QUALITY STANDARD, DETAIL OR SPECIFICATION SHALL APPLY. 2. THE CONTRACTOR SHALL OBTAIN, AT HIS OWN EXPENSE, ALL APPLICABLE CODES, LICENSES, STANDARD SPECIFICATIONS, PERMITS, BONDS, ETC., WHICH ARE NECESSARY TO PROPOSED SPOT ELEVATION PERFORM THE PROPOSED WORK, INCLUDING, BUT NOT LIMITED TO A LOCAL AND STATE GROUNDWATER DISCHARGE AND COLORADO DEPARTMENT OF HEALTH AND ENVIRONMENT (CDPHE) STORMWATER DISCHARGE PERMIT ASSOCIATED WITH CONSTRUCTION ACTIVITY.

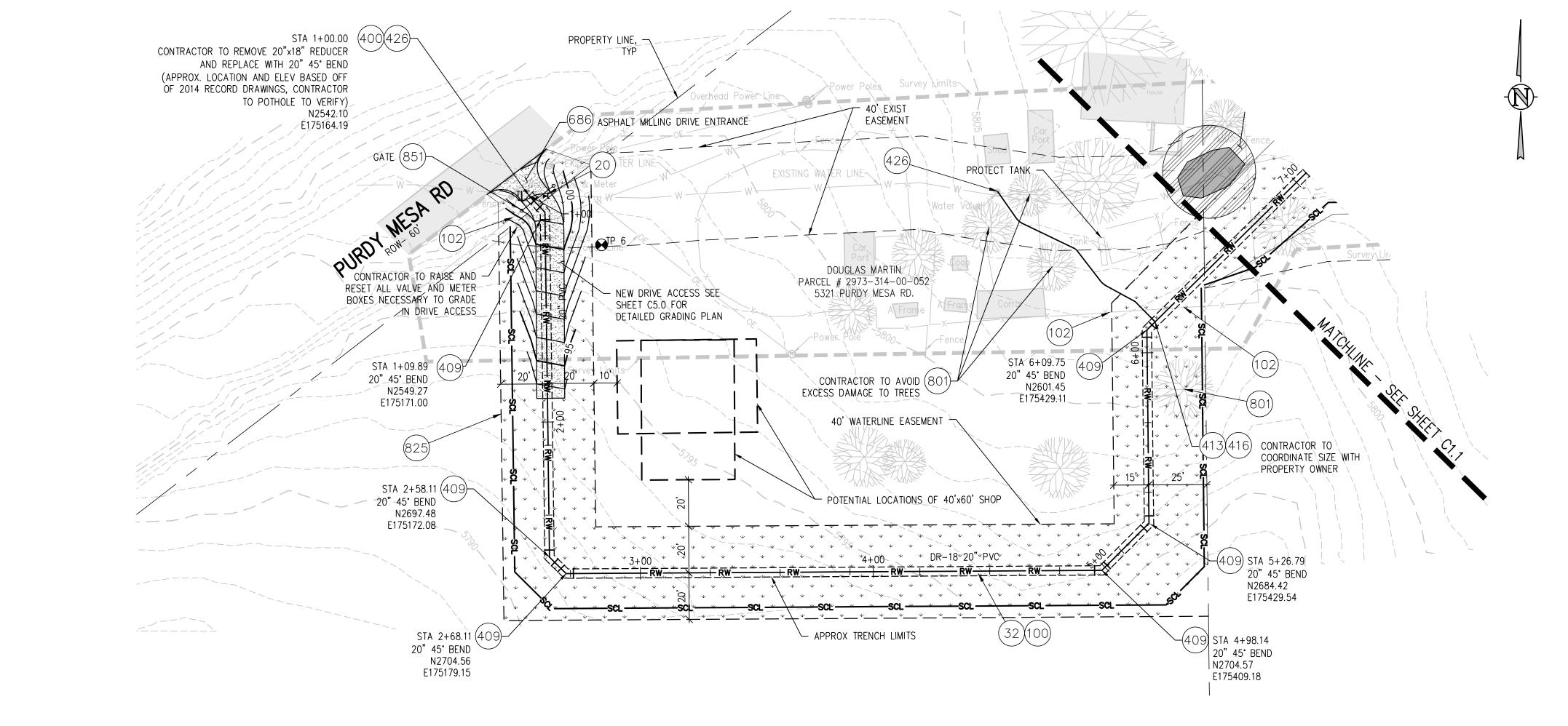
 - 3. THE CONTRACTOR SHALL BE RESPONSIBLE FOR NOTIFYING THE CITY OF GRAND JUNCTION AT LEAST 48 HOURS PRIOR TO START OF ANY CONSTRUCTION, PRIOR TO BACKFILLING, AND AS REQUIRED BY JURISDICTIONAL AUTHORITY AND/OR PROJECT SPECIFICATIONS. THE CONTRACTOR SHALL CONTINUE WITH NOTIFICATIONS THROUGHOUT THE PROJECT AS REQUIRED BY THE STANDARDS AND SPECIFICATIONS.
 - 4. THE LOCATIONS OF EXISTING UTILITIES ARE SHOWN IN THE APPROXIMATE LOCATION BASED ON INFORMATION BY OTHERS. NOT ALL UTILITIES MAY BE SHOWN. THE CONTRACTOR SHALL DETERMINE THE EXACT SIZE, LOCATION AND TYPE OF ALL EXISTING UTILITIES WHETHER SHOWN OR NOT BEFORE COMMENCING WORK. THE ENGINEER AND/OR OWNER ASSUMES NO RESPONSIBILITY FOR THE ACCURACY OR COMPLETENESS SHOWN ON PLANS. THE CONTRACTOR SHALL BE FULLY AND SOLELY RESPONSIBLE FOR ANY AND ALL DAMAGES AND COSTS WHICH MIGHT OCCUR BY THE CONTRACTOR'S FAILURE TO EXACTLY LOCATE AND PRESERVE ANY AND ALL UTILITIES. THE CONTRACTOR SHALL NOTIFY ALL PUBLIC AND PRIVATE UTILITY COMPANIES AND DETERMINE THE LOCATION OF ALL EXISTING UTILITIES PRIOR TO PROCEEDING WITH GRADING AND CONSTRUCTION. ALL WORK PERFORMED IN THE AREA OF UTILITIES SHALL BE PERFORMED AND INSPECTED ACCORDING TO THE REQUIREMENTS OF THE UTILITY OWNER. LIKEWISE, THE CONTRACTOR SHALL BE RESPONSIBLE FOR LOCATING AND MAPPING ANY EXISTING UTILITY (INCLUDING DEPTH) WHICH MAY CONFLICT WITH THE PROPOSED CONSTRUCTION, AND FOR RELOCATING ENCOUNTERED UTILITIES AS DIRECTED BY THE ENGINEER. CONTRACTOR SHALL CONTACT AND RECEIVE APPROVAL FROM CITY OF GRAND JUNCTION BEFORE RELOCATING ANY ENCOUNTERED UTILITIES. CONTRACTOR RESPONSIBLE FOR SERVICE CONNECTIONS, AND RELOCATING AND RECONNECTING AFFECTED UTILITIES AS COORDINATED WITH UTILITY OWNER AND/OR ENGINEER, INCLUDING NON-MUNICIPAL UTILITIES (TELEPHONE, GAS, CABLE, ETC., WHICH SHALL BE COORDINATED WITH THE UTILITY OWNER). THE CONTRACTOR SHALL IMMEDIATELY CONTACT ENGINEER UPON DISCOVERY OF A UTILITY DISCREPANCY OR CONFLICT. AT LEAST 48 HOURS PRIOR TO Call before you dig. CONSTRUCTION, THE CONTRACTOR SHALL NOTIFY THE UTILITY NOTIFICATION CENTER OF COLORADO (1-800-922-1987, WWW.UNCC.ORG). SEE SURVEY UTILITY LOCATION INFORMATION BELOW.
 - 5. THE CONTRACTOR SHALL BE SOLELY AND COMPLETELY RESPONSIBLE FOR CONDITIONS AT AND ADJACENT TO THE JOB SITE, INCLUDING SAFETY OF ALL PERSONS AND PROPERTY DURING THE PERFORMANCE OF THE WORK. THE CONTRACTOR SHALL PREPARE A TRAFFIC CONTROL PLAN FOR OWNER AND/OR CITY APPROVAL AND PROVIDE ALL LIGHTS, SIGNS, BARRICADES, FENCING, FLAGMEN OR OTHER DEVICES NECESSARY TO PROVIDE FOR PUBLIC SAFETY. THIS REQUIREMENT SHALL APPLY CONTINUOUSLY AND NOT BE LIMITED TO NORMAL WORKING HOURS. THE CONTRACTOR AGREES TO COMPLY WITH THE PROVISIONS OF THE TRAFFIC CONTROL PLAN AND THE LATEST EDITION OF THE "MANUAL ON UNIFORM TRAFFIC CONTROL DEVICES," PART VI, FOR CONSTRUCTION SIGNAGE AND TRAFFIC CONTROL. ALL TEMPORARY AND PERMANENT TRAFFIC SIGNS SHALL COMPLY TO THE MANUAL ON UNIFORM TRAFFIC CONTROL DEVICES (MUTCD) WITH REGARD TO SIGN SHAPE, COLOR, SIZE, LETTERING, ETC. UNLESS OTHERWISE SPECIFIED. IF APPLICABLE, PART NUMBERS ON SIGNAGE DETAILS REFER TO MUTCD SIGN NUMBERS.
 - 6. THE CONTRACTOR SHALL BE RESPONSIBLE FOR REMOVING ANY GROUNDWATER ENCOUNTERED DURING THE CONSTRUCTION OF ANY PORTION OF THIS PROJECT. GROUNDWATER SHALL BE PUMPED, PIPED, REMOVED AND DISPOSED OF IN A MANNER WHICH DOES NOT CAUSE FLOODING OF EXISTING STREETS NOR EROSION ON ABUTTING PROPERTIES IN ORDER TO CONSTRUCT THE IMPROVEMENTS SHOWN ON THESE PLANS. GROUNDWATER TO BE PUMPED SHALL BE TESTED, PERMITTED, AND PUMPED PER THE STATE OF COLORADO AND LOCAL GROUNDWATER DISCHARGING PERMIT REQUIREMENTS.
 - 7. RIM AND GRATE ELEVATIONS SHOWN ON PLANS ARE APPROXIMATE ONLY AND ARE NOT TO BE TAKEN AS FINAL ELEVATIONS. THE CONTRACTOR SHALL ADJUST RIMS AND OTHER IMPROVEMENTS TO MATCH FINAL PAVEMENT AND FINISHED GRADE ELEVATIONS
 - 8. THE EXISTING AND PROPOSED ELEVATIONS OF FLATWORK, SIDEWALKS, CURBS, THRESHOLDS, PAVING, ETC. AS SHOWN HEREON ARE BASED ON EXTRAPOLATION OF FIELD SURVEY DATA, EXISTING CONDITIONS, AND DATA PROVIDED BY OTHERS. AT KANNAH CREEK CROSSING AND BRIDGE CROSSING, CONTRACTOR SHALL HAVE FORMWORK INSPECTED AND APPROVED BY OWNER, OWNER'S REPRESENTATIVE, OR ENGINEER PRIOR TO PLACING CONCRETE. MINOR ADJUSTMENTS, AS APPROVED, TO PROPOSED GRADES, INVERTS, ETC. MAY BE REQUIRED TO PREVENT PONDING OR SLOPE NOT IN CONFORMANCE WITH MUNICIPAL STANDARDS. ALL FLATWORK MUST PREVENT PONDING AND PROVIDE POSITIVE DRAINAGE AWAY FROM EXISTING AND PROPOSED BUILDINGS, WALLS, ROOF DRAIN OUTFALLS, ACROSS DRIVES AND WALKS, ETC., TOWARDS THE PROPOSED INTENDED DRAINAGE FEATURES AND CONVEYANCES.
 - 9. FINAL LIMITS OF REQUIRED ASPHALT SAWCUTTING AND PATCHING MAY VARY FROM LIMITS SHOWN ON PLANS. CONTRACTOR TO PROVIDE SAWCUT AND PATCH WORK TO ACHIEVE POSITIVE DRAINAGE AND A SMOOTH TRANSITION TO EXISTING ASPHALT WITHIN SLOPES ACCEPTABLE TO THE ENGINEER AND WITHIN MUNICIPAL STANDARDS. CONTRACTOR SHALL PROVIDE ADDITIONAL SAWCUTTING AND PATCHING AT UTILITY WORK, CONNECTION POINTS TO EXISTING PAVEMENT AND FEATURES, ETC. THAT MAY NOT BE DELINEATED ON PLANS.
 - 10. ANY EXISTING VALVE BOXES, ETC. TO BE PROTECTED AND TO REMAIN IN SERVICE. IF FEATURES EXIST, EXTEND OR LOWER TO FINAL SURFACE WITH LIKE KIND CAP WITH STANDARD CAST ACCESS LID WITH SAME MARKINGS. IN LANDSCAPED AREAS PROVIDE A CONCRETE COLLAR (18"x18"x6" THICK) AT ALL EXISTING AND PROPOSED MONITORING WELLS, CLEANOUTS, VALVE BOXES, ETC.
 - 11. PIPE LENGTHS AND HORIZONTAL CONTROL POINTS SHOWN ARE FROM CENTER OF STRUCTURES, END OF FLARED END SECTIONS, ETC. SEE STRUCTURE DETAILS FOR EXACT HORIZONTAL CONTROL LOCATION. CONTRACTOR IS RESPONSIBLE FOR ADJUSTING ACTUAL PIPE LENGTHS TO ACCOUNT FOR STRUCTURES AND LENGTH OF FLARED END SECTIONS.
 - 12. ALL SURPLUS MATERIALS, TOOLS, AND TEMPORARY STRUCTURES, FURNISHED BY THE CONTRACTOR, SHALL BE REMOVED FROM THE PROJECT SITE BY THE CONTRACTOR. ALL DEBRIS AND RUBBISH CAUSED BY THE OPERATIONS OF THE CONTRACTOR SHALL BE REMOVED, AND THE AREA OCCUPIED DURING CONSTRUCTION ACTIVITIES SHALL BE RESTORED TO ITS ORIGINAL CONDITION, WITHIN 48 HOURS OF PROJECT COMPLETION, UNLESS OTHERWISE DIRECTED BY THE MUNICIPALITY OR OWNER'S REPRESENTATIVE
 - 13. THE CONTRACTOR IS REQUIRED TO PROVIDE AND MAINTAIN EROSION AND SEDIMENT CONTROL MEASURES IN ACCORDANCE WITH THE LOCAL JURISDICTION, THE STATE OF COLORADO, MILE HIGH FLOOD DISTRICT "URBAN STORM DRAINAGE CRITERIA MANUAL VOLUME 3", THE M-STANDARD PLANS OF THE COLORADO DEPARTMENT OF TRANSPORTATION, AND THE APPROVED EROSION CONTROL PLAN. JURISDICTIONAL AUTHORITY MAY REQUIRE THE CONTRACTOR TO PROVIDE ADDITIONAL EROSION CONTROL MEASURES AT THE CONTRACTOR'S EXPENSE DUE TO UNFORESEEN EROSION PROBLEMS OR IF THE PLANS DO NOT FUNCTION AS INTENDED. THE CONTRACTOR IS RESPONSIBLE FOR PROHIBITING SILT AND DEBRIS LADEN RUNOFF FROM LEAVING THE SITE, AND FOR KEEPING ALL PUBLIC AREAS FREE OF MUD AND DEBRIS. THE CONTRACTOR IS RESPONSIBLE FOR RE-ESTABLISHING FINAL GRADES AND FOR REMOVING ACCUMULATED SEDIMENTATION FROM ALL AREAS INCLUDING SWALES AND DETENTION/WATER QUALITY AREAS. CONTRACTOR SHALL REMOVE TEMPORARY EROSION CONTROL MEASURES AND REPAIR AREAS AS REQUIRED AFTER VEGETATION IS ESTABLISHED AND ACCEPTED BY OWNER AND MUNICIPALITY.
 - 14. PROTECT ALL TREES AND VEGETATION. PLACE CONSTRUCTION FENCING AT DRIP LINE OF TREES AND PLANTS NEAR THE WORK ZONE. DEEP WATER TREES WEEKLY. HAND EXCAVATION REQUIRED AT ROOT ZONES WHERE PROPOSED PAVING OR UTILITY WORK IS WITHIN DRIPLINE OF TREES.

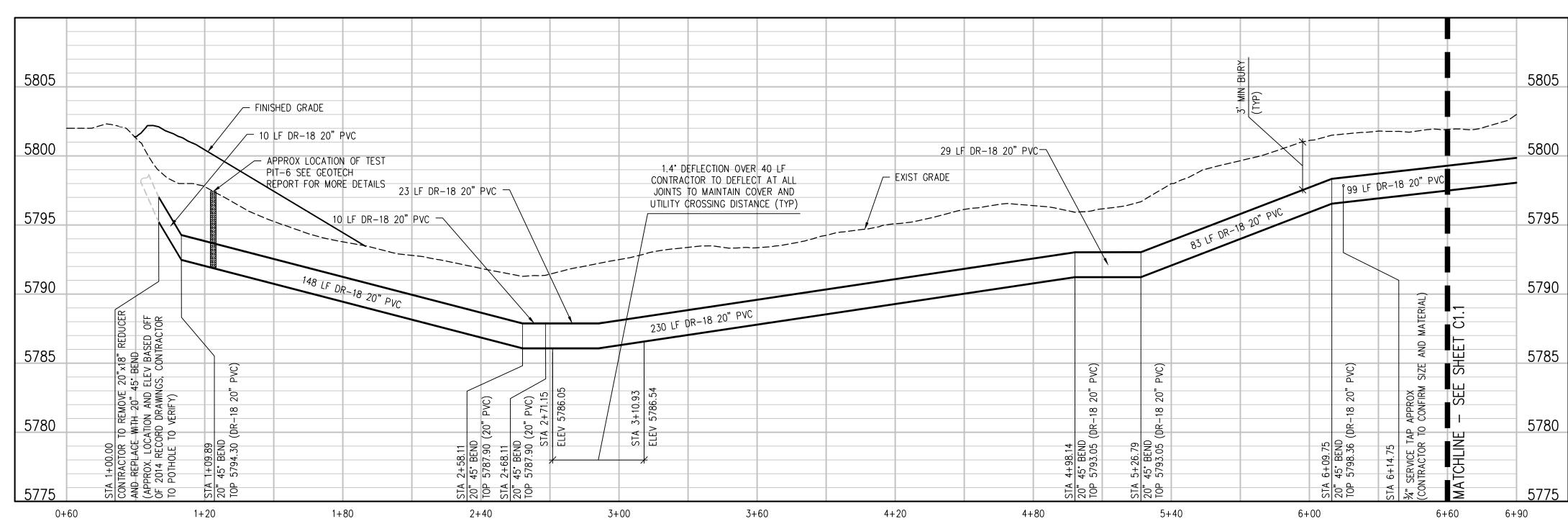
15. SURVEY INFORMATION:

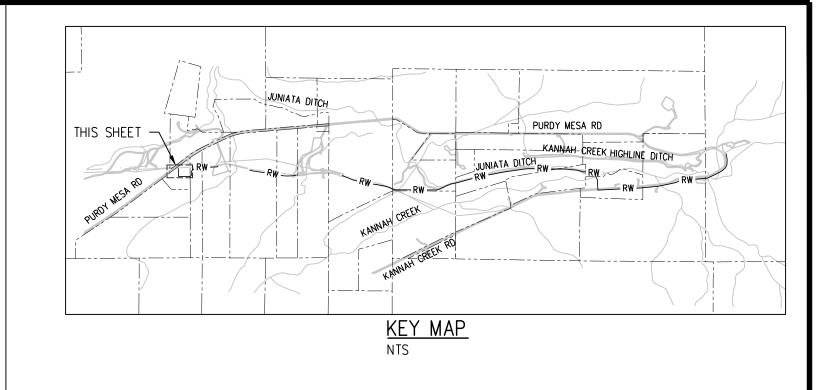
- 15.1. BENCHMARK INFORMATION: TOPOGRAPHIC INFORMATION WAS PROVIDED BY WILLIAM H. SMITH & ASSOCIATES. SEE PARTIAL BOUNDARY SURVEY PLAT DATED 6/29/2022. THE DATUM IS MCLCS PER SURVEY. COORDINATE AND VERIFY ALL VERTICAL AND HORIZONTAL DATA SHOWN IN SURVEY AND REPORT ANY IRREGULARITIES OR DISCREPANCIES TO ENGINEER PRIOR TO CONSTRUCTION.
- 15.2. BASIS OF BEARINGS: BEARINGS ARE BASED ON GRID NORTH OF THE MESA COUNTY LOCAL COORDINATE SYSTEM IN THE GVA ZONE, LOCALLY DETERMINED BY GNSS OBSERVATIONS ON THE MCLCS T1798 RECOVERED AND KNOWN AS THE WEST SIXTEENTH CORNER BETWEEN SECTION 31, TOWNSHIP 12 SOUTH, RANGE 97 WEST AND SECTION 6, TOWNSHIP 13 SOUTH, RANGE 97 WEST AND THE MCGVA P321 POINT NEXT TO OLD KANNAH CREEK ROAD IN SECTION 31, TOWNSHIP 2 SOUTH, RANGE 2 EAST WITH A BEARING OF SOUTH 82°37'34" EAST AND A MEASURED DISTANCE OF 35,750.850 FEET..
- 15.3. HORIZONTAL CONTROL INFORMATION: HORIZONTAL CONTROL COORDINATES ARE BASED UPON AND REFERENCED FROM THE FOLLOWING POINTS
- MESA COUNTY CP-P321 N -9038.77 E 136295.66 ELEV 4872.37 MESA COUNTY CP-P322 N -14196.92 E 141153.87 ELEV 4902.64
 - MESA COUNTY CP-T1798 N -4450.32 E 171750.83 ELEV 5783.42'
- 15.4 SURVEY UTILITY LOCATION INFORMATION PER THE SURVEYOR: SUBSURFACE UTILITIES ARE SHOWN IN APPROXIMATE HORIZONTAL AND VERTICAL LOCATIONS CONSISTENT WITH ASCE 38-02 QUALITY LEVEL "B" (INFORMATION OBTAINED BY THE APPLICATION OF APPROPRIATE SURFACE GEOPHYSICAL METHODS TO DETERMINE THE EXISTENCE AND HORIZONTAL POSITION OF VIRTUALLY ALL UTILITIES WITHIN THE PROJECT LIMITS. THE INFORMATION OBTAINED IN THIS MANNER IS SURVEYED TO PROJECT CONTROL.) AND QUALITY LEVEL "C" (INFORMATION OBTAINED BY SURVEYING AND PLOTTING VISIBLE ABOVE-GROUND UTILITY FEATURES AND BY USING PROFESSIONAL JUDGMENT IN CORRELATING THIS INFORMATION TO QUALITY LEVEL D; INFORMATION DERIVED FROM EXISTING RECORDS OR ORAL RECOLLECTIONS), AND BASED ON FIELD MEASUREMENTS PROVIDED BY THE OWNER AND THE CONTRACTOR. SUBSURFACE UTILITIES ARE NOT DEPICTED TO THE EXTENT SET FORTH IN ASCE 38-02 QUALITY LEVELS "A" (INFORMATION OBTAINED THROUGH THE NONDESTRUCTIVE EXPOSURE OF UNDERGROUND UTILITIES, AND ALSO PROVIDES THE TYPE, SIZE, CONDITION, MATERIAL AND OTHER CHARACTERISTICS OF UNDERGROUND FEATURES.). TO THE EXTENT DEEMED NECESSARY FOR THE PROTECTION OF PERSONS AND PROPERTY, POTHOLING OR OTHER PRECISE MAPPING MAY BE COMPLETED TO CONFIRM THE EXACT LOCATION OF ANY SUBSURFACE UTILITIES. NOTIFY OWNER AND ENGINEER WITH ALL UTILITY INFORMATION PRIOR TO CONSTRUCTION.VISIT HTTPS: //WWW.FHWA.DOT.GOV/PROGRAMADMIN/SUEINDEX.CFM FOR MORE INFORMATION.
- 16. THE CONTRACTOR AT THE CONTRACTORS EXPENSE SHALL FURNISH THE OWNER AND ENGINEER OF RECORD A COMPLETE SET OF CONSTRUCTION RECORD DRAWINGS ("AS-BUILTS") FOR THE CONSTRUCTED IMPROVEMENTS. THE AS-BUILT SET SHALL SHOW SUFFICIENT DIMENSION TIES TO PERMANENT SURFACE FEATURES OR NORTHING/EASTING POINTS FOR ALL BURIED FACILITIES TO ALLOW FOR FUTURE LOCATING. THE AS-BUILT SET SHALL SHOW AS-BUILT CONTOURS AND ELEVATIONS OF ASPHALT AND CONCRETE FLATWORK, FLOWLINES, GRADE BREAKS, STAIRS, CROSS-SLOPES, HIGH AND LOW POINTS, AND ADDITIONAL ELEVATIONS TO DEMONSTRATE IMPROVEMENTS WERE CONSTRUCTED PER PLANS. THE AS-BUILT SET SHALL SHOW ELEVATIONS OF ALL DETENTION/WATER QUALITY FACILITIES, INCLUDING BUT NOT LIMITED TO BERMS, SPILLWAYS, BASIN BOTTOM, PIPE INVERTS, AND CONTROL STRUCTURE FEATURES (AS SURVEYED AND STAMPED BY A CERTIFIED P.L.S.). THE AS-BUILT SET SHALL ALSO INCLUDE ELEVATIONS OF MANHOLES, PIPES, INLETS, GRATES, AND SIZES OF ALL UTILITIES. THE AS-BUILT SET SHALL SHOW ANY AND ALL VARIATIONS FROM THE APPROVED PLAN. ENGINEER WILL PRODUCE FINAL RECORD DRAWINGS.

817 Colorado Avenue, Suite 301 Glenwood Springs, CO 81601 970.404.3100 www.jvajva.com Boulder • Fort Collins • Winter Park CONSULTING ENGINEERS lenwood Springs • Denver

UPPER KANNAH CREEK WATERLINE LEGENDS, NOTES & ABBREVIATIONS







- 4) 202 REMOVAL OF TREE
- 20) 202 ABANDON PIPE. ABANDON BY PLUGGING REMAINING ENDS
- 201 CLEARING AND GRUBBING (NATIVE VEGETATION CONSISTS OF SAGEBRUSH CEDARS, OAK BUSHES, TREES)
- 210 RESET LANDSCAPE GROUND COVER. CONTRACTOR SHALL REMOVE GROUND COVER AND ANY UNDERLYING WEED BARRIER AS NEEDED AND STOCKPILE MATERIALS. CONTRACTOR SHALL RESET THESE MATERIALS AND PROVIDE ADDITIONAL MATERIALS AS NEEDED TO RESTORE LANDSCAPING.
- (102) 210 RESET FENCE.
- (400) 102.7/108.2 WATER MAIN PIPE (C-900 DR-25 PVC) (SIZE AS SHOWN). INCLUDES TYPE A BEDDING AND HAUNCHING MATERIAL AND BACKFILL OF TRENCH WITH NATIVE MATERIALS MEETING 103.16 EARTH BACKFILL MATERIAL.
- (407) 102.8/108.3 TEE (SIZE AS SHOWN).
- (409) 102.8/108.3 ELBOW (SIZE AND ANGLE AS SHOWN)
- (413) 102.7C/108.4 WATER SERVICE LINE (TYPE K COPPER)
- (416) 102.8J/108.4 CORPORATION STOP (SIZE AS SHOWN ON PLAN)
- (426) CONNECT TO EXISTING WATER PIPE/VALVE/FITTING. THE CONTRACT UNIT PRICE FOR WATER PIPE SHALL INCLUDE THE COST OF CONNECTION TO EXISTING PIPELINE
- (426) CONNECT TO EXISTING WATER PIPE/VALVE/FITTING. THE CONTRACT UNIT PRICE FOR WATER PIPE SHALL INCLUDE THE COST OF CONNECTION TO EXISTING PIPELINE
- 428) 102.8/108.3 BLOW OFF ASSEMBLY (SEE SPECIAL PROVISIONS DETAIL FOR SIZE, MATERIALS, AND CONSTRUCTION)
- (686) 401.08 HOT BITUMINOUS PAVEMENT MILLINGS (4" THICK)
- (801) PROTECT TREE.
- (825) CONTRACTOR IS RESPONSIBLE FOR REPAIR COSTS ASSOCIATED WITH ANY/ALL DAMAGE TO PRIVATE PROPERTY BEHIND ROW LINE OR EASEMENT LIMITS.
- (851) INSTALL 12-FT 6-BAR TUBE STYLE GATE. CONNECT TO FENCE. HEIGHT TO MATCH EXISTING FENCE HEIGHT.

NOTI

- 1) CONTRACTOR TO COORDINATE WITH PROPERTY OWNER AND CITY PRIOR TO CONSTRUCTION FOR LOCATION OF ANY EXISTING ABOVE OR BELOW GROUND PRIVATELY OWNED FEATURES WITHIN THE EASEMENT THAT REQUIRES PROTECTION. FEATURES SHALL BE IDENTIFIED IN THE FIELD AND MARKED ON THE PLANS.
- 2) CONTRACTOR TO COORDINATE WITH PROPERTY OWNER AND CITY PRIOR TO CONSTRUCTION FOR RELOCATION OF EXISTING ABOVE GROUND FEATURES THAT ARE IN CONFLICT WITH THE NEW CONSTRUCTION WITHIN THE EASEMENT AREA
- 3) TURN BELLS TO POINT UPHILL ON SLOPES GREATER THAN 15%

 DESCRIPTION
 DATE
 DRAWN BY ZCF
 DATE 03 03, 2023
 Second of the control of the con

PLAN & PROFILE


PLAN & PROFILE

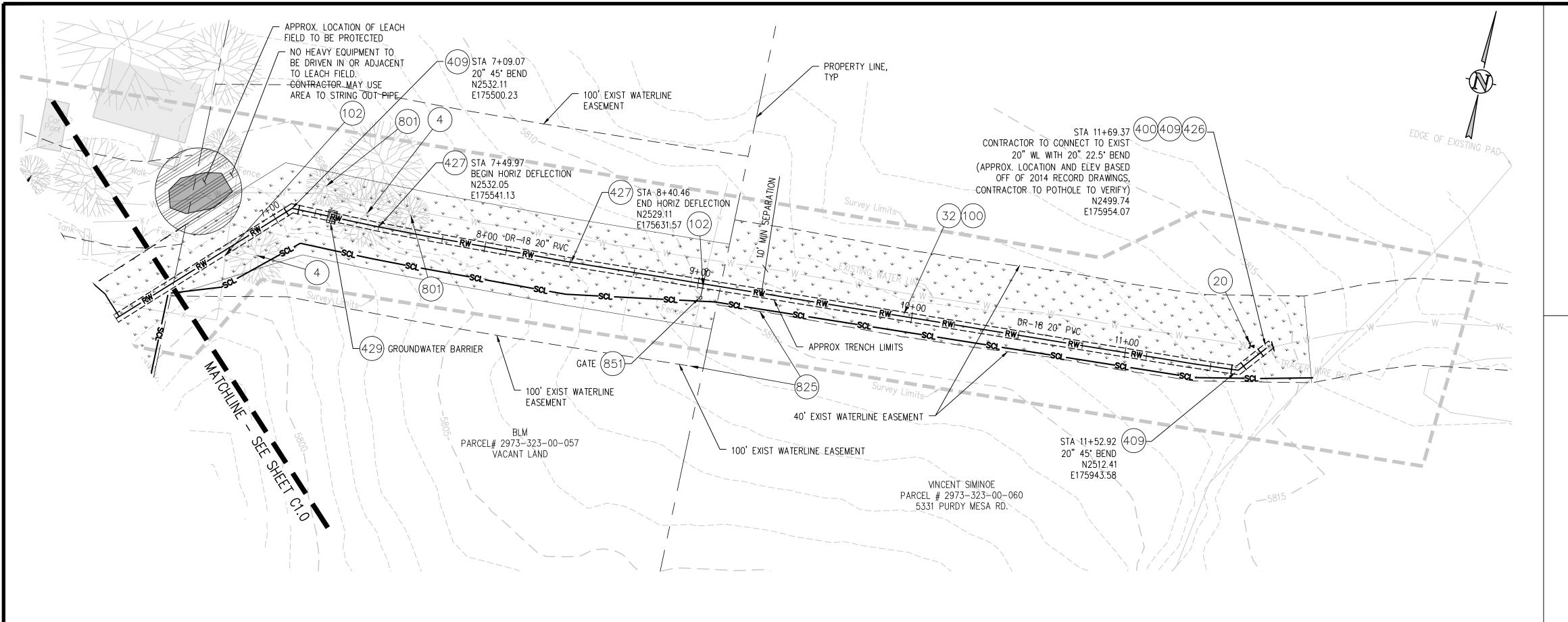
O 15 30 60

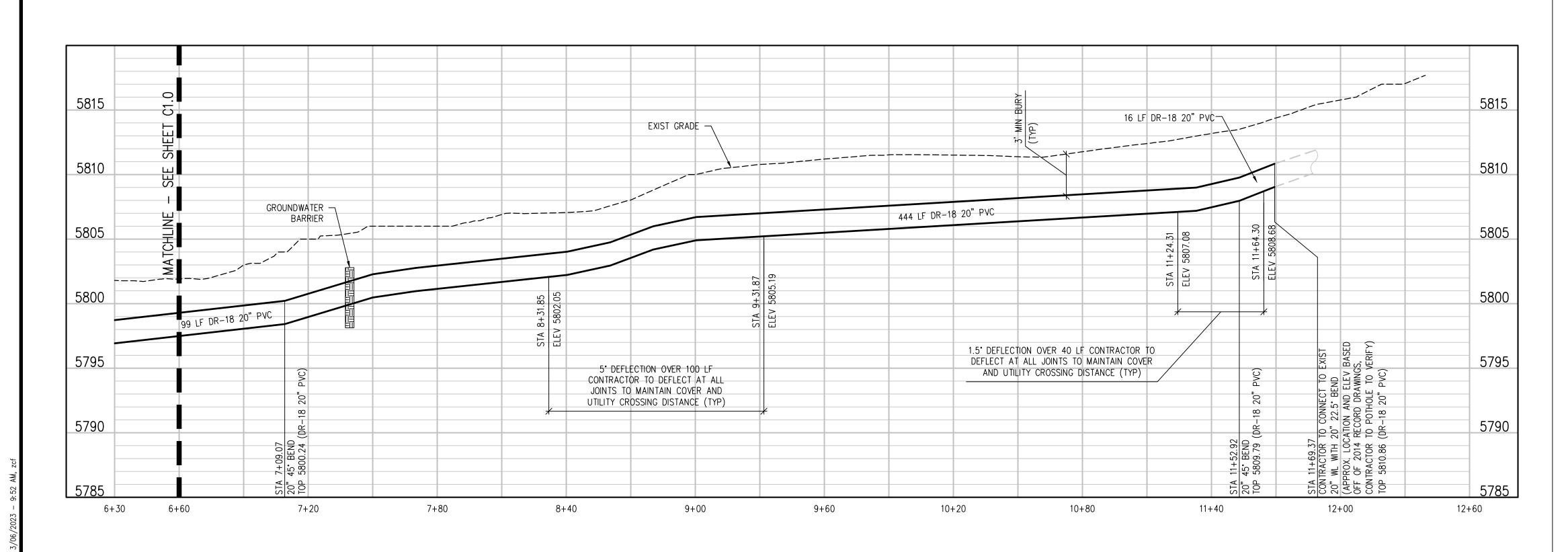
VERTICAL

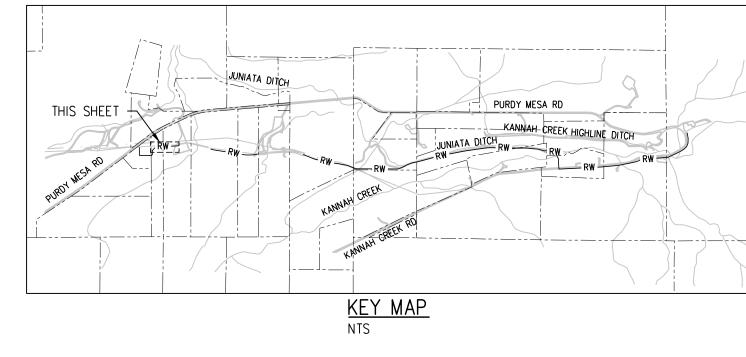
O 5 10

Grand Junction









- 4) 202 REMOVAL OF TREE
- 20) 202 ABANDON PIPE. ABANDON BY PLUGGING REMAINING ENDS WITH CONCRETE.
- 201 CLEARING AND GRUBBING (NATIVE VEGETATION CONSISTS OF SAGEBRUSH, CEDARS, OAK BUSHES, TREES)
- 210 RESET LANDSCAPE GROUND COVER. CONTRACTOR SHALL REMOVE GROUND COVER AND ANY UNDERLYING WEED BARRIER AS NEEDED AND STOCKPILE MATERIALS. CONTRACTOR SHALL RESET THESE MATERIALS AND PROVIDE ADDITIONAL MATERIALS AS NEEDED TO RESTORE LANDSCAPING.
- (102) 210 RESET FENCE.
- (400) 102.7/108.2 WATER MAIN PIPE (C-900 DR-25 PVC) (SIZE AS SHOWN). INCLUDES TYPE A BEDDING AND HAUNCHING MATERIAL AND BACKFILL OF TRENCH WITH NATIVE MATERIALS MEETING 103.16 EARTH BACKFILL MATERIAL.
- (409) 102.8/108.3 ELBOW (SIZE AND ANGLE AS SHOWN)
- (426) CONNECT TO EXISTING WATER PIPE/VALVE/FITTING. THE CONTRACT UNIT PRICE FOR WATER PIPE SHALL INCLUDE THE COST OF CONNECTION TO EXISTING PIPELINE
- (427) DEFLECT PIPE AS SHOWN.
- (429) 103 GROUNDWATER BARRIER (INCIDENTAL TO WATER LINE INSTALLATION PAY ITEM)
- (801) PROTECT TREE.
- CONTRACTOR IS RESPONSIBLE FOR REPAIR COSTS ASSOCIATED WITH ANY/ALL DAMAGE TO PRIVATE PROPERTY BEHIND ROW LINE OR EASEMENT LIMITS.

<u>NOTES</u>

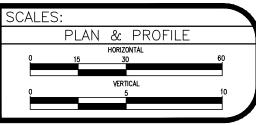
- 1) CONTRACTOR TO COORDINATE WITH PROPERTY OWNER AND CITY PRIOR TO CONSTRUCTION FOR LOCATION OF ANY EXISTING ABOVE OR BELOW GROUND PRIVATELY OWNED FEATURES WITHIN THE EASEMENT THAT REQUIRES PROTECTION. FEATURES SHALL BE IDENTIFIED IN THE FIELD AND MARKED ON THE PLANS.
- 2) CONTRACTOR TO COORDINATE WITH PROPERTY OWNER AND CITY PRIOR TO CONSTRUCTION FOR RELOCATION OF EXISTING ABOVE GROUND FEATURES THAT ARE IN CONFLICT WITH THE NEW CONSTRUCTION WITHIN THE EASEMENT AREA
- 3) TURN BELLS TO POINT UPHILL ON SLOPES GREATER THAN 15%

DESCRIPTION


REVISION A DATE
REVISION A DESIGNED BY LAL/ZCF DATE 03 03, 2023

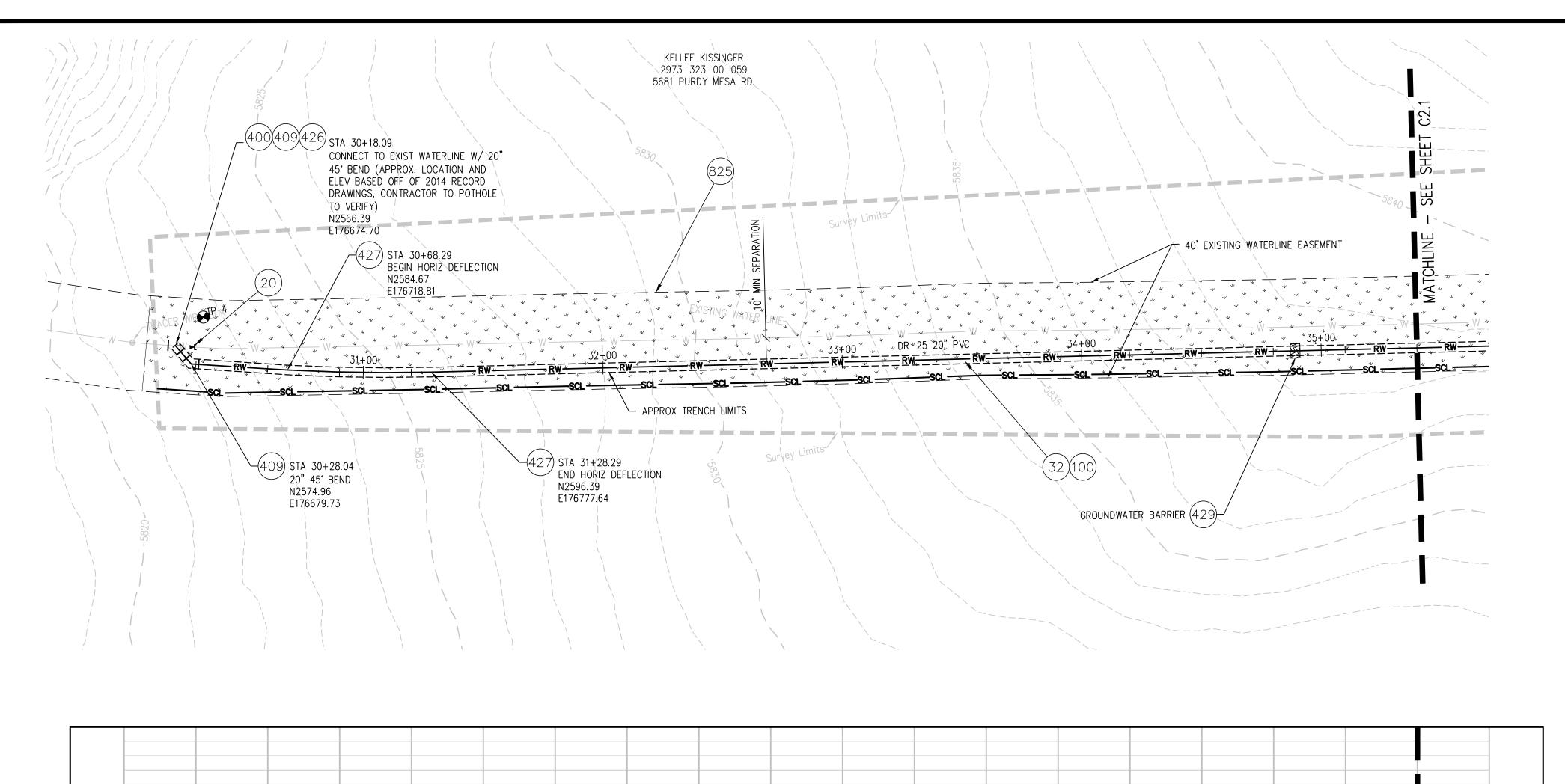
REVISION A CHECKED BY JJM DATE 01 05, 2023

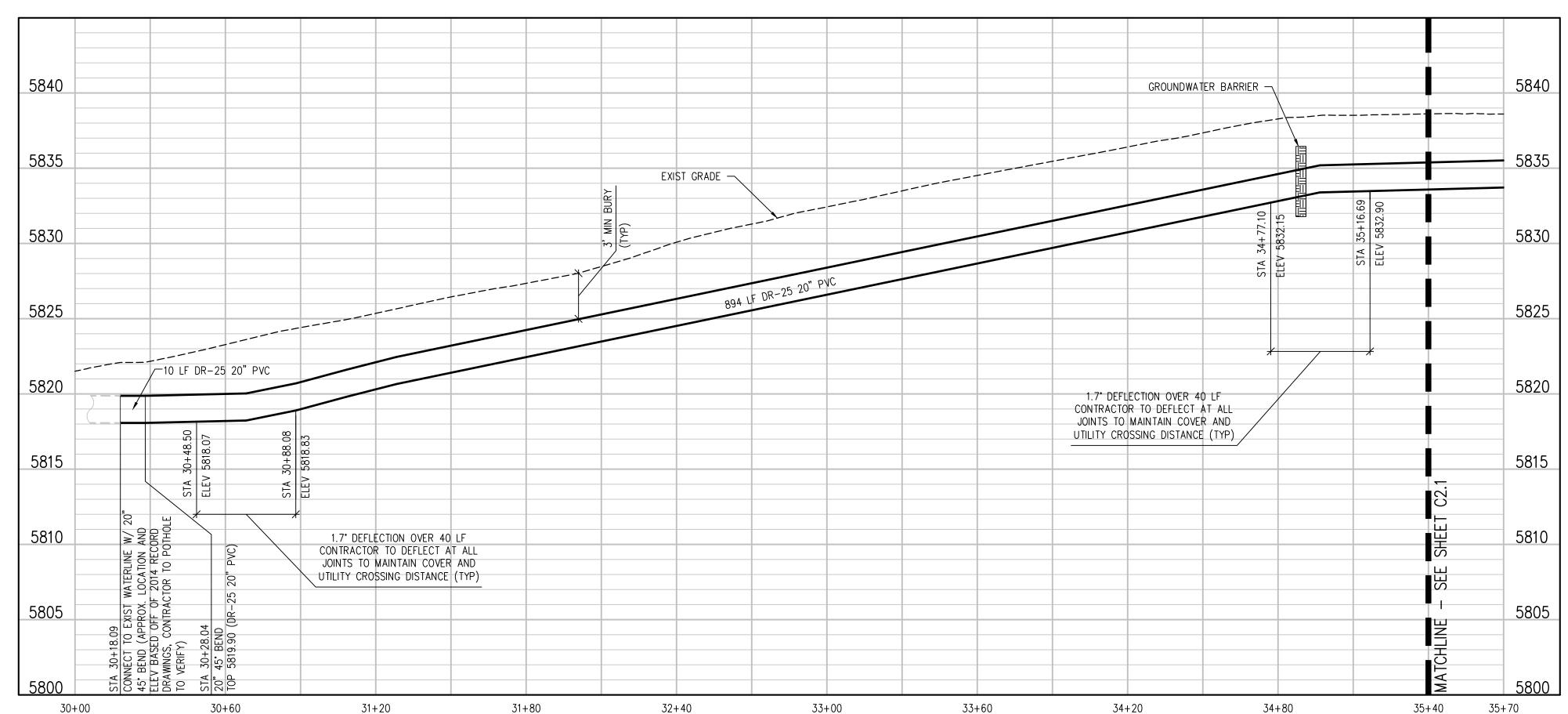
REVISION A APPROVED BY DATE —

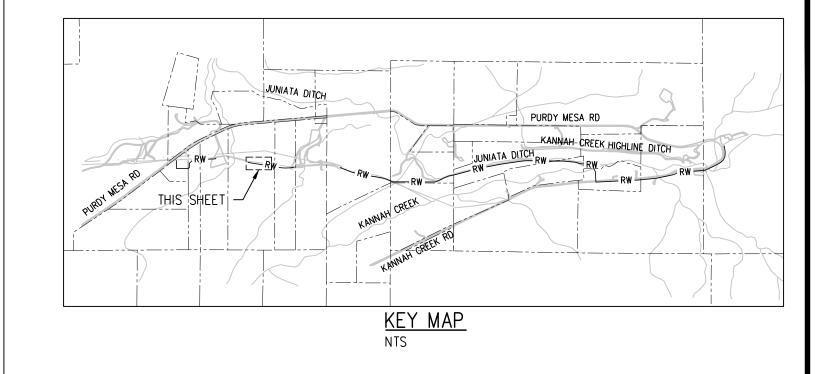


Grand Junction





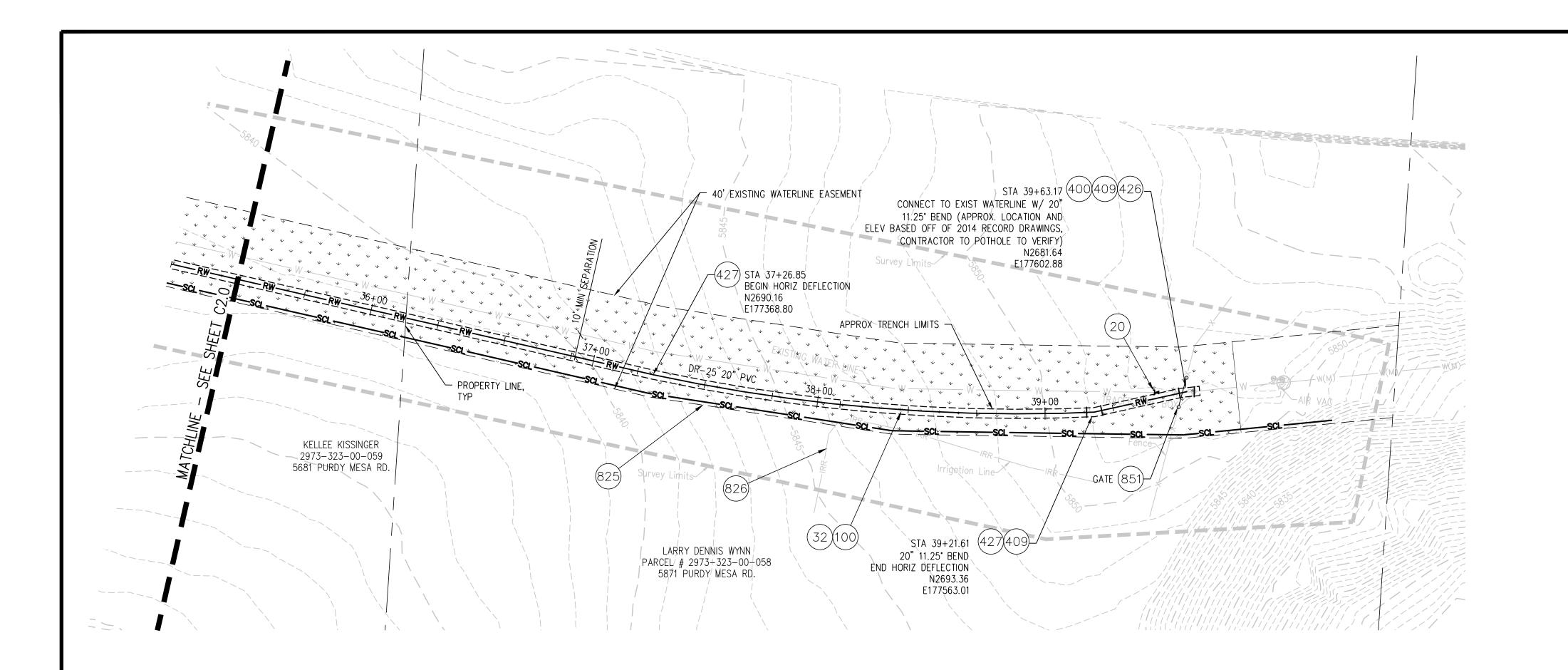


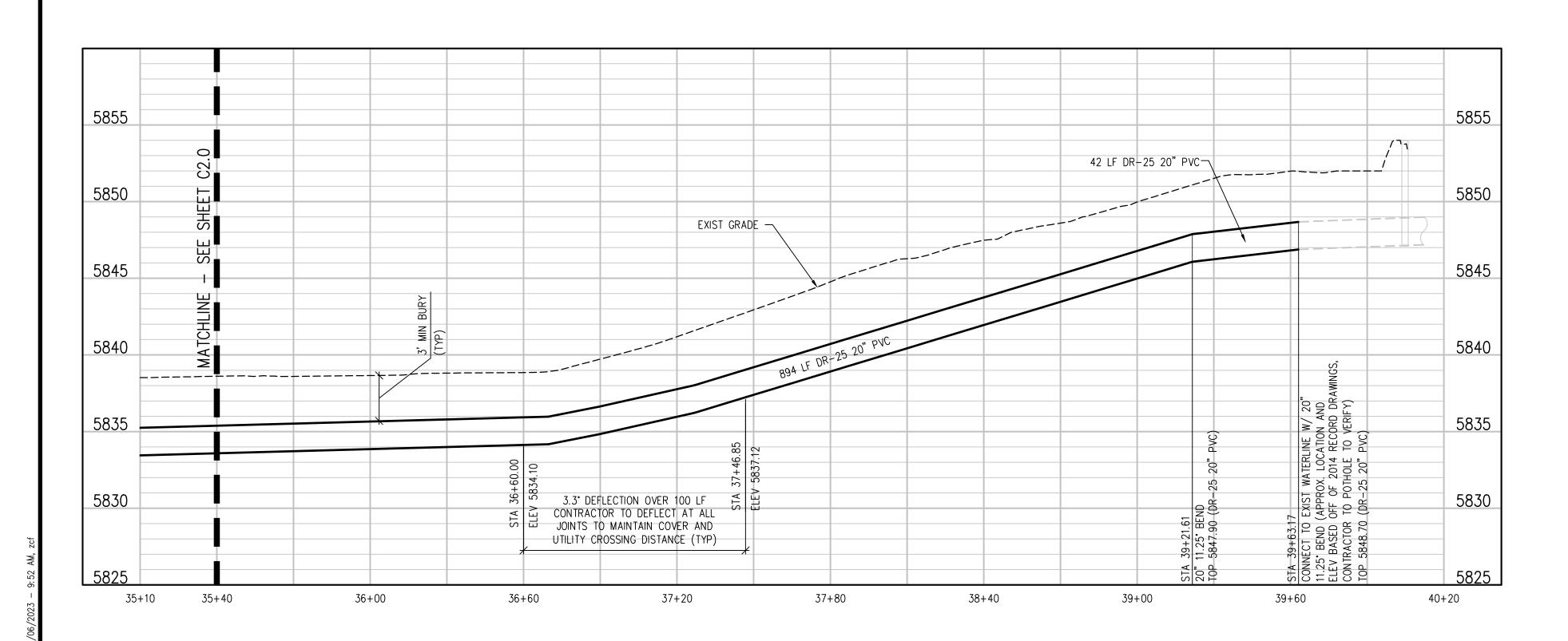


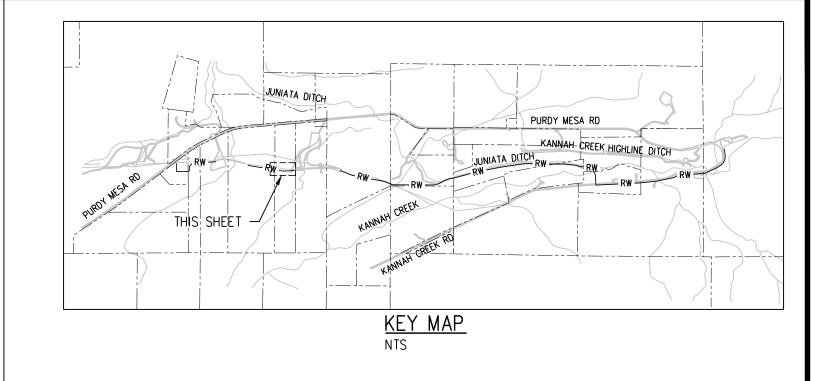
- 20) 202 ABANDON PIPE. ABANDON BY PLUGGING REMAINING ENDS WITH CONCRETE
- 201 CLEARING AND GRUBBING (NATIVE VEGETATION CONSISTS OF SAGEBRUSH CEDARS, OAK BUSHES, TREES)
- 210 RESET LANDSCAPE GROUND COVER. CONTRACTOR SHALL REMOVE GROUND COVER AND ANY UNDERLYING WEED BARRIER AS NEEDED AND STOCKPILE MATERIALS. CONTRACTOR SHALL RESET THESE MATERIALS AND PROVIDE ADDITIONAL MATERIALS AS NEEDED TO RESTORE LANDSCAPING.
- (400) 102.7/108.2 WATER MAIN PIPE (C-900 DR-25 PVC) (SIZE AS SHOWN). INCLUDES TYPE A BEDDING AND HAUNCHING MATERIAL AND BACKFILL OF TRENCH WITH NATIVE MATERIALS MEETING 103.16 EARTH BACKFILL MATERIAL.
- (409) 102.8/108.3 ELBOW (SIZE AND ANGLE AS SHOWN)
- (426) CONNECT TO EXISTING WATER PIPE/VALVE/FITTING. THE CONTRACT UNIT PRICE FOR WATER PIPE SHALL INCLUDE THE COST OF CONNECTION TO EXISTING PIPELINE
- (427) DEFLECT PIPE AS SHOWN.
- (429) 103 GROUNDWATER BARRIER (INCIDENTAL TO WATER LINE INSTALLATION PAY
- CONTRACTOR IS RESPONSIBLE FOR REPAIR COSTS ASSOCIATED WITH ANY/ALL DAMAGE TO PRIVATE PROPERTY BEHIND ROW LINE OR EASEMENT LIMITS.

NOTES:

- 1) CONTRACTOR TO COORDINATE WITH PROPERTY OWNER AND CITY PRIOR TO CONSTRUCTION FOR LOCATION OF ANY EXISTING ABOVE OR BELOW GROUND PRIVATELY OWNED FEATURES WITHIN THE EASEMENT THAT REQUIRES PROTECTION. FEATURES SHALL BE IDENTIFIED IN THE FIELD AND MARKED ON THE PLANS.
- 2) CONTRACTOR TO COORDINATE WITH PROPERTY OWNER AND CITY PRIOR TO CONSTRUCTION FOR RELOCATION OF EXISTING ABOVE GROUND FEATURES THAT ARE IN CONFLICT WITH THE NEW CONSTRUCTION WITHIN THE EASEMENT AREA
- 3) TURN BELLS TO POINT UPHILL ON SLOPES GREATER THAN 15%







- (20) 202 ABANDON PIPE. ABANDON BY PLUGGING REMAINING ENDS WITH CONCRETE.
- 201 CLEARING AND GRUBBING (NATIVE VEGETATION CONSISTS OF SAGEBRUSH, CEDARS, OAK BUSHES, TREES).
- 210 RESET LANDSCAPE GROUND COVER. CONTRACTOR SHALL REMOVE GROUND COVER AND ANY UNDERLYING WEED BARRIER AS NEEDED AND STOCKPILE MATERIALS. CONTRACTOR SHALL RESET THESE MATERIALS AND PROVIDE ADDITIONAL MATERIALS AS NEEDED TO RESTORE LANDSCAPING.
- (102) 210 RESET FENCE.
- (400) 102.7/108.2 WATER MAIN PIPE (C-900 DR-25 PVC) (SIZE AS SHOWN). INCLUDES TYPE A BEDDING AND HAUNCHING MATERIAL AND BACKFILL OF TRENCH WITH NATIVE MATERIALS MEETING 103.16 EARTH BACKFILL MATERIAL.
- (409) 102.8/108.3 ELBOW (SIZE AND ANGLE AS SHOWN)
- CONNECT TO EXISTING WATER PIPE/VALVE/FITTING. THE CONTRACT UNIT PRICE FOR WATER PIPE SHALL INCLUDE THE COST OF CONNECTION TO EXISTING PIPELINE
- (427) DEFLECT PIPE AS SHOWN.
- (825) CONTRACTOR IS RESPONSIBLE FOR REPAIR COSTS ASSOCIATED WITH ANY/ALL DAMAGE TO PRIVATE PROPERTY BEHIND ROW LINE OR EASEMENT LIMITS.
- (826) PROTECT EXISTING UTILITY LINE IN PLACE.
- (851) INSTALL 12-FT 6-BAR TUBE STYLE GATE. CONNECT TO FENCE. HEIGHT TO MATCH EXISTING FENCE HEIGHT.

NOTES

- CONTRACTOR TO COORDINATE WITH PROPERTY OWNER AND CITY PRIOR TO CONSTRUCTION FOR LOCATION OF ANY EXISTING ABOVE OR BELOW GROUND PRIVATELY OWNED FEATURES WITHIN THE EASEMENT THAT REQUIRES PROTECTION. FEATURES SHALL BE IDENTIFIED IN THE FIELD AND MARKED ON THE PLANS.
- 2) CONTRACTOR TO COORDINATE WITH PROPERTY OWNER AND CITY PRIOR TO CONSTRUCTION FOR RELOCATION OF EXISTING ABOVE GROUND FEATURES THAT ARE IN CONFLICT WITH THE NEW CONSTRUCTION WITHIN THE EASEMENT AREA
- 3) TURN BELLS TO POINT UPHILL ON SLOPES GREATER THAN 15%

DESCRIPTION

REVISION A

REVIS

ALES:

PLAN & PROFILE


HORIZONTAL

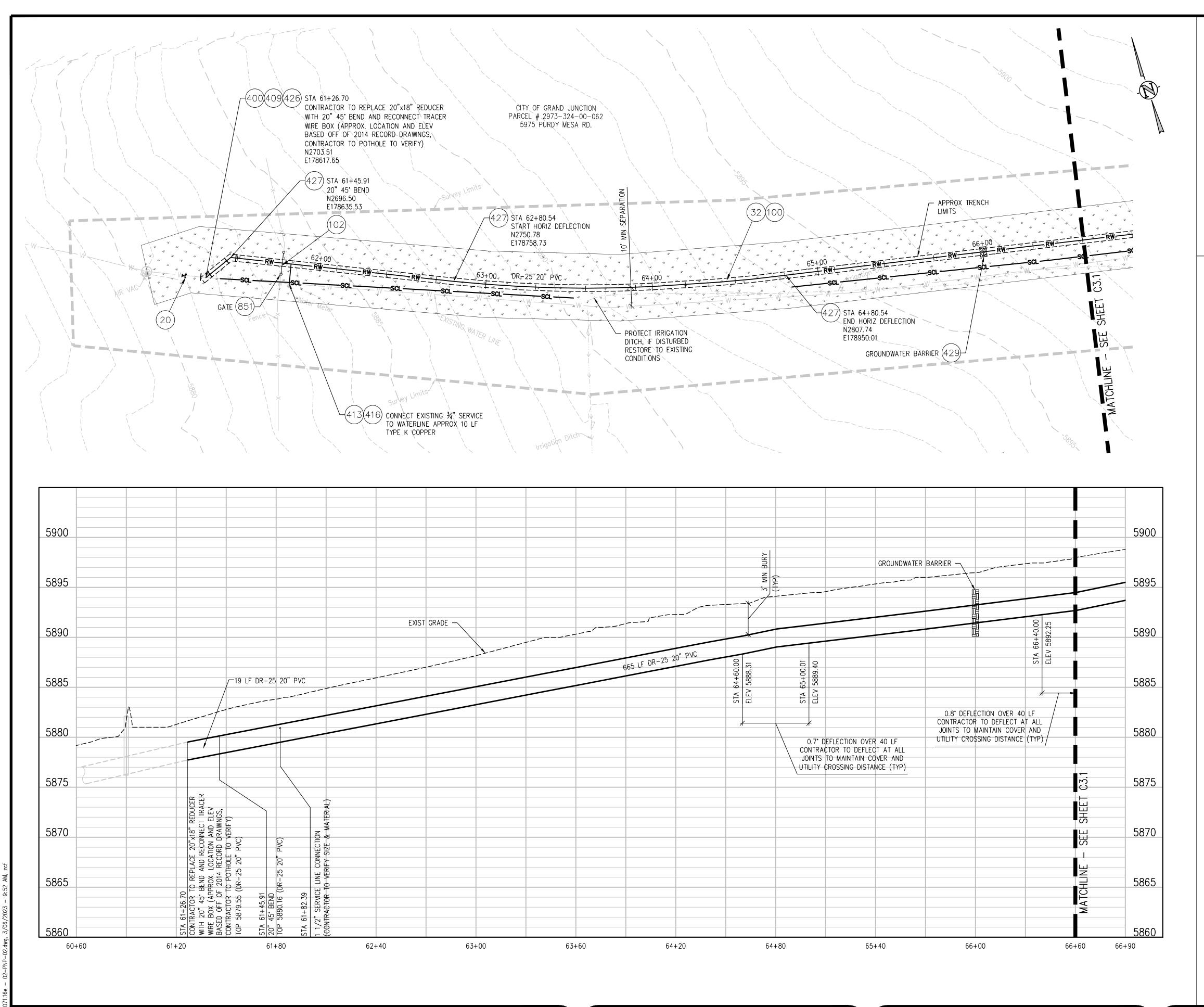
O 15 30 60

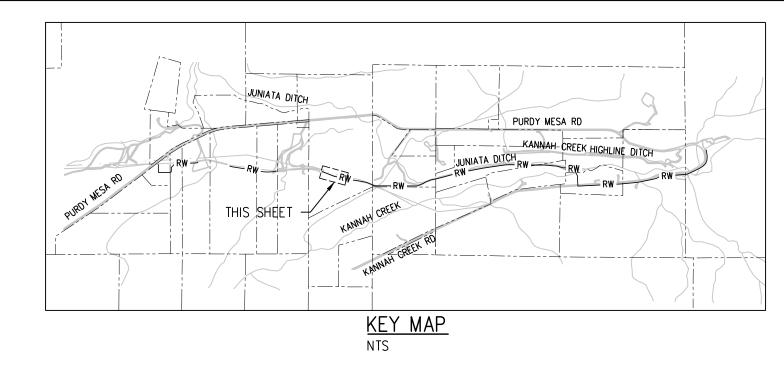
VERTICAL

5 10

Grand Junction



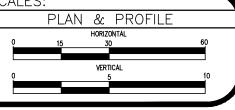





- (20) 202 ABANDON PIPE. ABANDON BY PLUGGING REMAINING ENDS WITH CONCRETE
- (32) 201 CLEARING AND GRUBBING (NATIVE VEGETATION CONSISTS OF SAGEBRUSH, CEDARS, OAK BUSHES, TREES).
- (100) 210 RESET LANDSCAPE GROUND COVER. CONTRACTOR SHALL REMOVE GROUND COVER AND ANY UNDERLYING WEED BARRIER AS NEEDED AND STOCKPILE MATERIALS. CONTRACTOR SHALL RESET THESE MATERIALS AND PROVIDE ADDITIONAL MATERIALS AS NEEDED TO RESTORE LANDSCAPING.
- (102) 210 RESET FENCE. (HEIGHT AND MATERIAL AS SHOW ON PLAN)
- (400) 102.7/108.2 WATER MAIN PIPE (C-900 DR-25 PVC) (SIZE AS SHOWN). INCLUDES TYPE A BEDDING AND HAUNCHING MATERIAL AND BACKFILL OF TRENCH WITH NATIVE MATERIALS MEETING 103.16 EARTH BACKFILL MATERIAL.
- (409) 102.8/108.3 ELBOW (SIZE AND ANGLE AS SHOWN)
- (413) 102.7c/108.4 WATER SERVICE LINE (TYPE K COPPER) (SIZE AS SHOWN ON PLANS)
- (416) 102.8j/108.4 CORPORATION STOP (SIZE AS SHOWN ON PLANS)
- (426) CONNECT TO EXISTING WATER PIPE/VALVE/FITTING. THE CONTRACT UNIT PRICE FOR WATER PIPE SHALL INCLUDE THE COST OF CONNECTION TO EXISTING PIPELINE
- (427) DEFLECT PIPE AS SHOWN.
- (429) 103 GROUNDWATER BARRIER (INCIDENTAL TO WATER LINE INSTALLATION PAY
- (851) INSTALL 12-FT 6-BAR TUBE STYLE GATE. CONNECT TO FENCE. HEIGHT TO MATCH EXISTING FENCE HEIGHT.

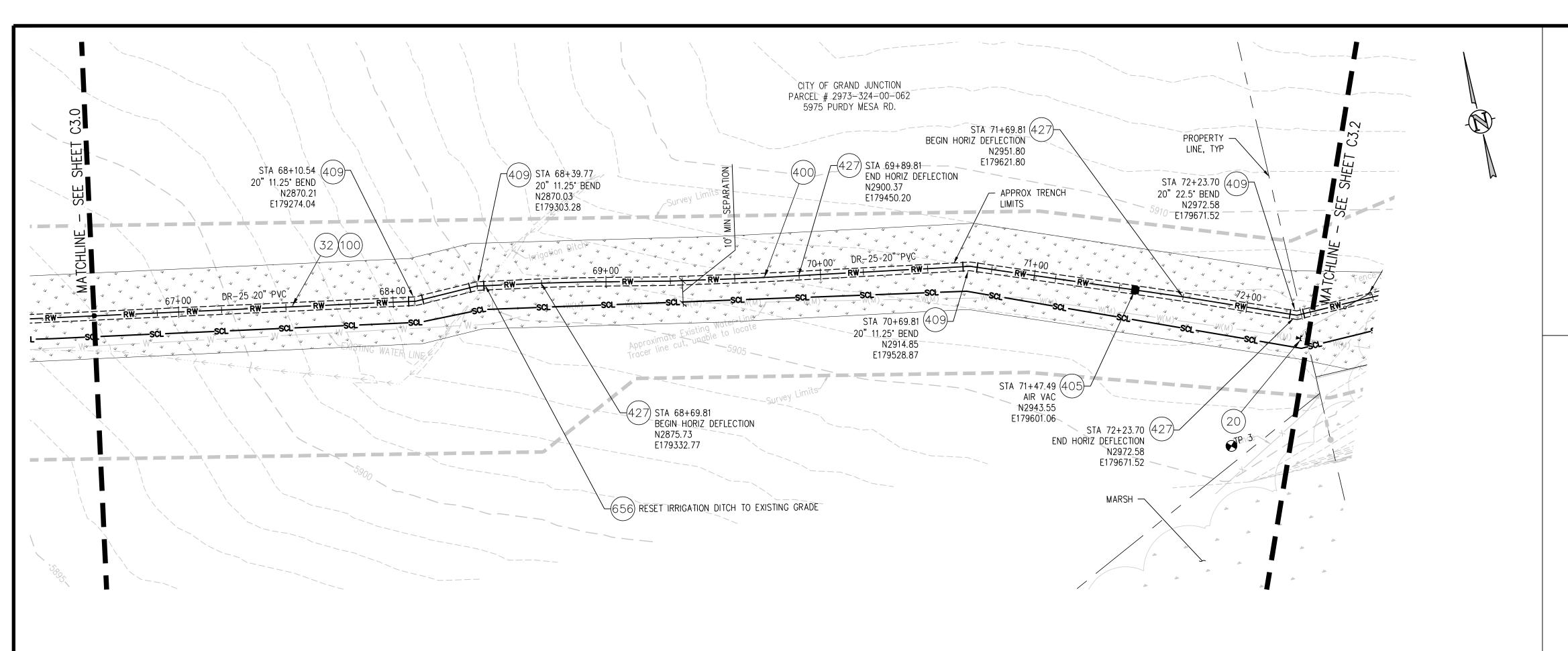
- 1) CONTRACTOR TO COORDINATE WITH PROPERTY OWNER AND CITY PRIOR TO CONSTRUCTION FOR LOCATION OF ANY EXISTING ABOVE OR BELOW GROUND PRIVATELY OWNED FEATURES WITHIN THE EASEMENT THAT REQUIRES PROTECTION. FEATURES SHALL BE IDENTIFIED IN THE FIELD AND MARKED ON THE PLANS.
- 2) CONTRACTOR TO COORDINATE WITH PROPERTY OWNER AND CITY PRIOR TO CONSTRUCTION FOR RELOCATION OF EXISTING ABOVE GROUND FEATURES THAT ARE IN CONFLICT WITH THE NEW CONSTRUCTION WITHIN THE EASEMENT AREA
- 3) TURN BELLS TO POINT UPHILL ON SLOPES GREATER THAN 15%

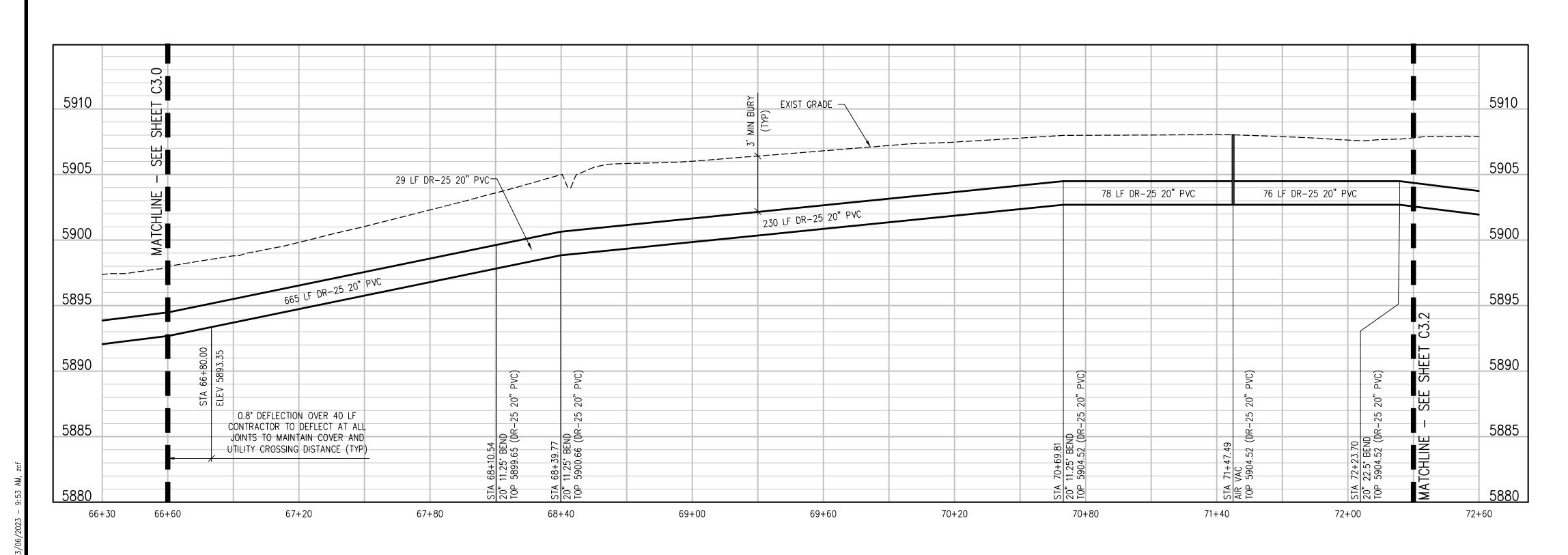
DESCRIPTION DRAWN BY ____ZCF ____ DATE 03 03, 2023 PLAN & PROFILE REVISION 🗘 🛚 DESIGNED BY <u>LAL/ZCF</u> DATE <u>03 03, 2023</u> REVISION 🖄 CHECKED BY JJM DATE 01 05, 2023 REVISION A REVISION A APPROVED BY _____ DATE _

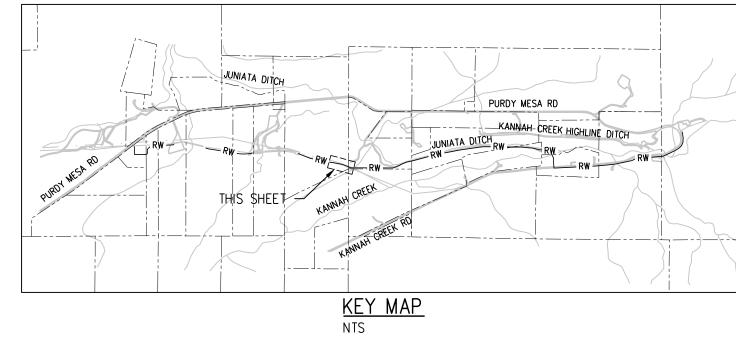












- ig(20 ig) $\,$ 202 ABANDON PIPE. ABANDON BY PLUGGING REMAINING ENDS WITH CONCRETE.
- 201 CLEARING AND GRUBBING (NATIVE VEGETATION CONSISTS OF SAGEBRUSH CEDARS, OAK BUSHES, TREES).
- (100) 210 RESET LANDSCAPE GROUND COVER. CONTRACTOR SHALL REMOVE GROUND COVER AND ANY UNDERLYING WEED BARRIER AS NEEDED AND STOCKPILE MATERIALS. CONTRACTOR SHALL RESET THESE MATERIALS AND PROVIDE ADDITIONAL MATERIALS AS NEEDED TO RESTORE LANDSCAPING.
- 102.7/108.2 WATER MAIN PIPE (C-900 DR-25 PVC) (SIZE AS SHOWN). INCLUDES TYPE A BEDDING AND HAUNCHING MATERIAL AND BACKFILL OF TRENCH WITH NATIVE MATERIALS MEETING 103.16 EARTH BACKFILL MATERIAL.
- (405) 102.8g/102.8h/108.3 AIR VALVE AND VAULT (SIZE AS SHOWN)
- (409) 102.8/108.3 ELBOW (SIZE AND ANGLE AS SHOWN)
- (427) DEFLECT PIPE AS SHOWN.
- (656) 203 REGRADE IRRIGATION CHANNEL TO MATCH HISTORICAL FLOW PATTERNS

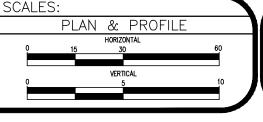
NOTE

- 1) CONTRACTOR TO COORDINATE WITH PROPERTY OWNER AND CITY PRIOR TO CONSTRUCTION FOR LOCATION OF ANY EXISTING ABOVE OR BELOW GROUND PRIVATELY OWNED FEATURES WITHIN THE EASEMENT THAT REQUIRES PROTECTION. FEATURES SHALL BE IDENTIFIED IN THE FIELD AND MARKED ON THE PLANS.
- 2) CONTRACTOR TO COORDINATE WITH PROPERTY OWNER AND CITY PRIOR TO CONSTRUCTION FOR RELOCATION OF EXISTING ABOVE GROUND FEATURES THAT ARE IN CONFLICT WITH THE NEW CONSTRUCTION WITHIN THE EASEMENT AREA
- 3) TURN BELLS TO POINT UPHILL ON SLOPES GREATER THAN 15%

DESCRIPTION

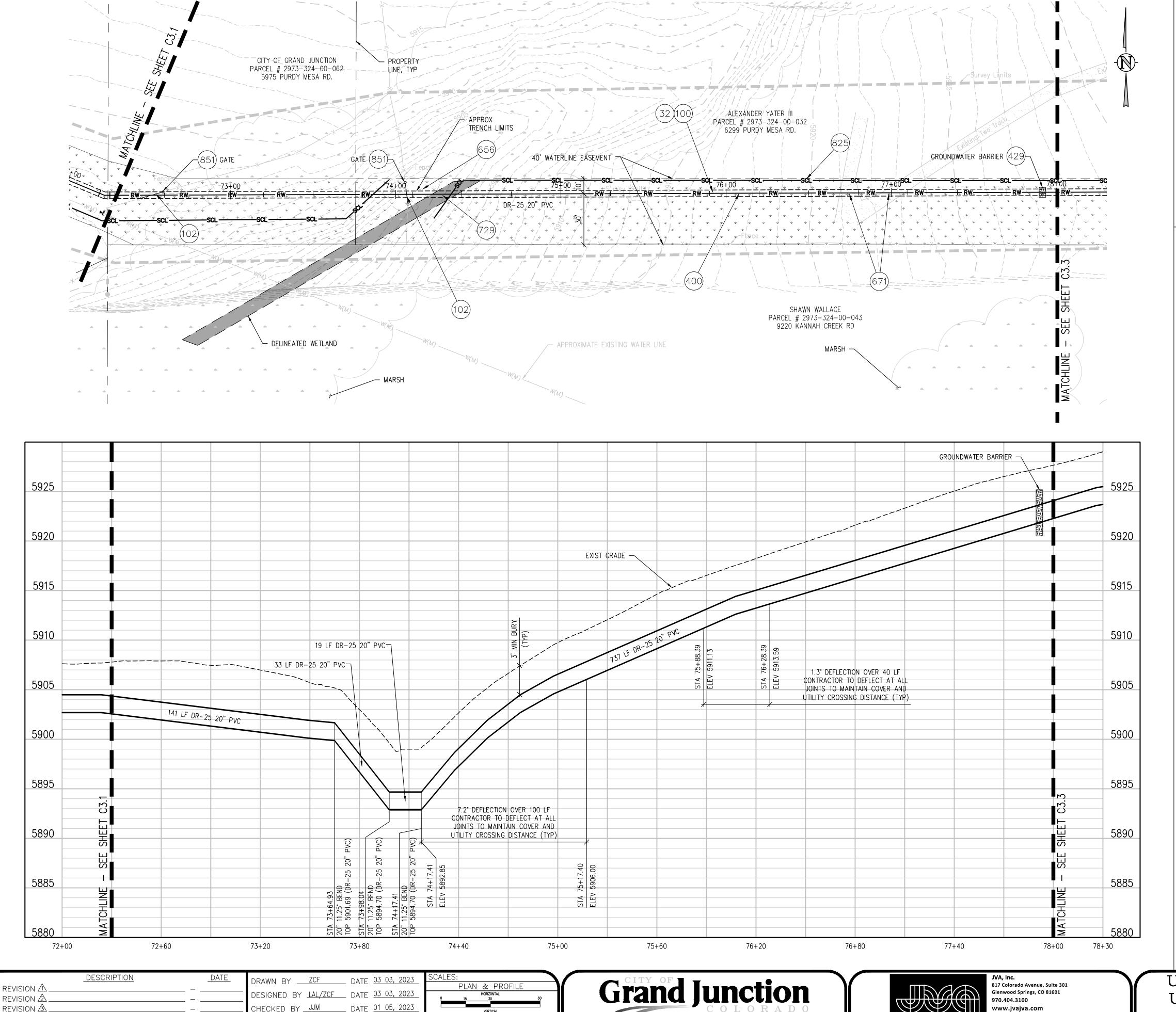
REVISION A

REVIS



Grand Junction



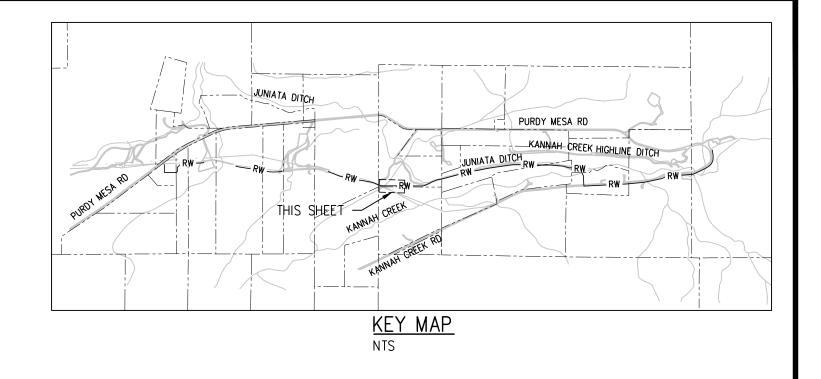


CHECKED BY JJM DATE 01 05, 2023

APPROVED BY _____ DATE _

REVISION A

REVISION A



CONSTRUCTION NOTES

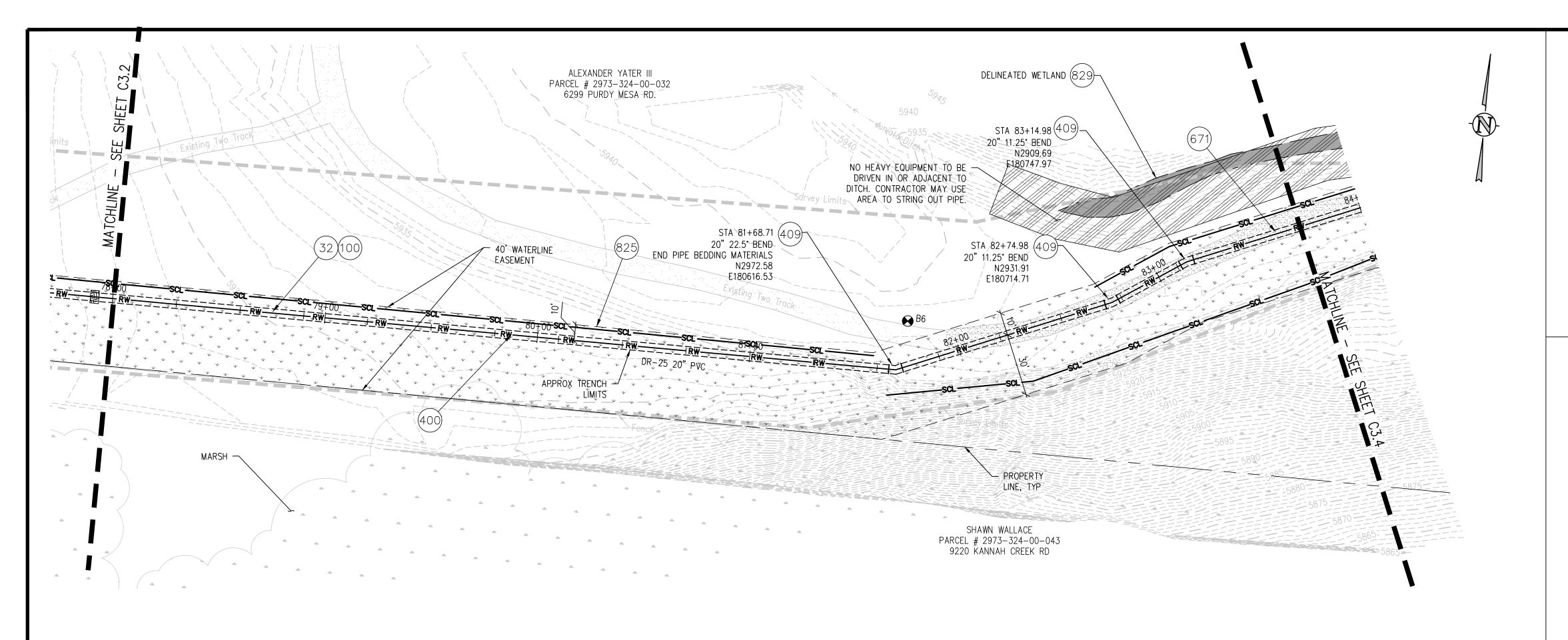
- $(\,\,$ 32 $)\,\,$ 201 CLEARING AND GRUBBING (NATIVE VEGETATION CONSISTS OF SAGEBRUSH CEDARS, OAK BUSHES, TREES).
- (100) 210 RESET LANDSCAPE GROUND COVER. CONTRACTOR SHALL REMOVE GROUND COVER AND ANY UNDERLYING WEED BARRIER AS NEEDED AND STOCKPILE MATERIALS. CONTRACTOR SHALL RESET THESE MATERIALS AND PROVIDE ADDITIONAL MATERIALS AS NEEDED TO RESTORE LANDSCAPING.
- (102) 210 RESET FENCE.
- ig(400ig) 102.7/108.2 WATER MAIN PIPE (C-900 DR-25 PVC) (SIZE AS SHOWN). INCLUDES TYPE A BEDDING AND HAUNCHING MATERIAL AND BACKFILL OF TRENCH WITH NATIVE MATERIALS MEETING 103.16 EARTH BACKFILL MATERIAL
- (407) 102.8/108.3 TEE (SIZE AS SHOWN)
- (428) 102.8/108.3 BLOW OFF ASSEMBLY (SEE SPECIAL PROVISIONS DETAIL FOR SIZE, MATERIALS, AND CONSTRUCTION)
- (429) 103 GROUNDWATER BARRIER (INCIDENTAL TO WATER LINE INSTALLATION PAY
- (656) 203 REGRADE DITCH TO MATCH HISTORICAL FLOW PATTERNS
- (671) 304 WASHED ROCK SURFACE COURSE FOR GRAVEL DRIVEWAYS. MATCH EXISTING TYPE. THICKNESS IS 2" MIN. AND 3" MAX.
- (729) 207 WETLAND TOPSOIL REMOVAL AND STOCKPILE (CONTRACTOR SHALL SALVAGE WETLAND TOPSOIL FROM LIMITS SHOWN ON THE PLAN AND PLACE IN STOCKPILES OR WINDROWS TO BE REUSED FOR SURFACE RESTORATION)
- (825) CONTRACTOR IS RESPONSIBLE FOR REPAIR COSTS ASSOCIATED WITH ANY/ALL DAMAGE TO PRIVATE PROPERTY BEHIND ROW LINE OR EASEMENT LIMITS.
- (851) INSTALL 12-FT 6-BAR TUBE STYLE GATE. CONNECT TO FENCE. HEIGHT TO MATCH EXISTING FENCE HEIGHT.

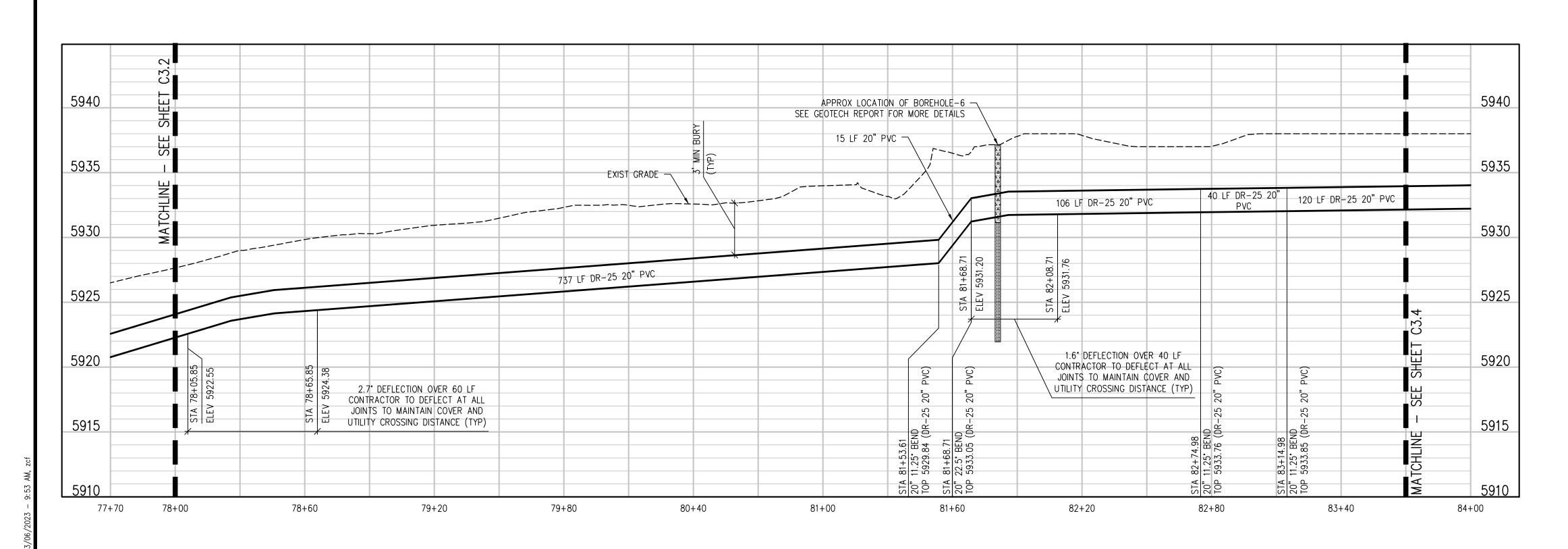
www.jvajva.com

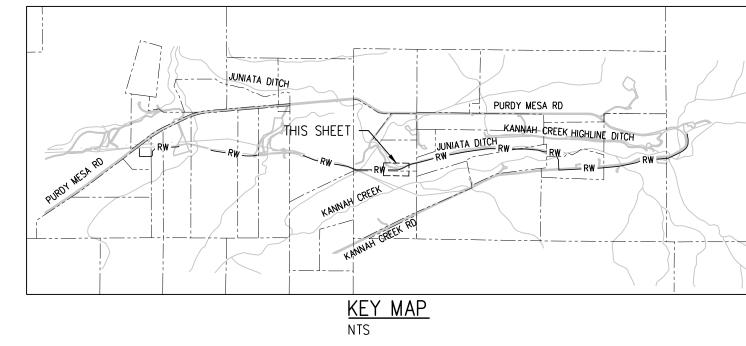
CONSULTING ENGINEERS

Boulder ● Fort Collins ● Winter Park

- 1) CONTRACTOR TO COORDINATE WITH PROPERTY OWNER AND CITY PRIOR TO CONSTRUCTION FOR LOCATION OF ANY EXISTING ABOVE OR BELOW GROUND PRIVATELY OWNED FEATURES WITHIN THE EASEMENT THAT REQUIRES PROTECTION. FEATURES SHALL BE IDENTIFIED IN THE FIELD AND MARKED ON THE PLANS.
- 2) CONTRACTOR TO COORDINATE WITH PROPERTY OWNER AND CITY PRIOR TO CONSTRUCTION FOR RELOCATION OF EXISTING ABOVE GROUND FEATURES THAT ARE IN CONFLICT WITH THE NEW CONSTRUCTION WITHIN THE EASEMENT AREA
- 3) TURN BELLS TO POINT UPHILL ON SLOPES GREATER THAN 15%







- 201 CLEARING AND GRUBBING (NATIVE VEGETATION CONSISTS OF SAGEBRUSH, CEDARS, OAK BUSHES, TREES).
- 210 RESET LANDSCAPE GROUND COVER. CONTRACTOR SHALL REMOVE GROUND COVER AND ANY UNDERLYING WEED BARRIER AS NEEDED AND STOCKPILE MATERIALS. CONTRACTOR SHALL RESET THESE MATERIALS AND PROVIDE ADDITIONAL MATERIALS AS NEEDED TO RESTORE LANDSCAPING.
- 102.7/108.2 WATER MAIN PIPE (C-900 DR-25 PVC) (SIZE AS SHOWN). INCLUDES TYPE A BEDDING AND HAUNCHING MATERIAL AND BACKFILL OF TRENCH WITH NATIVE MATERIALS MEETING 103.16 EARTH BACKFILL MATERIAL.
- (409) 102.8/108.3 ELBOW (SIZE AND ANGLE AS SHOWN)
- (671) 304 WASHED ROCK SURFACE COURSE FOR GRAVEL DRIVEWAYS. MATCH EXISTING TYPE. THICKNESS IS 2" MIN. AND 3" MAX.
- (825) CONTRACTOR IS RESPONSIBLE FOR REPAIR COSTS ASSOCIATED WITH ANY/ALL DAMAGE TO PRIVATE PROPERTY BEHIND ROW LINE OR EASEMENT LIMITS.
- (829) PROTECT WETLAND

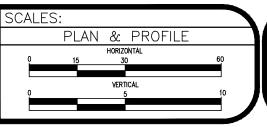
NOTES:

- CONTRACTOR TO COORDINATE WITH PROPERTY OWNER AND CITY PRIOR TO CONSTRUCTION FOR LOCATION OF ANY EXISTING ABOVE OR BELOW GROUND PRIVATELY OWNED FEATURES WITHIN THE EASEMENT THAT REQUIRES PROTECTION. FEATURES SHALL BE IDENTIFIED IN THE FIELD AND MARKED ON THE PLANS.
- 2) CONTRACTOR TO COORDINATE WITH PROPERTY OWNER AND CITY PRIOR TO CONSTRUCTION FOR RELOCATION OF EXISTING ABOVE GROUND FEATURES THAT ARE IN CONFLICT WITH THE NEW CONSTRUCTION WITHIN THE EASEMENT AREA
- 3) TURN BELLS TO POINT UPHILL ON SLOPES GREATER THAN 15%


DESCRIPTION

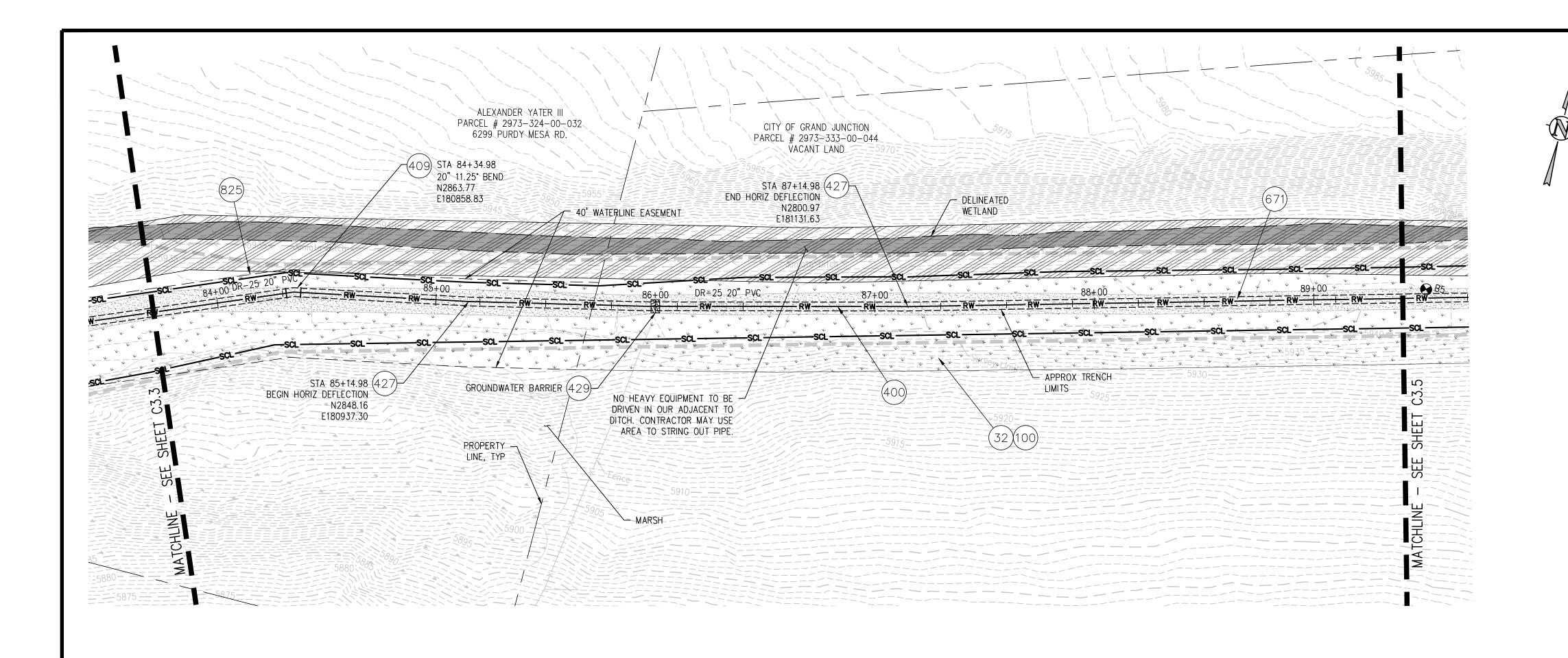
REVISION A

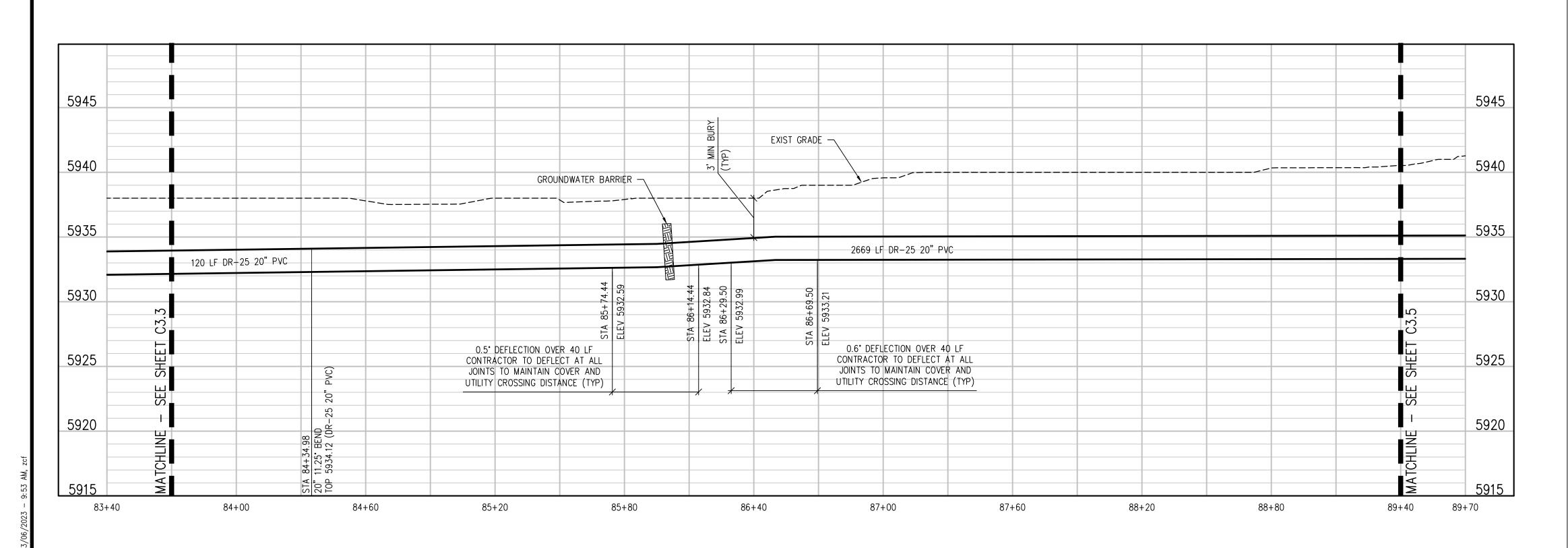
REVIS

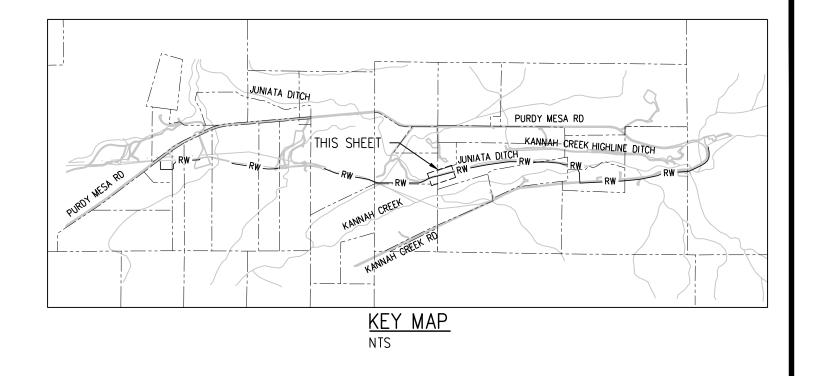


Grand Junction









- 201 CLEARING AND GRUBBING (NATIVE VEGETATION CONSISTS OF SAGEBRUSH, CEDARS, OAK BUSHES, TREES).
- 210 RESET LANDSCAPE GROUND COVER. CONTRACTOR SHALL REMOVE GROUND COVER AND ANY UNDERLYING WEED BARRIER AS NEEDED AND STOCKPILE MATERIALS. CONTRACTOR SHALL RESET THESE MATERIALS AND PROVIDE ADDITIONAL MATERIALS AS NEEDED TO RESTORE LANDSCAPING.
- 102.7/108.2 WATER MAIN PIPE (C-900 DR-25 PVC) (SIZE AS SHOWN). INCLUDES TYPE A BEDDING AND HAUNCHING MATERIAL AND BACKFILL OF TRENCH WITH NATIVE MATERIALS MEETING 103.16 EARTH BACKFILL MATERIAL.
- (409) 102.8/108.3 ELBOW (SIZE AND ANGLE AS SHOWN)
- (427) DEFLECT PIPE AS SHOWN.
- (429) 103 GROUNDWATER BARRIER (INCIDENTAL TO WATER LINE INSTALLATION PAY ITEM)
- (671) 304 WASHED ROCK SURFACE COURSE FOR GRAVEL DRIVEWAYS. MATCH EXISTING TYPE. THICKNESS IS 2" MIN. AND 3" MAX.
- (825) CONTRACTOR IS RESPONSIBLE FOR REPAIR COSTS ASSOCIATED WITH ANY/ALL DAMAGE TO PRIVATE PROPERTY BEHIND ROW LINE OR EASEMENT LIMITS.

NOTES

- 1) CONTRACTOR TO COORDINATE WITH PROPERTY OWNER AND CITY PRIOR TO CONSTRUCTION FOR LOCATION OF ANY EXISTING ABOVE OR BELOW GROUND PRIVATELY OWNED FEATURES WITHIN THE EASEMENT THAT REQUIRES PROTECTION. FEATURES SHALL BE IDENTIFIED IN THE FIELD AND MARKED ON THE PLANS.
- 2) CONTRACTOR TO COORDINATE WITH PROPERTY OWNER AND CITY PRIOR TO CONSTRUCTION FOR RELOCATION OF EXISTING ABOVE GROUND FEATURES THAT ARE IN CONFLICT WITH THE NEW CONSTRUCTION WITHIN THE EASEMENT AREA
- 3) TURN BELLS TO POINT UPHILL ON SLOPES GREATER THAN 15%

DESCRIPTION

REVISION A

REVIS

PLAN & PROFILE

PLAN & PROFILE

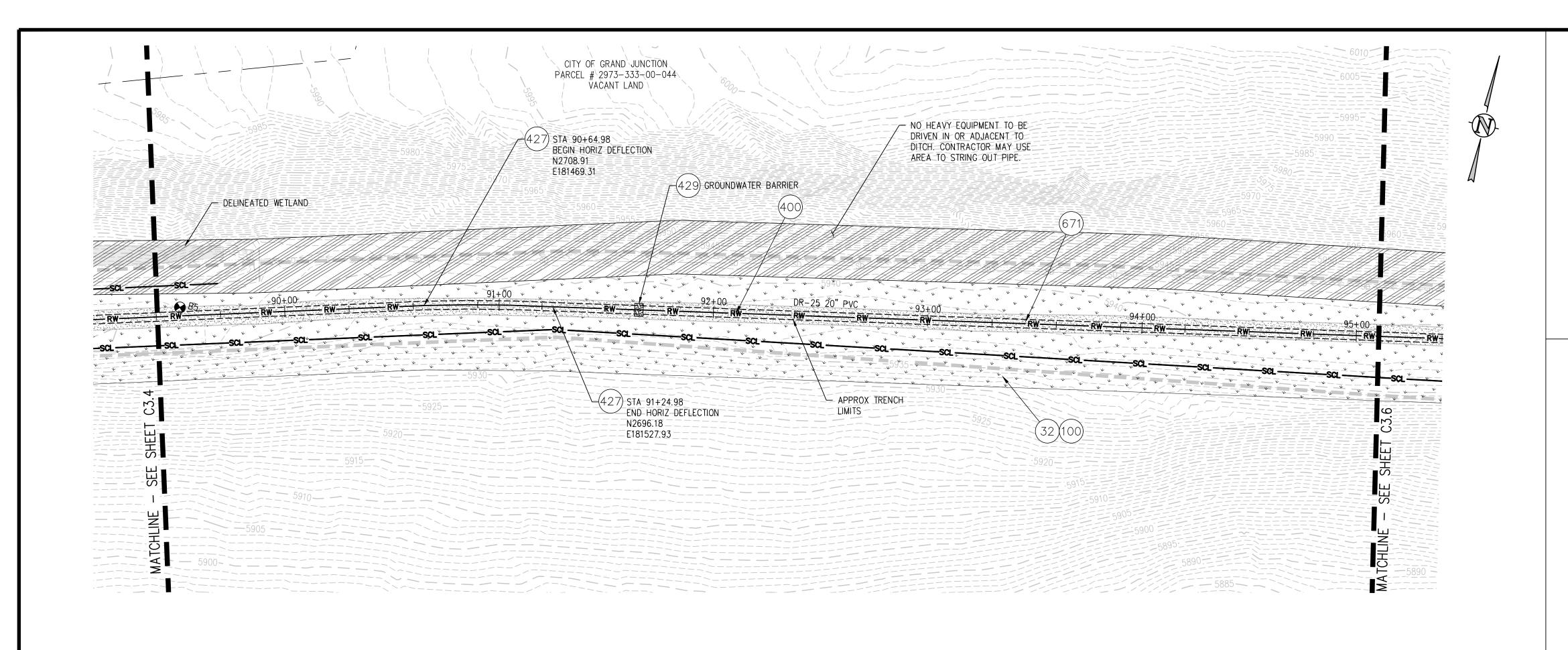
O 15 30 60

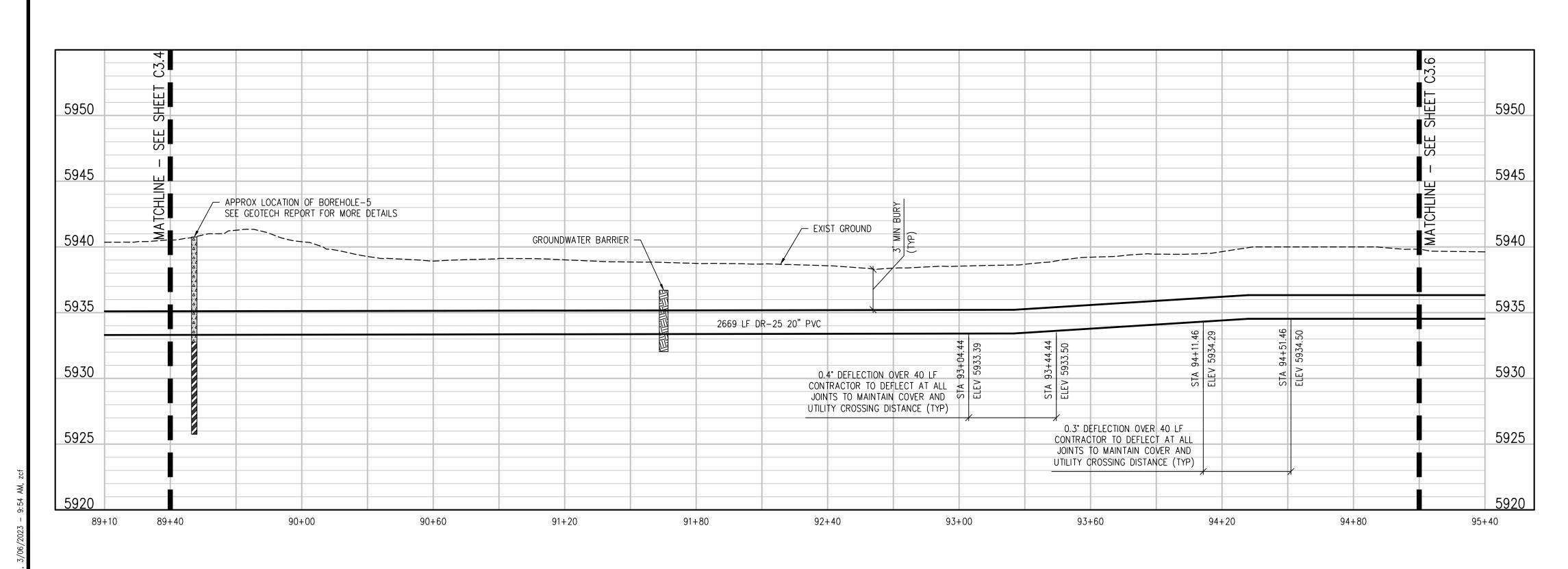
VERTICAL

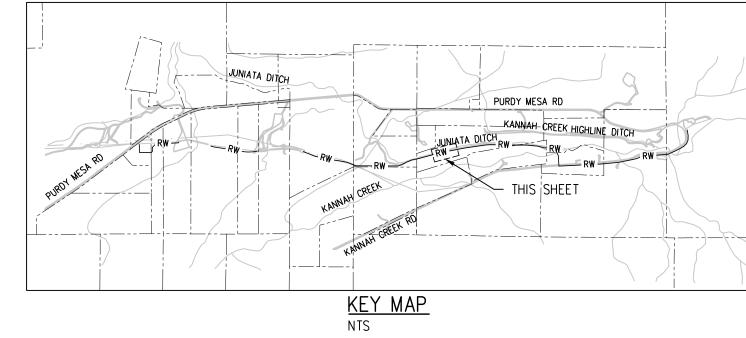
O 5 10

Grand Junction









- 201 CLEARING AND GRUBBING (NATIVE VEGETATION CONSISTS OF SAGEBRUSH, CEDARS, OAK BUSHES, TREES).
- 210 RESET LANDSCAPE GROUND COVER. CONTRACTOR SHALL REMOVE GROUND COVER AND ANY UNDERLYING WEED BARRIER AS NEEDED AND STOCKPILE MATERIALS. CONTRACTOR SHALL RESET THESE MATERIALS AND PROVIDE ADDITIONAL MATERIALS AS NEEDED TO RESTORE LANDSCAPING.
- (400) 102.7/108.2 WATER MAIN PIPE (C-900 DR-25 PVC) (SIZE AS SHOWN). INCLUDES TYPE A BEDDING AND HAUNCHING MATERIAL AND BACKFILL OF TRENCH WITH NATIVE MATERIALS MEETING 103.16 EARTH BACKFILL MATERIAL.
- (427) DEFLECT PIPE AS SHOWN.
- (429) 103 GROUNDWATER BARRIER (INCIDENTAL TO WATER LINE INSTALLATION PAY ITEM)
- (671) 304 WASHED ROCK SURFACE COURSE FOR GRAVEL DRIVEWAYS. MATCH EXISTING TYPE. THICKNESS IS 2" MIN. AND 3" MAX.

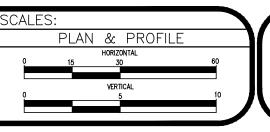
NOTES:

- 1) CONTRACTOR TO COORDINATE WITH PROPERTY OWNER AND CITY PRIOR TO CONSTRUCTION FOR LOCATION OF ANY EXISTING ABOVE OR BELOW GROUND PRIVATELY OWNED FEATURES WITHIN THE EASEMENT THAT REQUIRES PROTECTION. FEATURES SHALL BE IDENTIFIED IN THE FIELD AND MARKED ON THE PLANS.
- 2) CONTRACTOR TO COORDINATE WITH PROPERTY OWNER AND CITY PRIOR TO CONSTRUCTION FOR RELOCATION OF EXISTING ABOVE GROUND FEATURES THAT ARE IN CONFLICT WITH THE NEW CONSTRUCTION WITHIN THE EASEMENT AREA
- 3) TURN BELLS TO POINT UPHILL ON SLOPES GREATER THAN 15%


DESCRIPTION

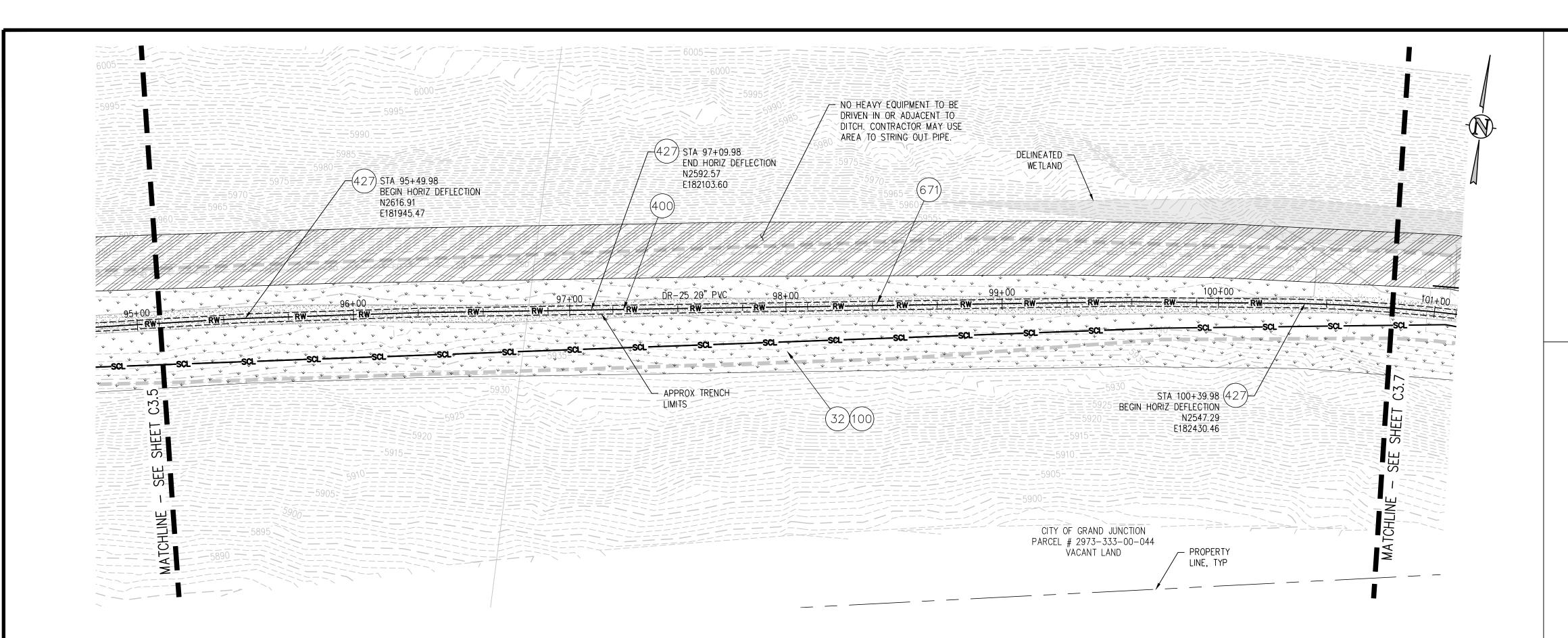
REVISION A

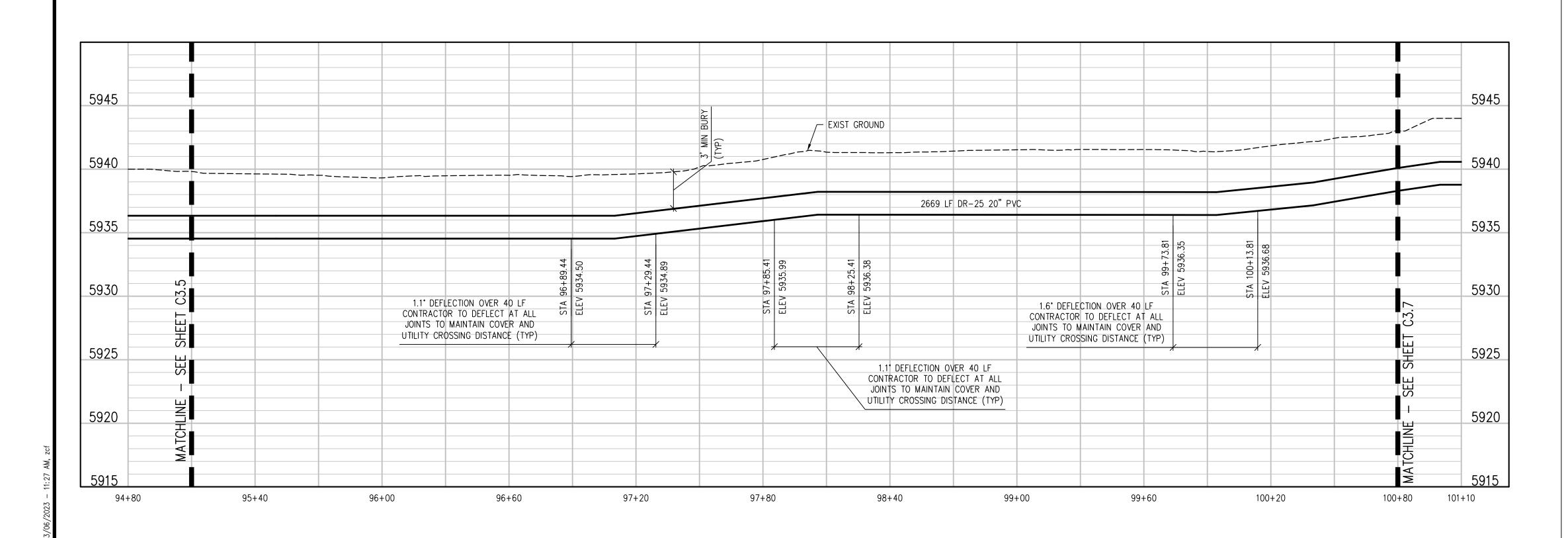
REVIS

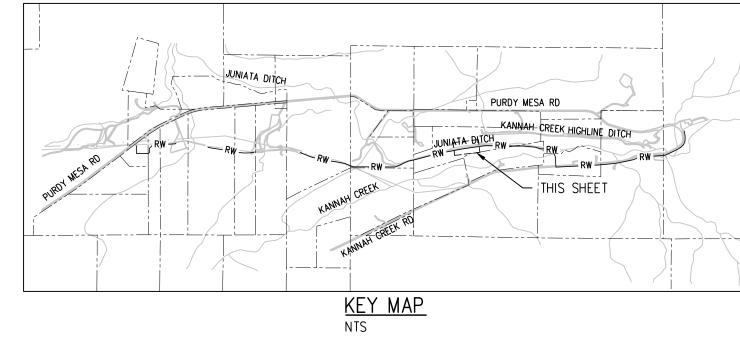


Grand Junction









- 201 CLEARING AND GRUBBING (NATIVE VEGETATION CONSISTS OF SAGEBRUSH CEDARS, OAK BUSHES, TREES).
- 210 RESET LANDSCAPE GROUND COVER. CONTRACTOR SHALL REMOVE GROUND COVER AND ANY UNDERLYING WEED BARRIER AS NEEDED AND STOCKPILE MATERIALS. CONTRACTOR SHALL RESET THESE MATERIALS AND PROVIDE ADDITIONAL MATERIALS AS NEEDED TO RESTORE LANDSCAPING.
- 102.7/108.2 WATER MAIN PIPE (C-900 DR-25 PVC) (SIZE AS SHOWN). INCLUDES TYPE A BEDDING AND HAUNCHING MATERIAL AND BACKFILL OF TRENCH WITH NATIVE MATERIALS MEETING 103.16 EARTH BACKFILL MATERIAL.
- (427) DEFLECT PIPE AS SHOWN.
- 671) 304 WASHED ROCK SURFACE COURSE FOR GRAVEL DRIVEWAYS. MATCH EXISTING TYPE. THICKNESS IS 2" MIN. AND 3" MAX.

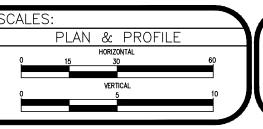
NOTES:

- CONTRACTOR TO COORDINATE WITH PROPERTY OWNER AND CITY PRIOR TO CONSTRUCTION FOR LOCATION OF ANY EXISTING ABOVE OR BELOW GROUND PRIVATELY OWNED FEATURES WITHIN THE EASEMENT THAT REQUIRES PROTECTION. FEATURES SHALL BE IDENTIFIED IN THE FIELD AND MARKED ON THE PLANS.
- 2) CONTRACTOR TO COORDINATE WITH PROPERTY OWNER AND CITY PRIOR TO CONSTRUCTION FOR RELOCATION OF EXISTING ABOVE GROUND FEATURES THAT ARE IN CONFLICT WITH THE NEW CONSTRUCTION WITHIN THE EASEMENT AREA
- 3) TURN BELLS TO POINT UPHILL ON SLOPES GREATER THAN 15%

DESCRIPTION

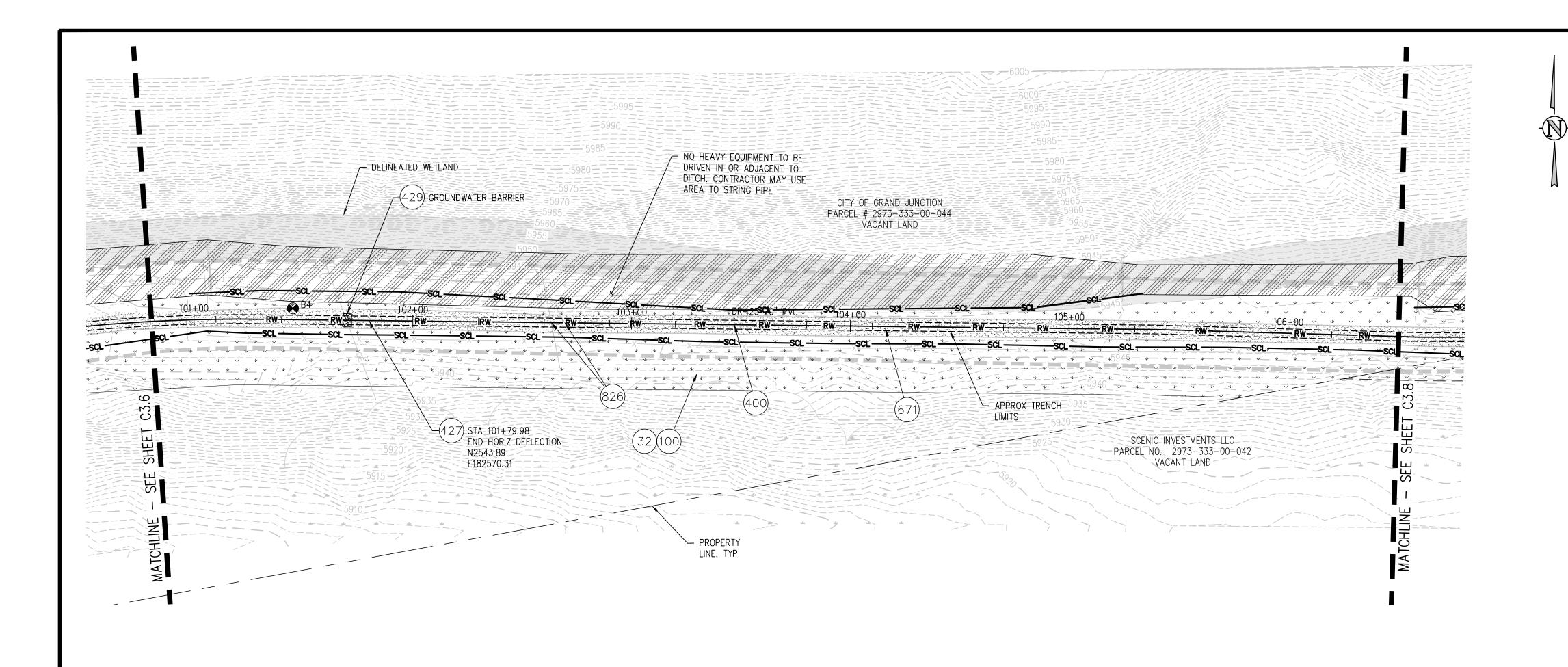
REVISION A

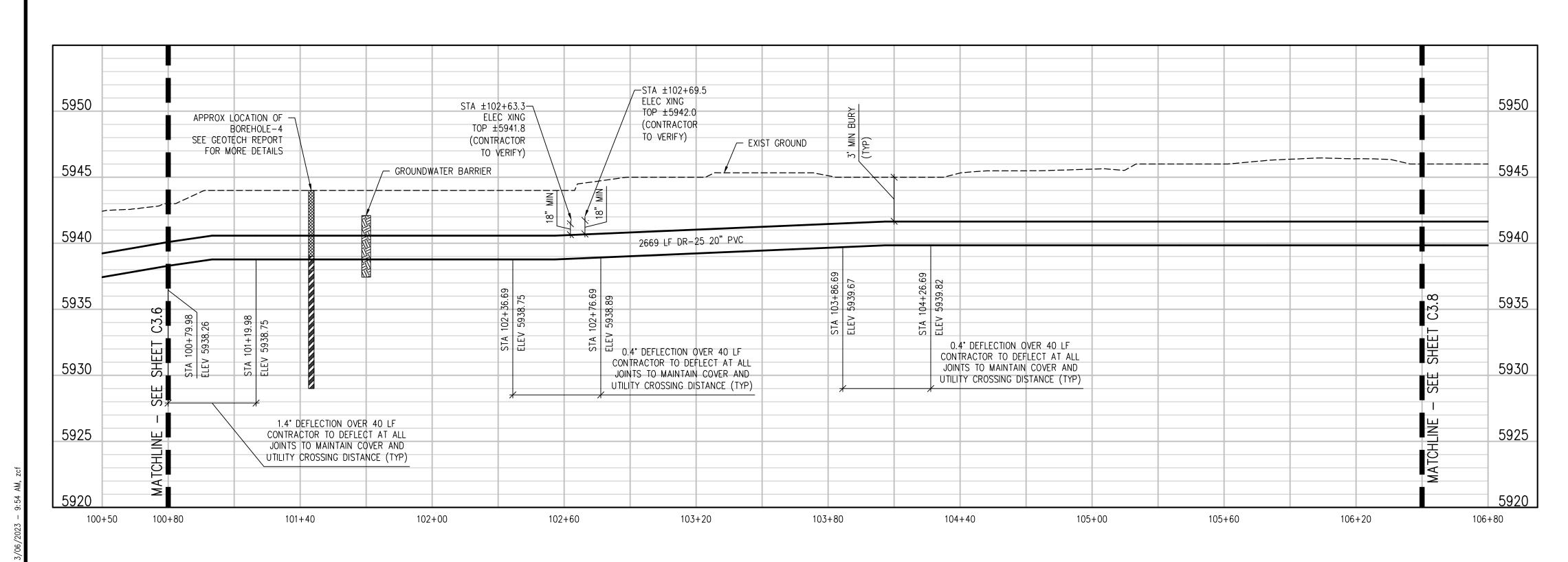
REVIS

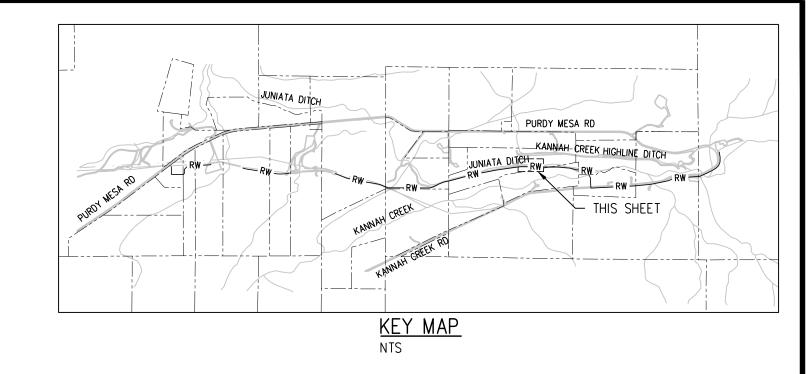


Grand Junction









- (32) 201 CLEARING AND GRUBBING (NATIVE VEGETATION CONSISTS OF SAGEBRUSH, CEDARS, OAK BUSHES, TREES).
- 210 RESET LANDSCAPE GROUND COVER. CONTRACTOR SHALL REMOVE GROUND COVER AND ANY UNDERLYING WEED BARRIER AS NEEDED AND STOCKPILE MATERIALS. CONTRACTOR SHALL RESET THESE MATERIALS AND PROVIDE ADDITIONAL MATERIALS AS NEEDED TO RESTORE LANDSCAPING.
- (400) 102.7/108.2 WATER MAIN PIPE (C-900 DR-25 PVC) (SIZE AS SHOWN). INCLUDES TYPE A BEDDING AND HAUNCHING MATERIAL AND BACKFILL OF TRENCH WITH NATIVE MATERIALS MEETING 103.16 EARTH BACKFILL MATERIAL.
- (427) DEFLECT PIPE AS SHOWN.
- 103 GROUNDWATER BARRIER (INCIDENTAL TO WATER LINE INSTALLATION PAY ITEM)
- 671) 304 WASHED ROCK SURFACE COURSE FOR GRAVEL DRIVEWAYS. MATCH EXISTING TYPE. THICKNESS IS 2" MIN. AND 3" MAX.
- (826) PROTECT EXISTING UTILITY LINE IN PLACE.

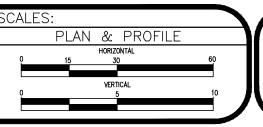
NOTI

- CONTRACTOR TO COORDINATE WITH PROPERTY OWNER AND CITY PRIOR TO CONSTRUCTION FOR LOCATION OF ANY EXISTING ABOVE OR BELOW GROUND PRIVATELY OWNED FEATURES WITHIN THE EASEMENT THAT REQUIRES PROTECTION. FEATURES SHALL BE IDENTIFIED IN THE FIELD AND MARKED ON THE PLANS.
- 2) CONTRACTOR TO COORDINATE WITH PROPERTY OWNER AND CITY PRIOR TO CONSTRUCTION FOR RELOCATION OF EXISTING ABOVE GROUND FEATURES THAT ARE IN CONFLICT WITH THE NEW CONSTRUCTION WITHIN THE EASEMENT AREA
- 3) TURN BELLS TO POINT UPHILL ON SLOPES GREATER THAN 15%


DESCRIPTION

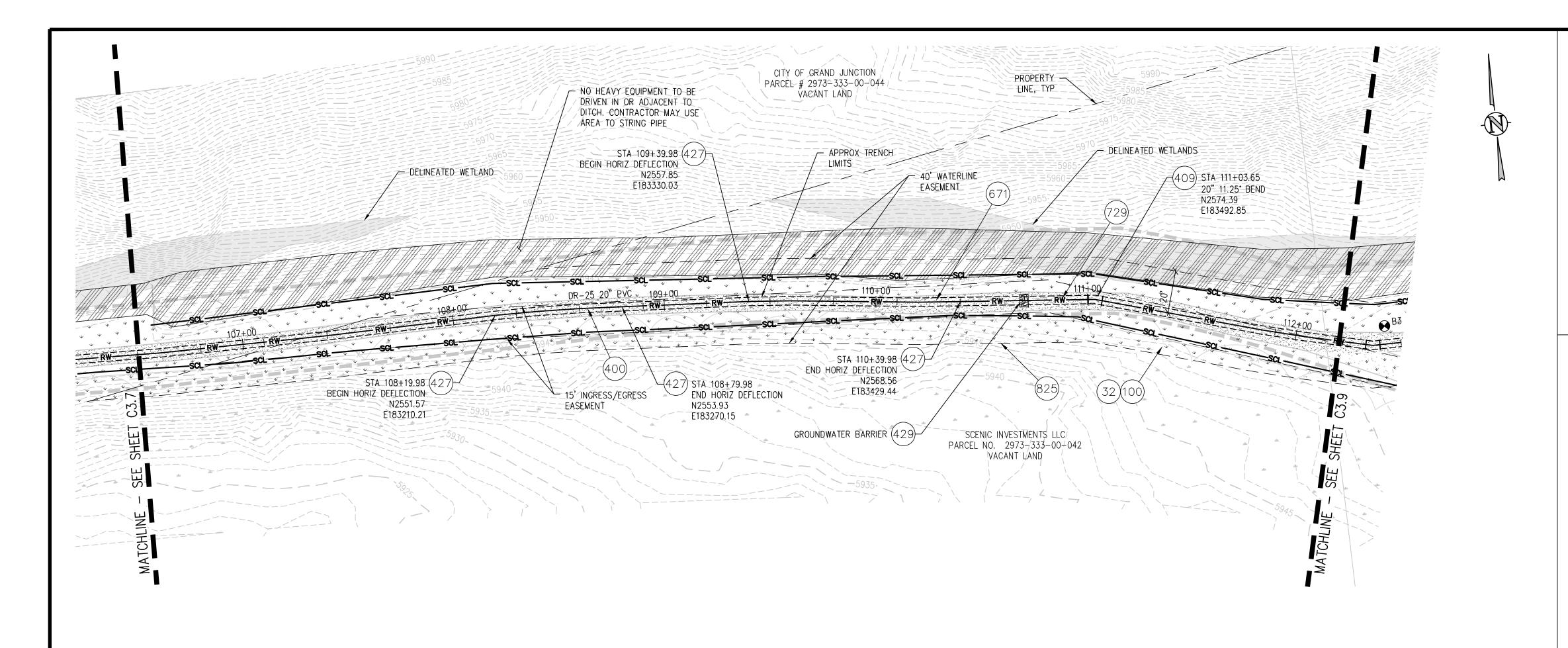
REVISION A

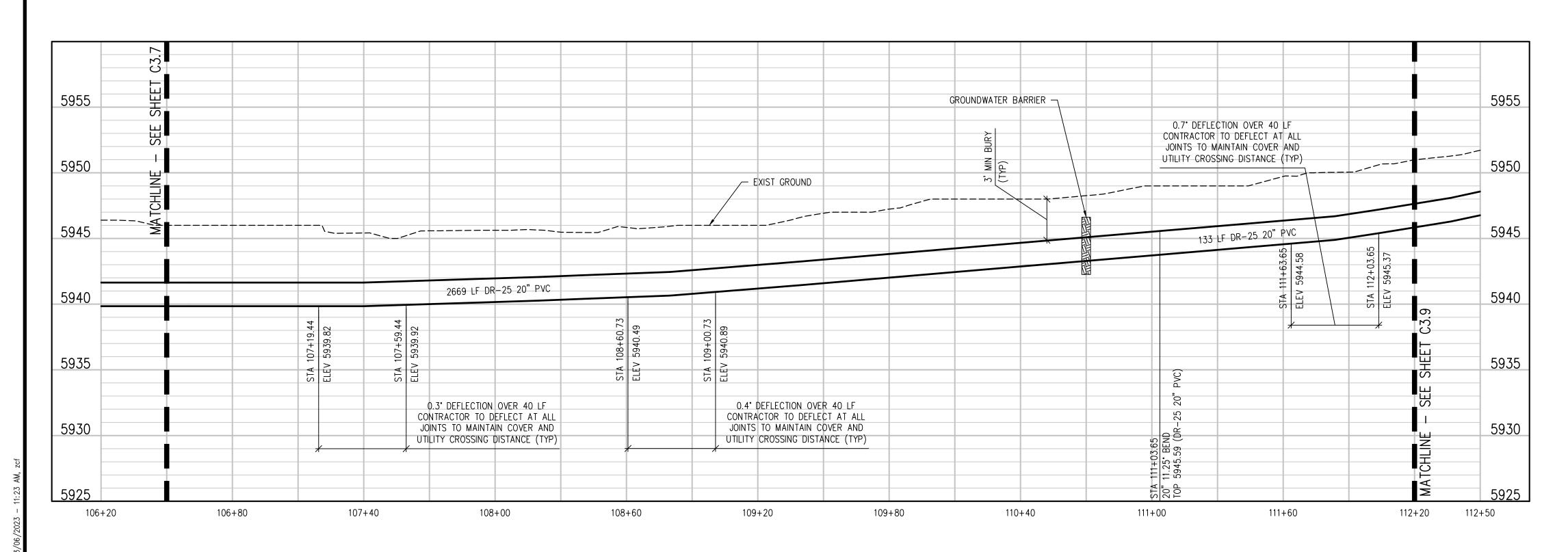
REVIS

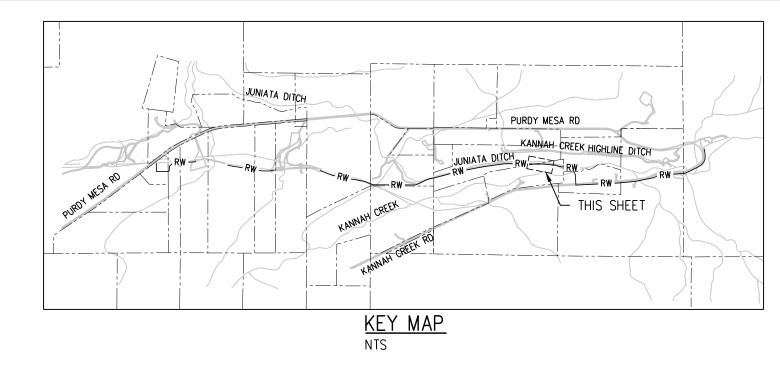


Grand Junction









- (32) 201 CLEARING AND GRUBBING (NATIVE VEGETATION CONSISTS OF SAGEBRUSH, CEDARS, OAK BUSHES, TREES).
- (100) 210 RESET LANDSCAPE GROUND COVER. CONTRACTOR SHALL REMOVE GROUND COVER AND ANY UNDERLYING WEED BARRIER AS NEEDED AND STOCKPILE MATERIALS. CONTRACTOR SHALL RESET THESE MATERIALS AND PROVIDE ADDITIONAL MATERIALS AS NEEDED TO RESTORE LANDSCAPING.
- 102.7/108.2 WATER MAIN PIPE (C-900 DR-25 PVC) (SIZE AS SHOWN). INCLUDES TYPE A BEDDING AND HAUNCHING MATERIAL AND BACKFILL OF TRENCH WITH NATIVE MATERIALS MEETING 103.16 EARTH BACKFILL MATERIAL.
- (409) 102.8/108.3 ELBOW (SIZE AND ANGLE AS SHOWN)
- (427) DEFLECT PIPE AS SHOWN.
- (429) 103 GROUNDWATER BARRIER (INCIDENTAL TO WATER LINE INSTALLATION PAY
- 671) 304 WASHED ROCK SURFACE COURSE FOR GRAVEL DRIVEWAYS. MATCH EXISTING TYPE. THICKNESS IS 2" MIN. AND 3" MAX.
- (729) 207 WETLAND TOPSOIL REMOVAL AND STOCKPILE (CONTRACTOR SHALL SALVAGE WETLAND TOPSOIL FROM LIMITS SHOWN ON THE PLAN AND PLACE IN STOCKPILES OR WINDROWS TO BE REUSED FOR SURFACE RESTORATION)
- CONTRACTOR IS RESPONSIBLE FOR REPAIR COSTS ASSOCIATED WITH ANY/ALL DAMAGE TO PRIVATE PROPERTY BEHIND ROW LINE OR EASEMENT LIMITS.

NOTES:

- 1) CONTRACTOR TO COORDINATE WITH PROPERTY OWNER AND CITY PRIOR TO CONSTRUCTION FOR LOCATION OF ANY EXISTING ABOVE OR BELOW GROUND PRIVATELY OWNED FEATURES WITHIN THE EASEMENT THAT REQUIRES PROTECTION. FEATURES SHALL BE IDENTIFIED IN THE FIELD AND MARKED ON THE PLANS.
- 2) CONTRACTOR TO COORDINATE WITH PROPERTY OWNER AND CITY PRIOR TO CONSTRUCTION FOR RELOCATION OF EXISTING ABOVE GROUND FEATURES THAT ARE IN CONFLICT WITH THE NEW CONSTRUCTION WITHIN THE EASEMENT AREA
- 3) TURN BELLS TO POINT UPHILL ON SLOPES GREATER THAN 15%

DESCRIPTION

REVISION A

REVIS


PLAN & PROFILE

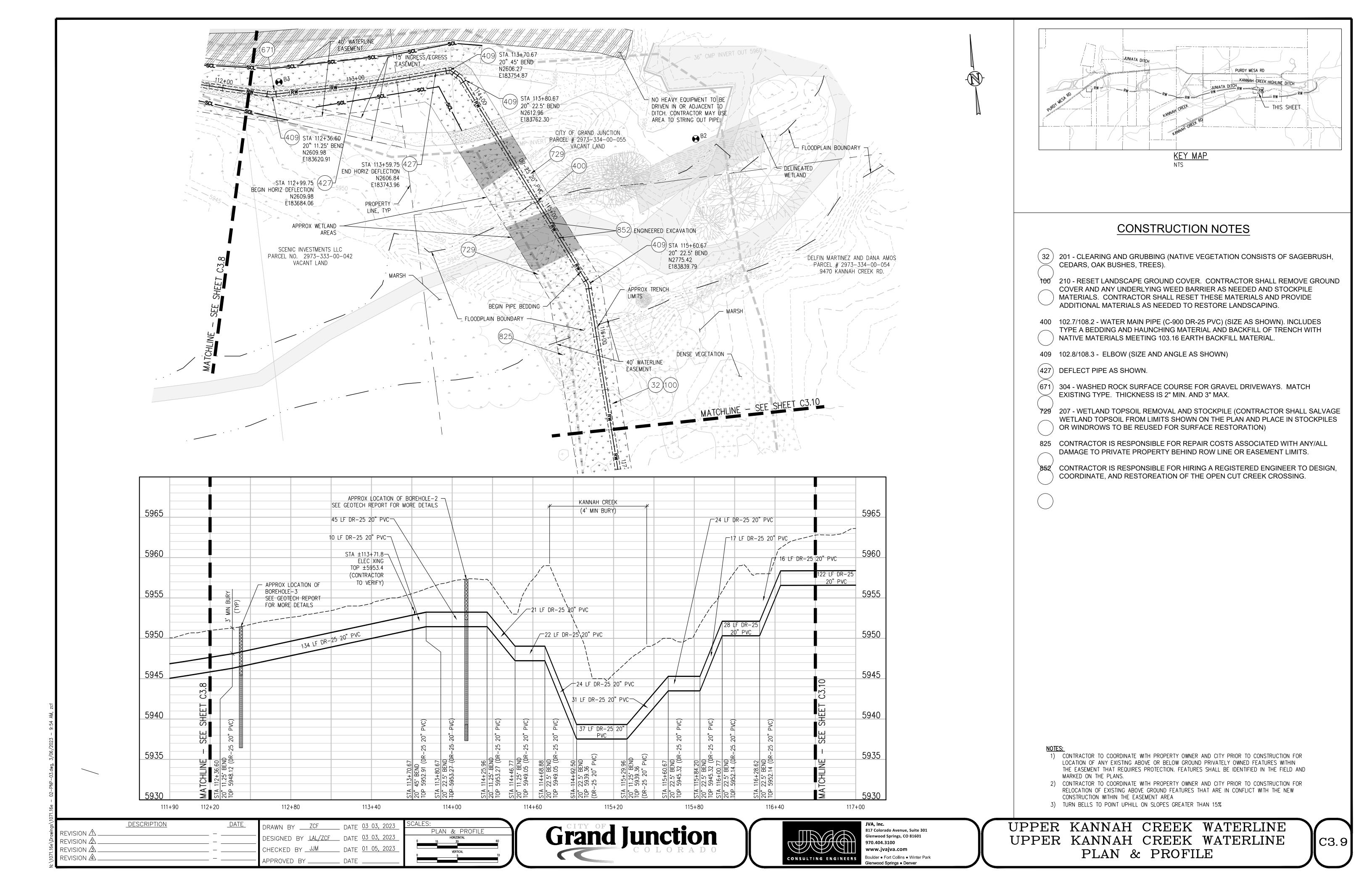
O 15 30 60

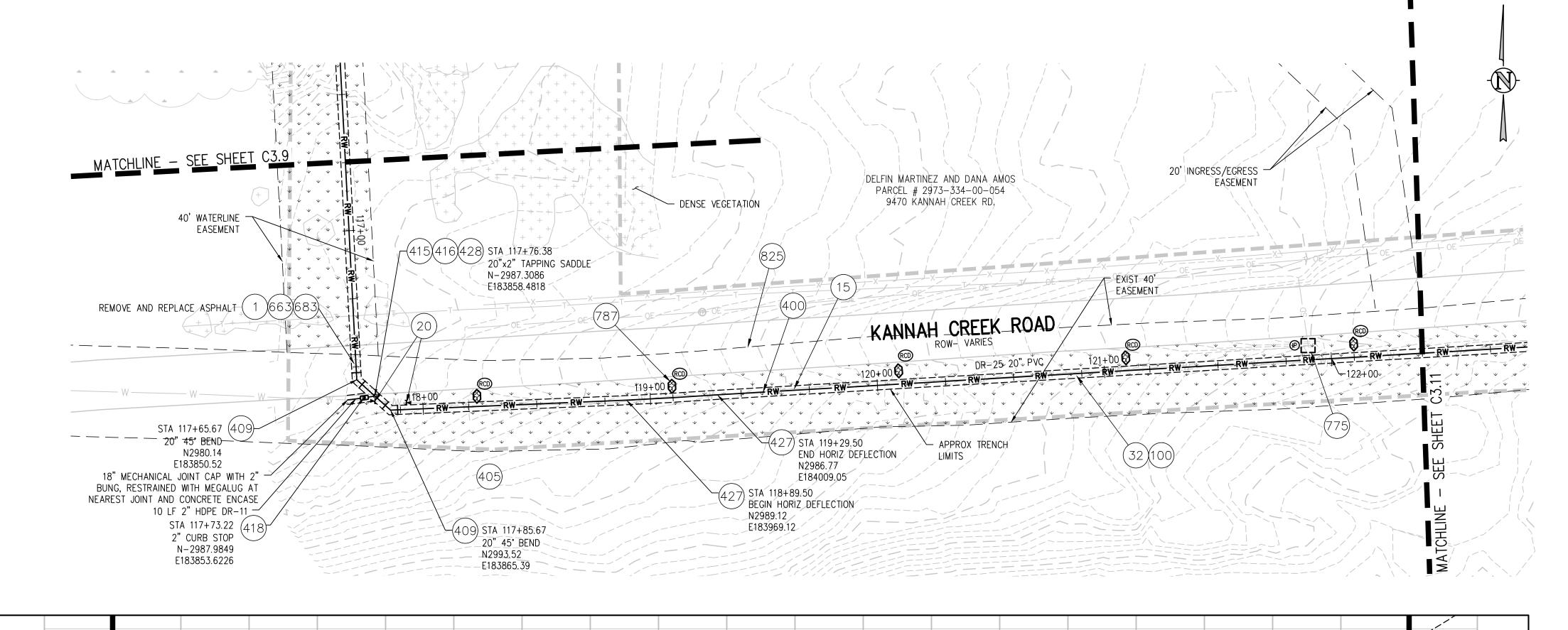
VERTICAL

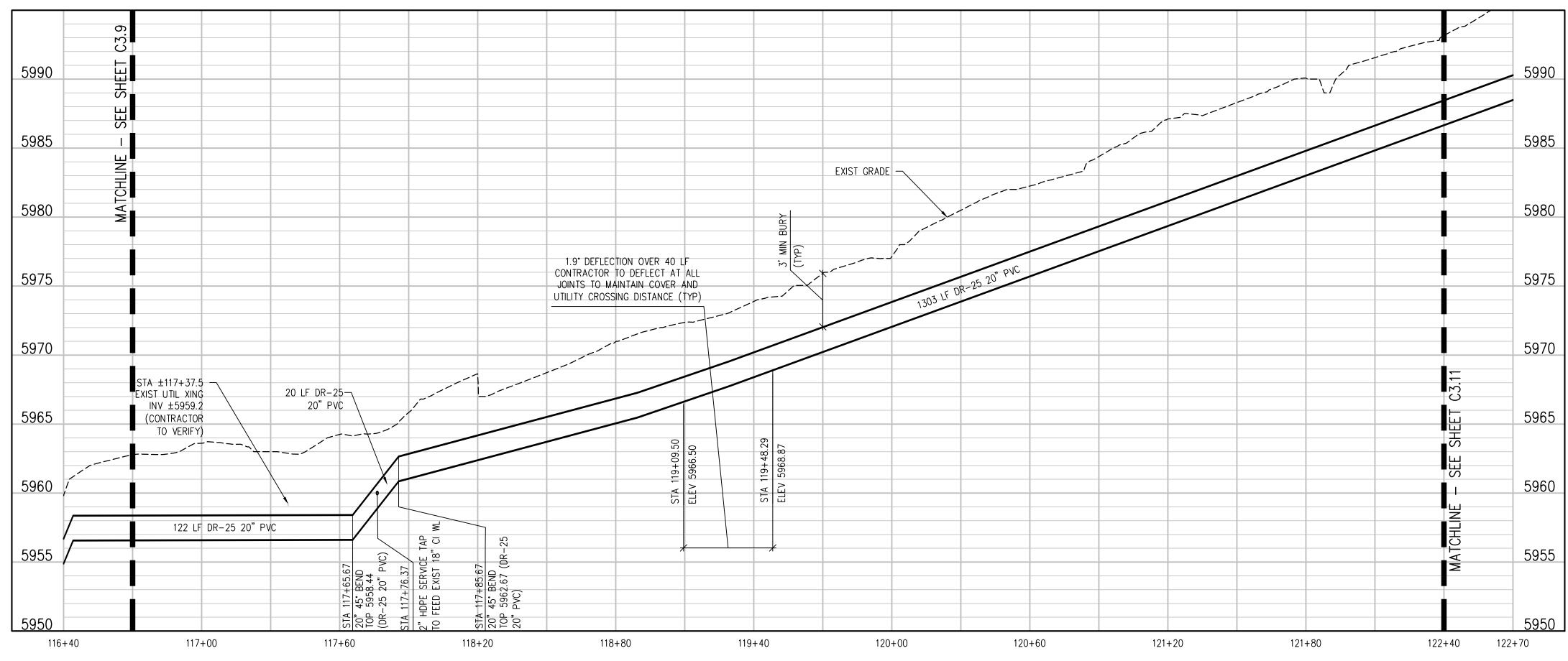
O 5 10

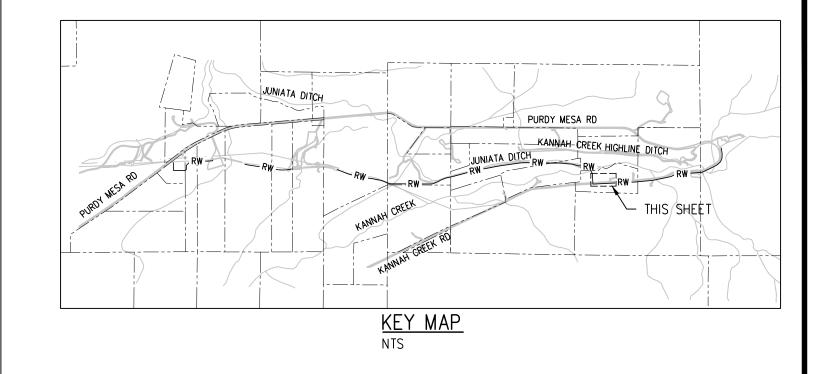
Grand Junction











- 1) 202 REMOVAL OF ASPHALT MAT. CUT AND REMOVE ASPHALT AS SHOWN. (INDICATED BY DOT HATCH PATTERN)
- 15) 202 REMOVAL OF PIPE AS SHOWN.
- (20) 202 ABANDON PIPE. ABANDON BY PLUGGING REMAINING ENDS WITH CONCRETE.
- 201 CLEARING AND GRUBBING (NATIVE VEGETATION CONSISTS OF SAGEBRUSH CEDARS, OAK BUSHES, TREES).
- (100) 210 RESET LANDSCAPE GROUND COVER. CONTRACTOR SHALL REMOVE GROUND COVER AND ANY UNDERLYING WEED BARRIER AS NEEDED AND STOCKPILE MATERIALS. CONTRACTOR SHALL RESET THESE MATERIALS AND PROVIDE ADDITIONAL MATERIALS AS NEEDED TO RESTORE LANDSCAPING.
- (102) 210 RESET FENCE. (HEIGHT AND MATERIAL AS SHOW ON PLAN)
- (400) 102.7/108.2 WATER MAIN PIPE (C-900 DR-25 PVC) (SIZE AS SHOWN). INCLUDES TYPE A BEDDING AND HAUNCHING MATERIAL AND BACKFILL OF TRENCH WITH NATIVE MATERIALS MEETING 103.16 EARTH BACKFILL MATERIAL.
- (405) 102.8G/102.8H/108.3 AIR VALVE AND VAULT (SIZE AS SHOWN)
- (409) 102.8/108.3 ELBOW (SIZE AND ANGLE AS SHOWN)
- (415) 102.8K/108.4 TAPPING SADDLE (SIZE AS SHOWN ON PLAN)
- (416) 102.8J/108.4 CORPORATION STOP (SIZE AS SHOWN ON PLAN)
- (418) 102.8/108.4 CURB STOP (SIZE AS SHOWN ON PLAN)
- (427) DEFLECT PIPE AS SHOWN.
- 428) 102.7/108.3 WATER MAIN (HDPE DR-11) (SIZE AS SHOWN) INCLUDES TYPE A BEDDING AND HAUNCHING MATERIAL AND BACKFILL OF TRENCH WITH NATIVE MATERIALS MEETING 103.16 EARTH BACKFILL MATERIAL
- (663) 304 AGGREGATE BASE COURSE (CLASS 6) (6" THICK)
- (683) 401.08 HOT BITUMINOUS PAVEMENT (PATCHING) (6" THICK) (GRADING SX, BINDER GRADE PG 64-22) (THREE 2" LIFTS)
- (775) 208 STORM DRAIN INLET PROTECTION (EROSION CONTROL LOG) (AS SHOWN AND PER DETAIL)
- (787) 208 ROCK CHECK DAM
- CONTRACTOR IS RESPONSIBLE FOR REPAIR COSTS ASSOCIATED WITH ANY/ALL DAMAGE TO PRIVATE PROPERTY BEHIND ROW LINE OR EASEMENT LIMITS.
- (826) PROTECT EXISTING UTILITY LINE IN PLACE.

NOTES:

- 1) CONTRACTOR TO COORDINATE WITH PROPERTY OWNER AND CITY PRIOR TO CONSTRUCTION FOR LOCATION OF ANY EXISTING ABOVE OR BELOW GROUND PRIVATELY OWNED FEATURES WITHIN THE EASEMENT THAT REQUIRES PROTECTION. FEATURES SHALL BE IDENTIFIED IN THE FIELD AND MARKED ON THE PLANS.
- 2) CONTRACTOR TO COORDINATE WITH PROPERTY OWNER AND CITY PRIOR TO CONSTRUCTION FOR RELOCATION OF EXISTING ABOVE GROUND FEATURES THAT ARE IN CONFLICT WITH THE NEW CONSTRUCTION WITHIN THE EASEMENT AREA
- 3) TURN BELLS TO POINT UPHILL ON SLOPES GREATER THAN 15%

DESCRIPTION

REVISION A

REVIS

PLAN & PROFILE


PLAN & PROFILE

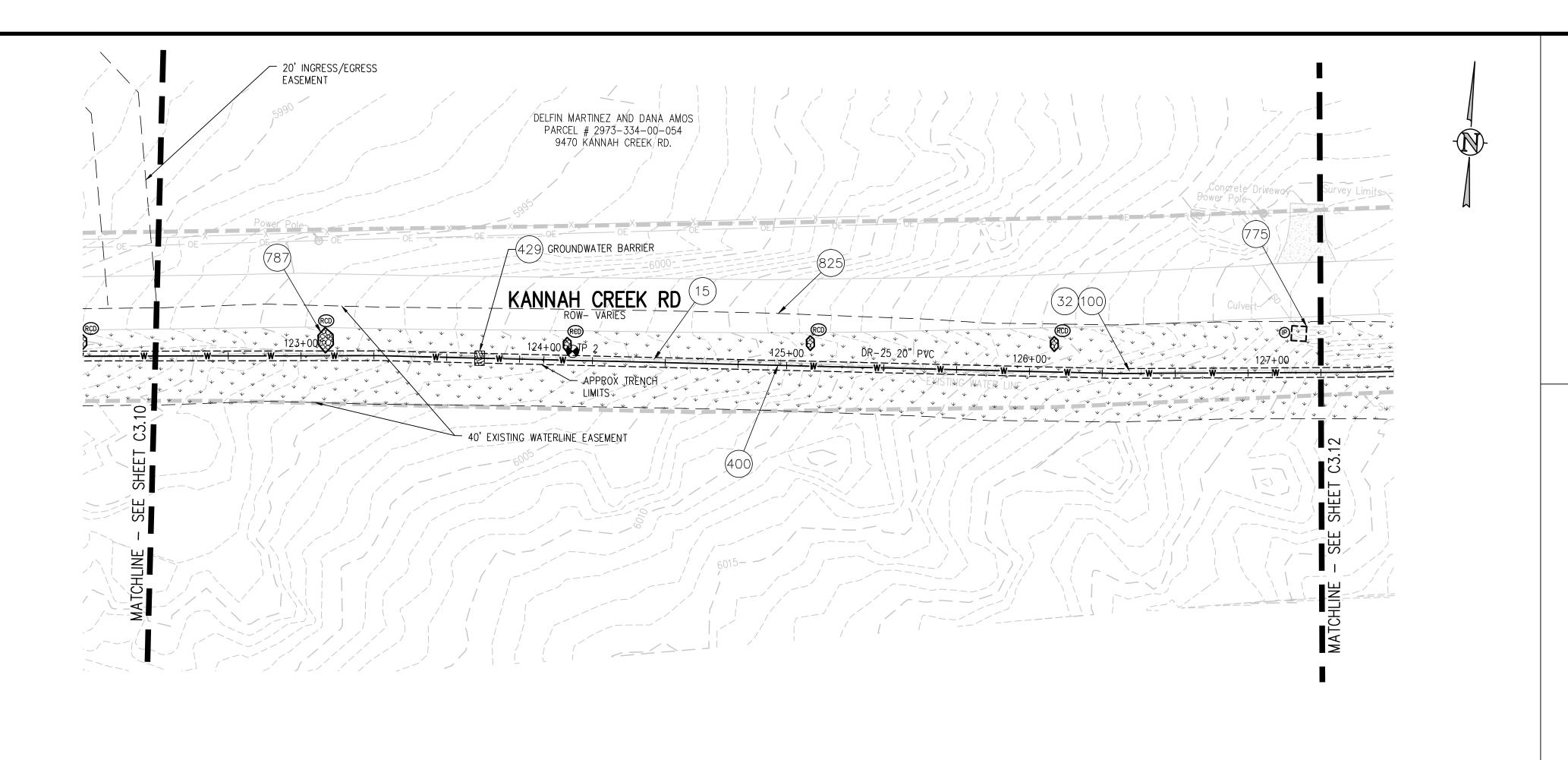
O 15 30 60

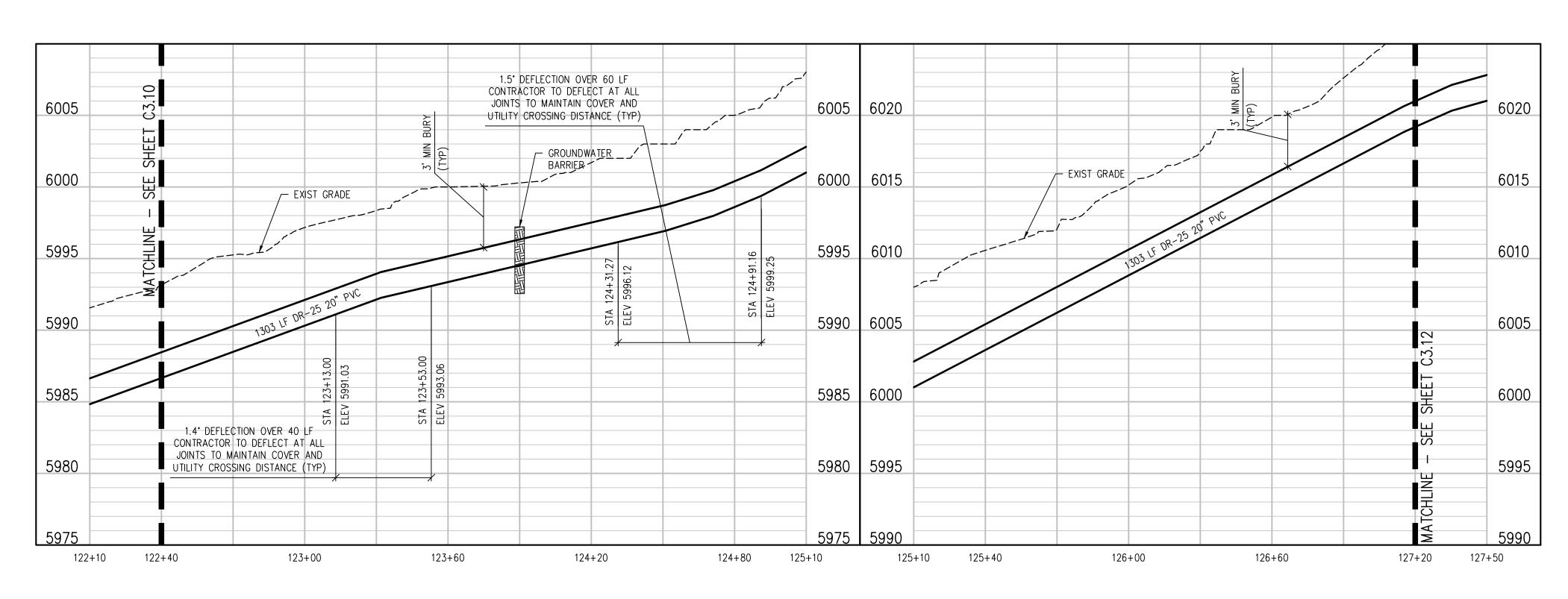
VERTICAL

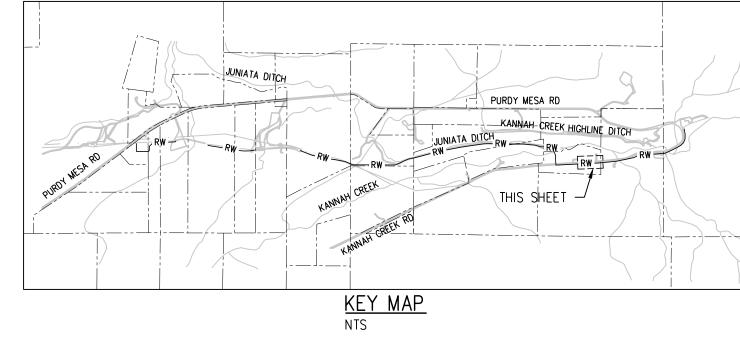
O 5 10

Grand Junction









- 15) 202 REMOVAL OF PIPE AS SHOWN.
- (32) 201 CLEARING AND GRUBBING (NATIVE VEGETATION CONSISTS OF SAGEBRUSH, CEDARS, OAK BUSHES, TREES).
- 210 RESET LANDSCAPE GROUND COVER. CONTRACTOR SHALL REMOVE GROUND COVER AND ANY UNDERLYING WEED BARRIER AS NEEDED AND STOCKPILE MATERIALS. CONTRACTOR SHALL RESET THESE MATERIALS AND PROVIDE ADDITIONAL MATERIALS AS NEEDED TO RESTORE LANDSCAPING.
- (400) 102.7/108.2 WATER MAIN PIPE (C-900 DR-25 PVC) (SIZE AS SHOWN). INCLUDES TYPE A BEDDING AND HAUNCHING MATERIAL AND BACKFILL OF TRENCH WITH NATIVE MATERIALS MEETING 103.16 EARTH BACKFILL MATERIAL.
- (429) 103 GROUNDWATER BARRIER (INCIDENTAL TO WATER LINE INSTALLATION PAY ITEM)
- 208 STORM DRAIN INLET PROTECTION (EROSION CONTROL LOG) (AS SHOWN AND PER DETAIL)
- (787) 208 ROCK CHECK DAM
- (825) CONTRACTOR IS RESPONSIBLE FOR REPAIR COSTS ASSOCIATED WITH ANY/ALL DAMAGE TO PRIVATE PROPERTY BEHIND ROW LINE OR EASEMENT LIMITS.

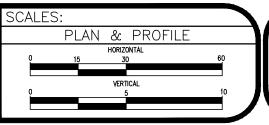
NOTES:

- CONTRACTOR TO COORDINATE WITH PROPERTY OWNER AND CITY PRIOR TO CONSTRUCTION FOR LOCATION OF ANY EXISTING ABOVE OR BELOW GROUND PRIVATELY OWNED FEATURES WITHIN THE EASEMENT THAT REQUIRES PROTECTION. FEATURES SHALL BE IDENTIFIED IN THE FIELD AND MARKED ON THE PLANS.
- 2) CONTRACTOR TO COORDINATE WITH PROPERTY OWNER AND CITY PRIOR TO CONSTRUCTION FOR RELOCATION OF EXISTING ABOVE GROUND FEATURES THAT ARE IN CONFLICT WITH THE NEW CONSTRUCTION WITHIN THE EASEMENT AREA
- 3) TURN BELLS TO POINT UPHILL ON SLOPES GREATER THAN 15%


DESCRIPTION

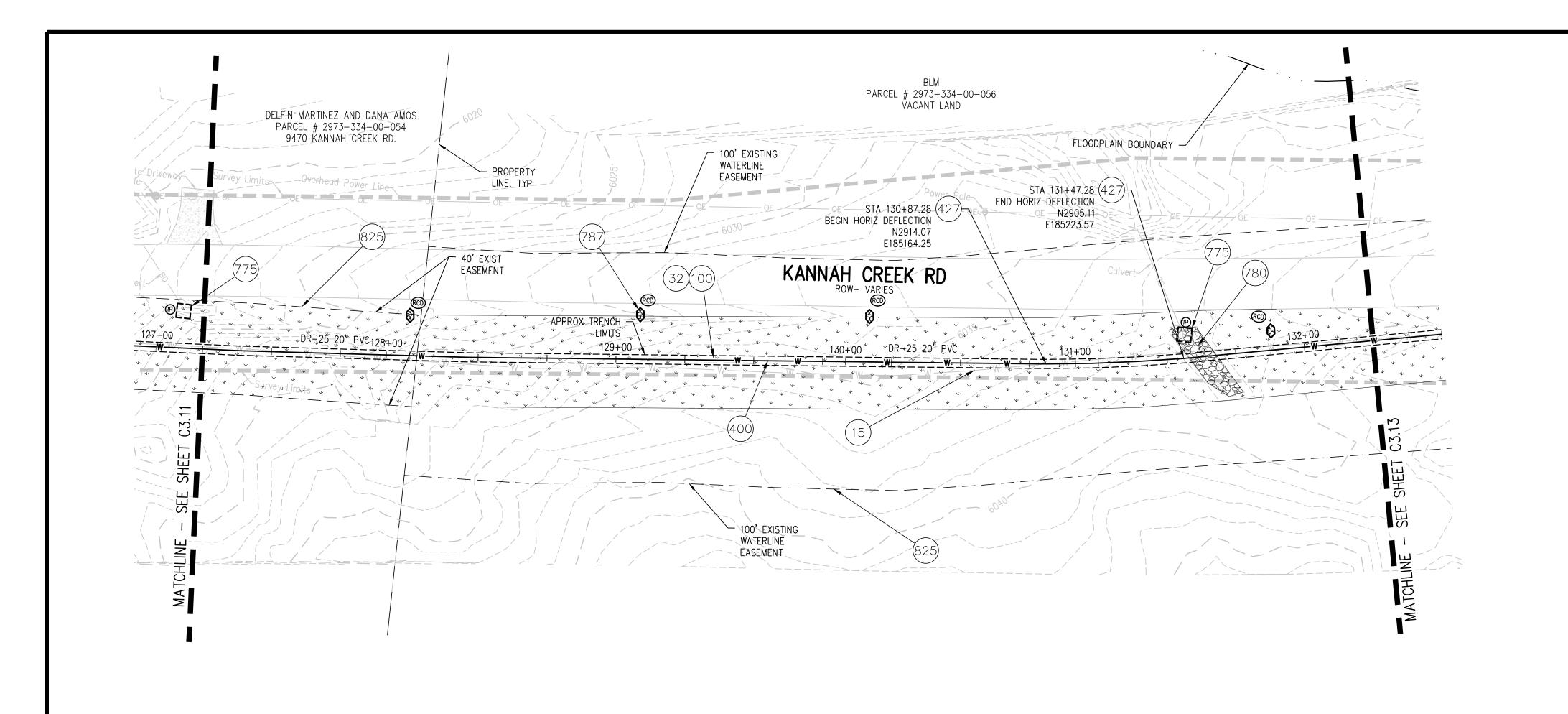
REVISION A

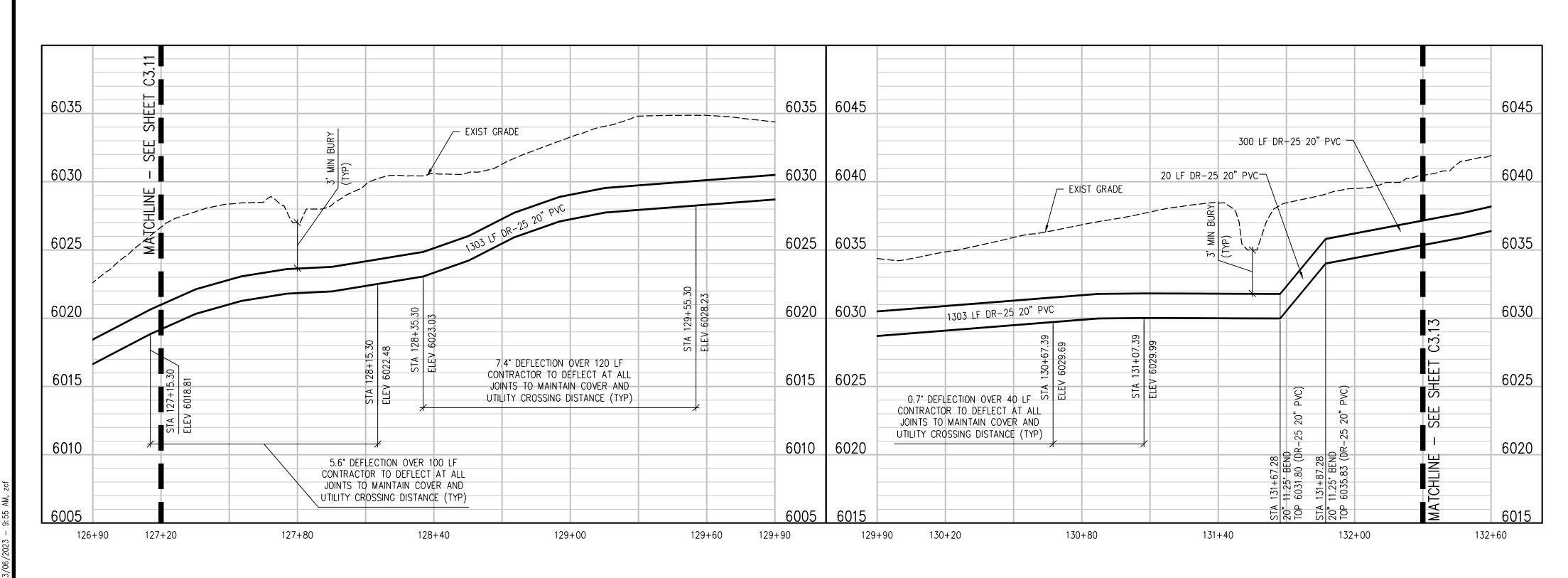
REVIS

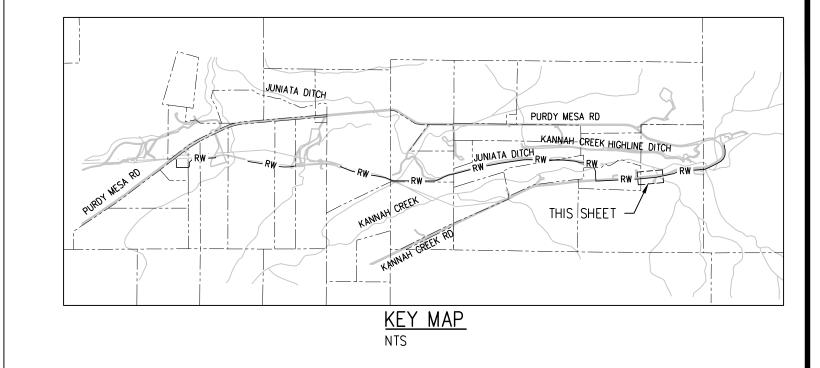


Grand Junction









- 15) 202 REMOVAL OF PIPE AS SHOWN.
- (32) 201 CLEARING AND GRUBBING (NATIVE VEGETATION CONSISTS OF SAGEBRUSH CEDARS, OAK BUSHES, TREES).
- 210 RESET LANDSCAPE GROUND COVER. CONTRACTOR SHALL REMOVE GROUND COVER AND ANY UNDERLYING WEED BARRIER AS NEEDED AND STOCKPILE MATERIALS. CONTRACTOR SHALL RESET THESE MATERIALS AND PROVIDE ADDITIONAL MATERIALS AS NEEDED TO RESTORE LANDSCAPING.
- 102.7/108.2 WATER MAIN PIPE (C-900 DR-25 PVC) (SIZE AS SHOWN). INCLUDES TYPE A BEDDING AND HAUNCHING MATERIAL AND BACKFILL OF TRENCH WITH NATIVE MATERIALS MEETING 103.16 EARTH BACKFILL MATERIAL.
- (427) DEFLECT PIPE AS SHOWN.
- 208 STORM DRAIN INLET PROTECTION (EROSION CONTROL LOG) (AS SHOWN AND PER DETAIL)
- (780) 208 RIP-RAP STORM DRAIN CULVERT (TYPE d50 = 18")
- (787) 208 ROCK CHECK DAM
- (825) CONTRACTOR IS RESPONSIBLE FOR REPAIR COSTS ASSOCIATED WITH ANY/ALL DAMAGE TO PRIVATE PROPERTY BEHIND ROW LINE OR EASEMENT LIMITS.

NOTES:

- 1) CONTRACTOR TO COORDINATE WITH PROPERTY OWNER AND CITY PRIOR TO CONSTRUCTION FOR LOCATION OF ANY EXISTING ABOVE OR BELOW GROUND PRIVATELY OWNED FEATURES WITHIN THE EASEMENT THAT REQUIRES PROTECTION. FEATURES SHALL BE IDENTIFIED IN THE FIELD AND MARKED ON THE PLANS.
- 2) CONTRACTOR TO COORDINATE WITH PROPERTY OWNER AND CITY PRIOR TO CONSTRUCTION FOR RELOCATION OF EXISTING ABOVE GROUND FEATURES THAT ARE IN CONFLICT WITH THE NEW CONSTRUCTION WITHIN THE EASEMENT AREA
- 3) TURN BELLS TO POINT UPHILL ON SLOPES GREATER THAN 15%

DESCRIPTION

REVISION A

REVIS

PLAN & PROFILE

PLAN & PROFILE


HORIZONTAL

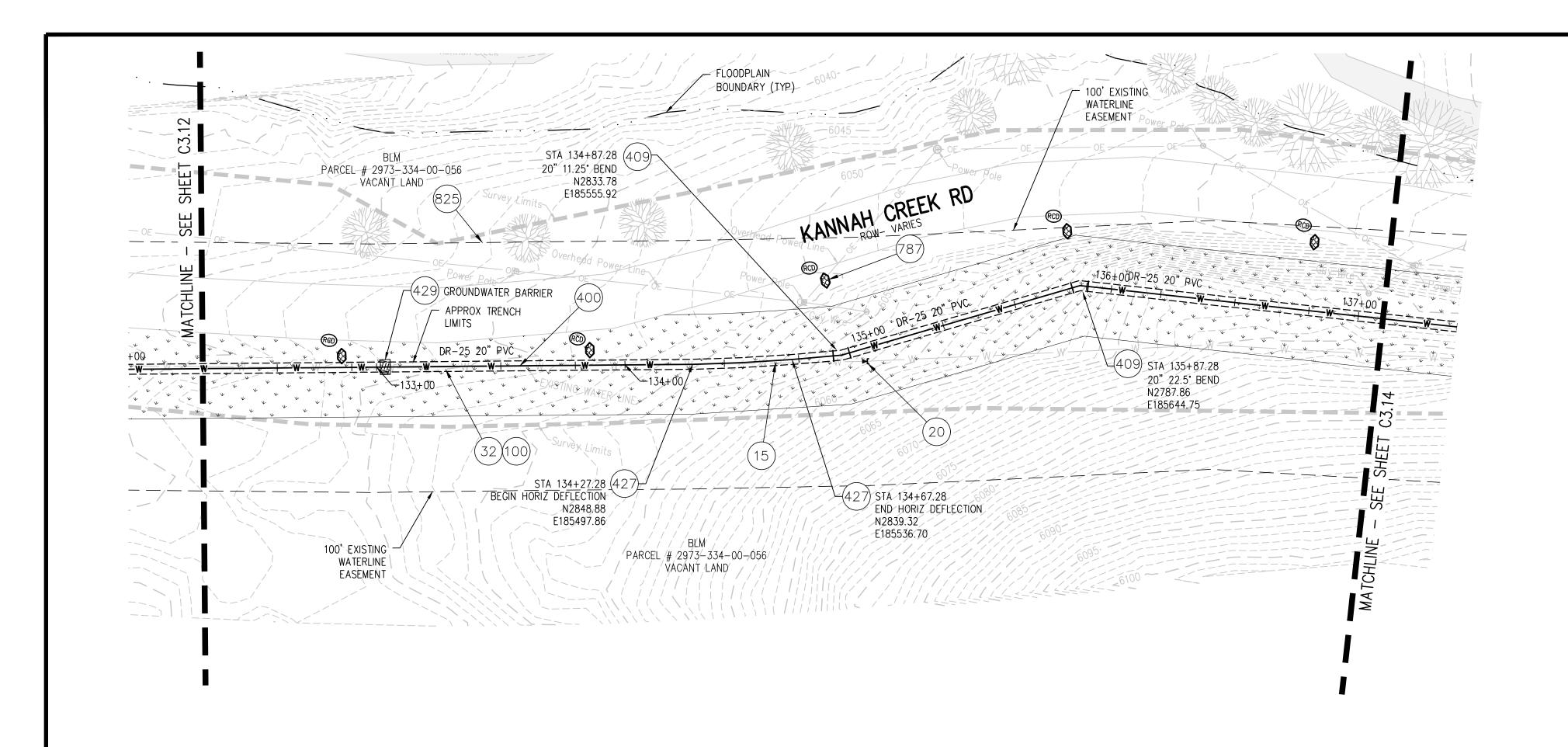
VERTICAL

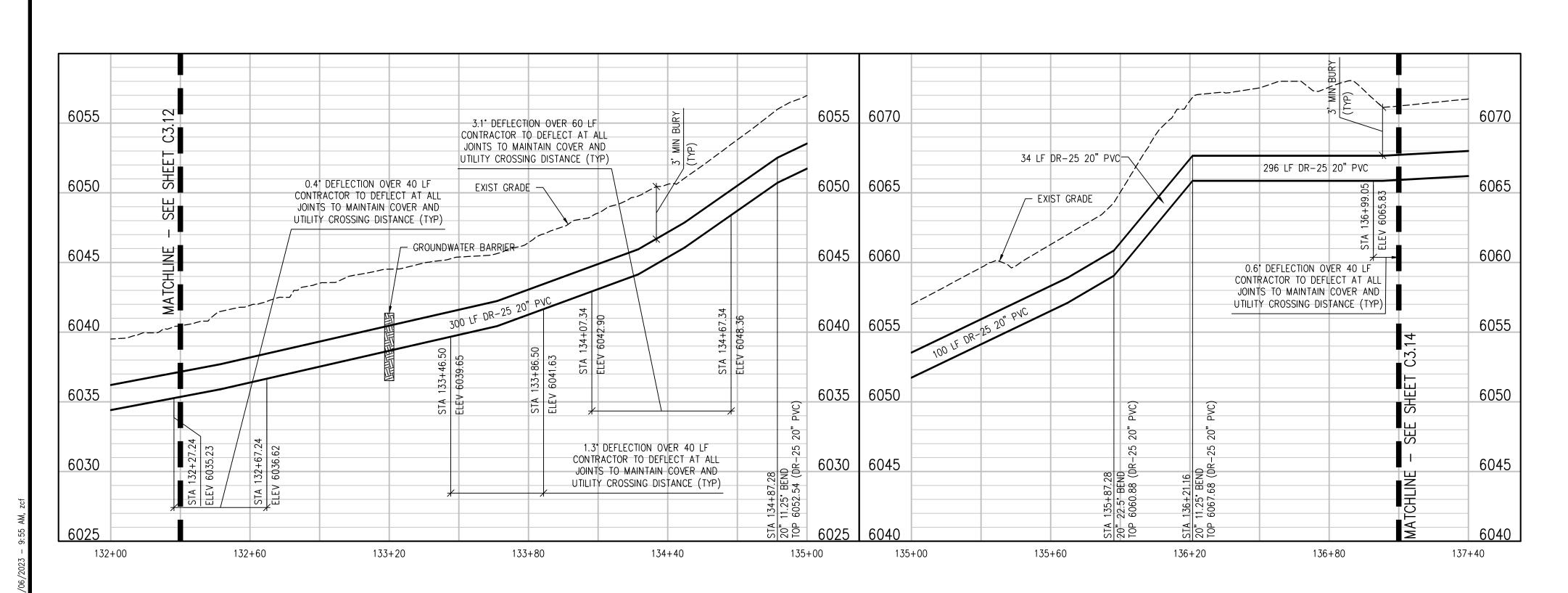
5

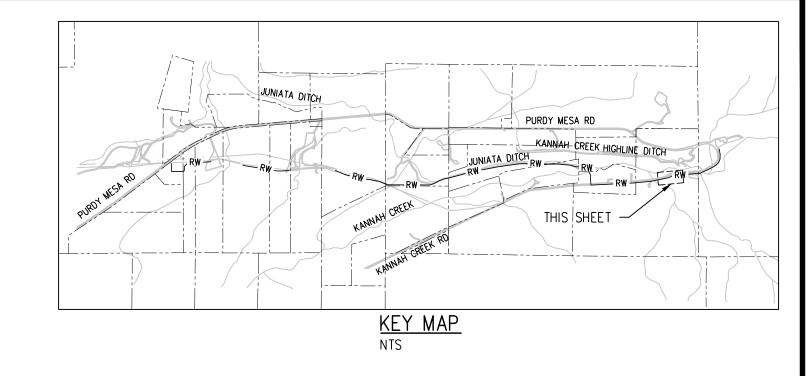
10

Grand Junction









- 15) 202 REMOVAL OF PIPE AS SHOWN.
- 20 202 ABANDON PIPE. ABANDON BY PLUGGING REMAINING ENDS WITH CONCRETE.
- 201 CLEARING AND GRUBBING (NATIVE VEGETATION CONSISTS OF SAGEBRUSH CEDARS, OAK BUSHES, TREES).
- 210 RESET LANDSCAPE GROUND COVER. CONTRACTOR SHALL REMOVE GROUND COVER AND ANY UNDERLYING WEED BARRIER AS NEEDED AND STOCKPILE MATERIALS. CONTRACTOR SHALL RESET THESE MATERIALS AND PROVIDE ADDITIONAL MATERIALS AS NEEDED TO RESTORE LANDSCAPING.
- 102.7/108.2 WATER MAIN PIPE (C-900 DR-25 PVC) (SIZE AS SHOWN). INCLUDES TYPE A BEDDING AND HAUNCHING MATERIAL AND BACKFILL OF TRENCH WITH NATIVE MATERIALS MEETING 103.16 EARTH BACKFILL MATERIAL.
- (409) 102.8/108.3 ELBOW (SIZE AND ANGLE AS SHOWN)
- (427) DEFLECT PIPE AS SHOWN.
- (429) 103 GROUNDWATER BARRIER (INCIDENTAL TO WATER LINE INSTALLATION PAY ITEM)
- (787) 208 ROCK CHECK DAM
- (825) CONTRACTOR IS RESPONSIBLE FOR REPAIR COSTS ASSOCIATED WITH ANY/ALL DAMAGE TO PRIVATE PROPERTY BEHIND ROW LINE OR EASEMENT LIMITS.

NOTES:


- 1) CONTRACTOR TO COORDINATE WITH PROPERTY OWNER AND CITY PRIOR TO CONSTRUCTION FOR LOCATION OF ANY EXISTING ABOVE OR BELOW GROUND PRIVATELY OWNED FEATURES WITHIN THE EASEMENT THAT REQUIRES PROTECTION. FEATURES SHALL BE IDENTIFIED IN THE FIELD AND MARKED ON THE PLANS.
- 2) CONTRACTOR TO COORDINATE WITH PROPERTY OWNER AND CITY PRIOR TO CONSTRUCTION FOR RELOCATION OF EXISTING ABOVE GROUND FEATURES THAT ARE IN CONFLICT WITH THE NEW CONSTRUCTION WITHIN THE EASEMENT AREA
- 3) TURN BELLS TO POINT UPHILL ON SLOPES GREATER THAN 15%

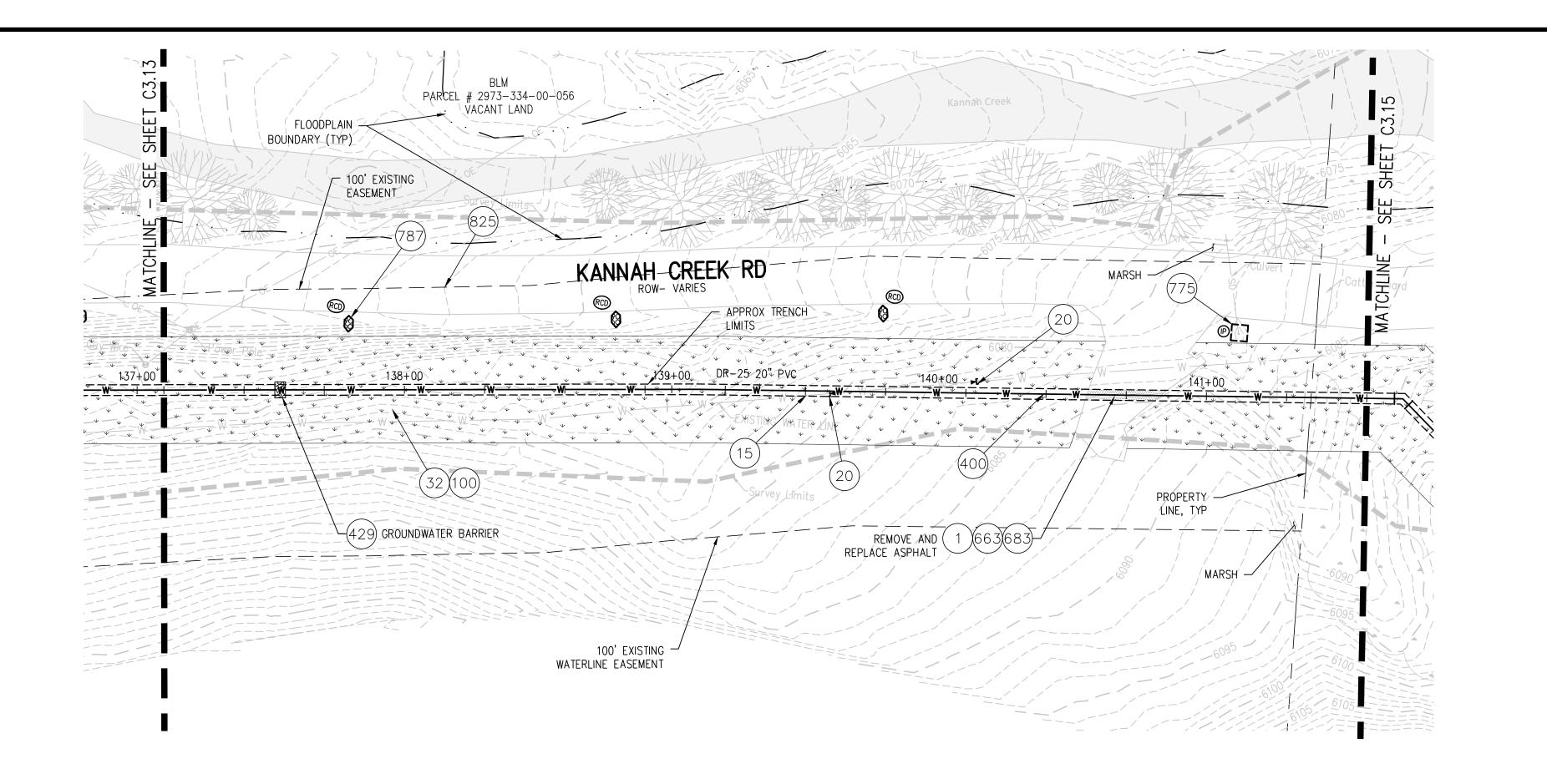
DESCRIPTION

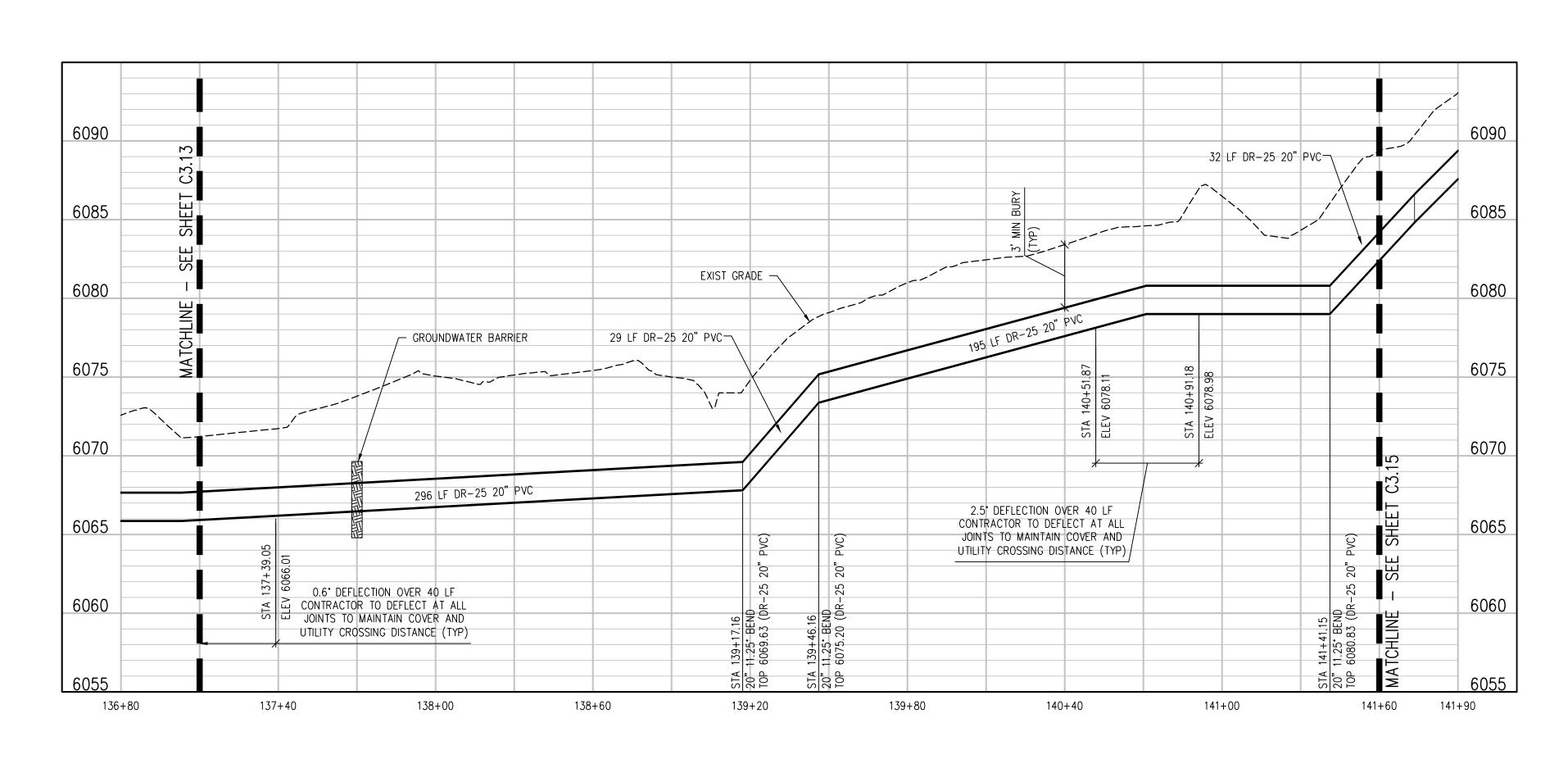
REVISION A

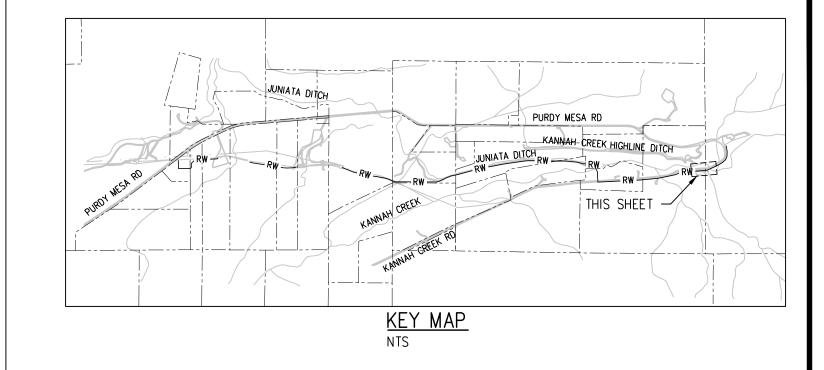
REVIS

Grand Junction









- 1) 202 REMOVAL OF ASPHALT MAT. CUT AND REMOVE ASPHALT AS SHOWN. (INDICATED BY DOT HATCH PATTERN)
- 15) 202 REMOVAL OF PIPE AS SHOWN.
- 20 202 ABANDON PIPE. ABANDON BY PLUGGING REMAINING ENDS WITH CONCRETE
- 201 CLEARING AND GRUBBING (NATIVE VEGETATION CONSISTS OF SAGEBRUSH, CEDARS, OAK BUSHES, TREES).
- 210 RESET LANDSCAPE GROUND COVER. CONTRACTOR SHALL REMOVE GROUND COVER AND ANY UNDERLYING WEED BARRIER AS NEEDED AND STOCKPILE MATERIALS. CONTRACTOR SHALL RESET THESE MATERIALS AND PROVIDE ADDITIONAL MATERIALS AS NEEDED TO RESTORE LANDSCAPING.
- (400) 102.7/108.2 WATER MAIN PIPE (C-900 PVC) (SIZE AS SHOWN). INCLUDES TYPE A BEDDING AND HAUNCHING MATERIAL AND BACKFILL OF TRENCH WITH NATIVE MATERIALS MEETING 103.16 EARTH BACKFILL MATERIAL.
- (429) 103 GROUNDWATER BARRIER (INCIDENTAL TO WATER LINE INSTALLATION PAY ITEM)
- (663) 304 AGGREGATE BASE COURSE (CLASS 6) (6" THICK)
- (683) 401.08 HOT BITUMINOUS PAVEMENT (PATCHING) (6" THICK) (GRADING SX, BINDER GRADE PG 64-22) (THREE 2" LIFTS)
- 208 STORM DRAIN INLET PROTECTION (EROSION CONTROL LOG) (AS SHOWN AND PER DETAIL)
- (787) 208 ROCK CHECK DAM
- (825) CONTRACTOR IS RESPONSIBLE FOR REPAIR COSTS ASSOCIATED WITH ANY/ALL DAMAGE TO PRIVATE PROPERTY BEHIND ROW LINE OR EASEMENT LIMITS.

NOTES:

- CONTRACTOR TO COORDINATE WITH PROPERTY OWNER AND CITY PRIOR TO CONSTRUCTION FOR LOCATION OF ANY EXISTING ABOVE OR BELOW GROUND PRIVATELY OWNED FEATURES WITHIN THE EASEMENT THAT REQUIRES PROTECTION. FEATURES SHALL BE IDENTIFIED IN THE FIELD AND MARKED ON THE PLANS.
- 2) CONTRACTOR TO COORDINATE WITH PROPERTY OWNER AND CITY PRIOR TO CONSTRUCTION FOR RELOCATION OF EXISTING ABOVE GROUND FEATURES THAT ARE IN CONFLICT WITH THE NEW CONSTRUCTION WITHIN THE EASEMENT AREA
- 3) TURN BELLS TO POINT UPHILL ON SLOPES GREATER THAN 15%

DESCRIPTION

REVISION A PROVED BY DATE O3 03, 2023

SCALES:

PLAN & PROFILE

DESIGNED BY LAL/ZCF DATE O3 03, 2023


OHECKED BY JJM DATE O1 05, 2023

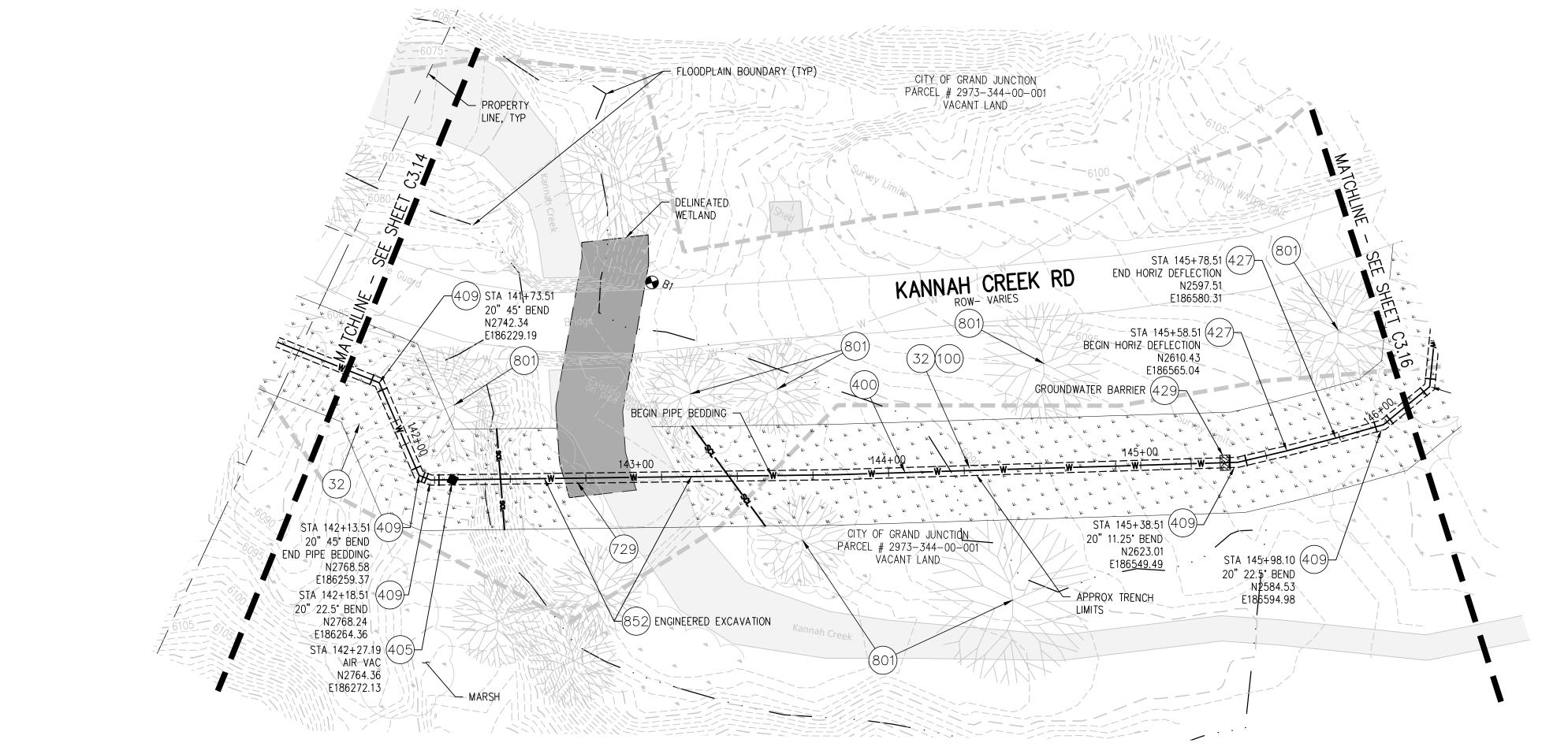
APPROVED BY DATE DATE O3 03 03, 2023

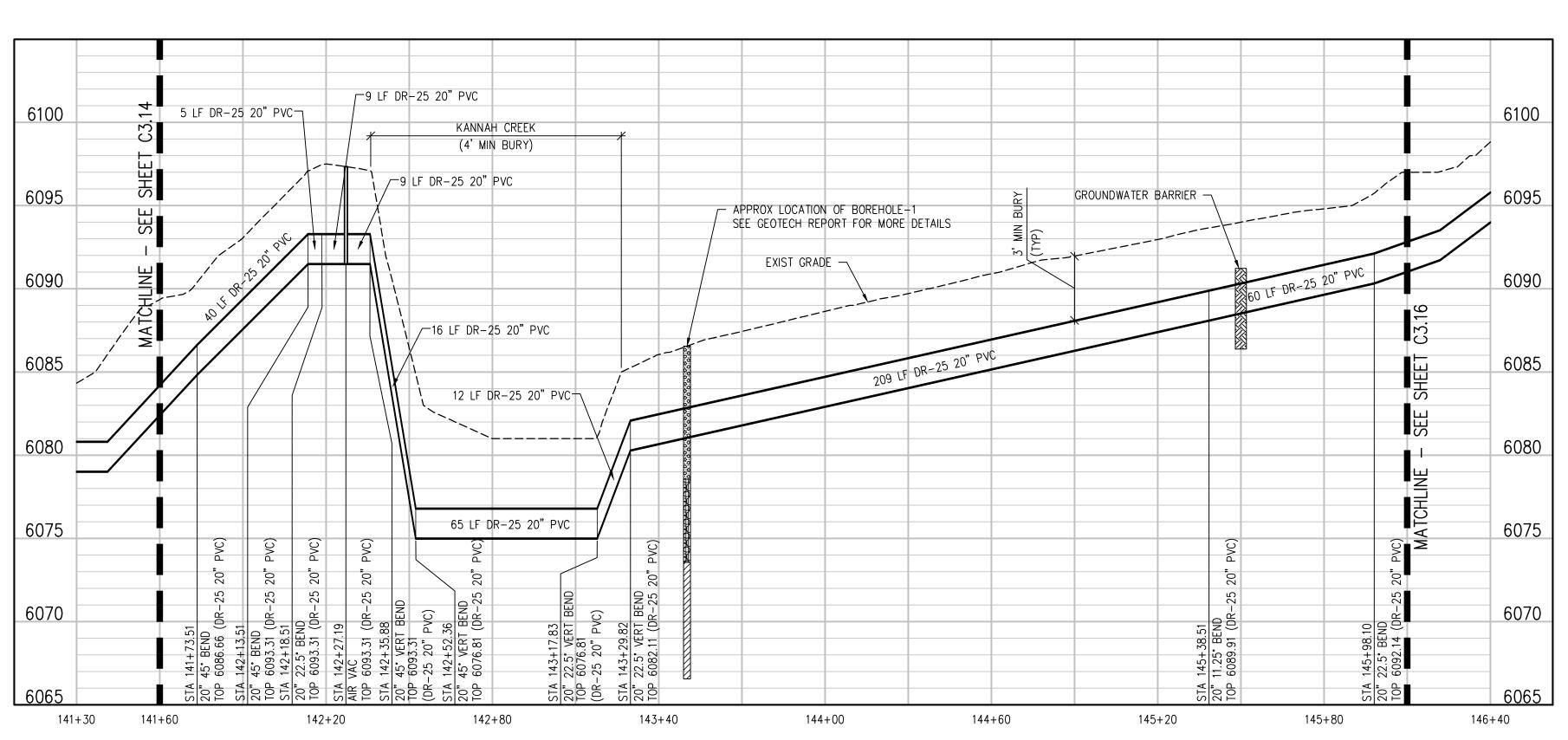
BEVISION A DATE O1 05, 2023

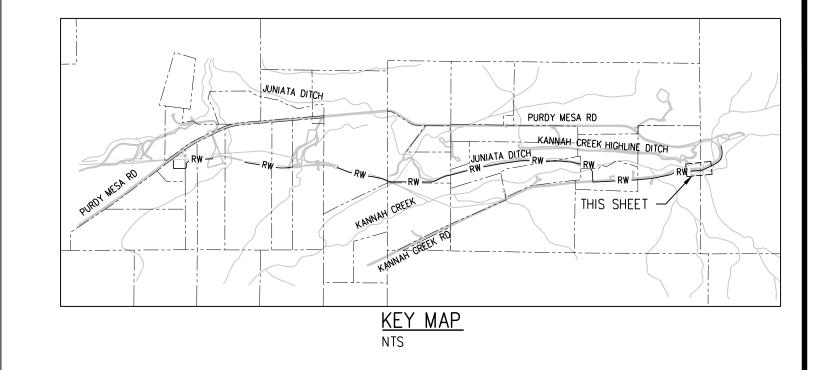
OHECKED BY DATE O1 05, 2023

Grand Junction









- 201 CLEARING AND GRUBBING (NATIVE VEGETATION CONSISTS OF SAGEBRUSH, CEDARS, OAK BUSHES, TREES).
- (100) 210 RESET LANDSCAPE GROUND COVER. CONTRACTOR SHALL REMOVE GROUND COVER AND ANY UNDERLYING WEED BARRIER AS NEEDED AND STOCKPILE MATERIALS. CONTRACTOR SHALL RESET THESE MATERIALS AND PROVIDE ADDITIONAL MATERIALS AS NEEDED TO RESTORE LANDSCAPING.
- (400) 102.7/108.2 WATER MAIN PIPE (C-900 PVC) (SIZE AS SHOWN). INCLUDES TYPE A BEDDING AND HAUNCHING MATERIAL AND BACKFILL OF TRENCH WITH NATIVE MATERIALS MEETING 103.16 EARTH BACKFILL MATERIAL.
- (405) 102.8G/102.8H/108.3 AIR VALVE AND VAULT (SIZE AS SHOWN)
- (409) 102.8/108.3 ELBOW (SIZE AND ANGLE AS SHOWN)
- (427) DEFLECT PIPE AS SHOWN.
- (429) 103 GROUNDWATER BARRIER (INCIDENTAL TO WATER LINE INSTALLATION PAY ITEM)
- (729) 207 WETLAND TOPSOIL REMOVAL AND STOCKPILE (CONTRACTOR SHALL SALVAGE WETLAND TOPSOIL FROM LIMITS SHOWN ON THE PLAN AND PLACE IN STOCKPILES OR WINDROWS TO BE REUSED FOR SURFACE RESTORATION)
- (852) CONTRACTOR TO HIRE A GEOTECHNICAL ENGINEER TO DESIGN AND COORDINATE THE EXCAVATION AND RESTORATION OF THE CREEK BED AND BANKS

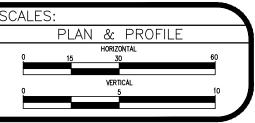
NOTES:

- CONTRACTOR TO COORDINATE WITH PROPERTY OWNER AND CITY PRIOR TO CONSTRUCTION FOR LOCATION OF ANY EXISTING ABOVE OR BELOW GROUND PRIVATELY OWNED FEATURES WITHIN THE EASEMENT THAT REQUIRES PROTECTION. FEATURES SHALL BE IDENTIFIED IN THE FIELD AND MARKED ON THE PLANS.
- 2) CONTRACTOR TO COORDINATE WITH PROPERTY OWNER AND CITY PRIOR TO CONSTRUCTION FOR RELOCATION OF EXISTING ABOVE GROUND FEATURES THAT ARE IN CONFLICT WITH THE NEW CONSTRUCTION WITHIN THE EASEMENT AREA
- 3) TURN BELLS TO POINT UPHILL ON SLOPES GREATER THAN 15%


DESCRIPTION

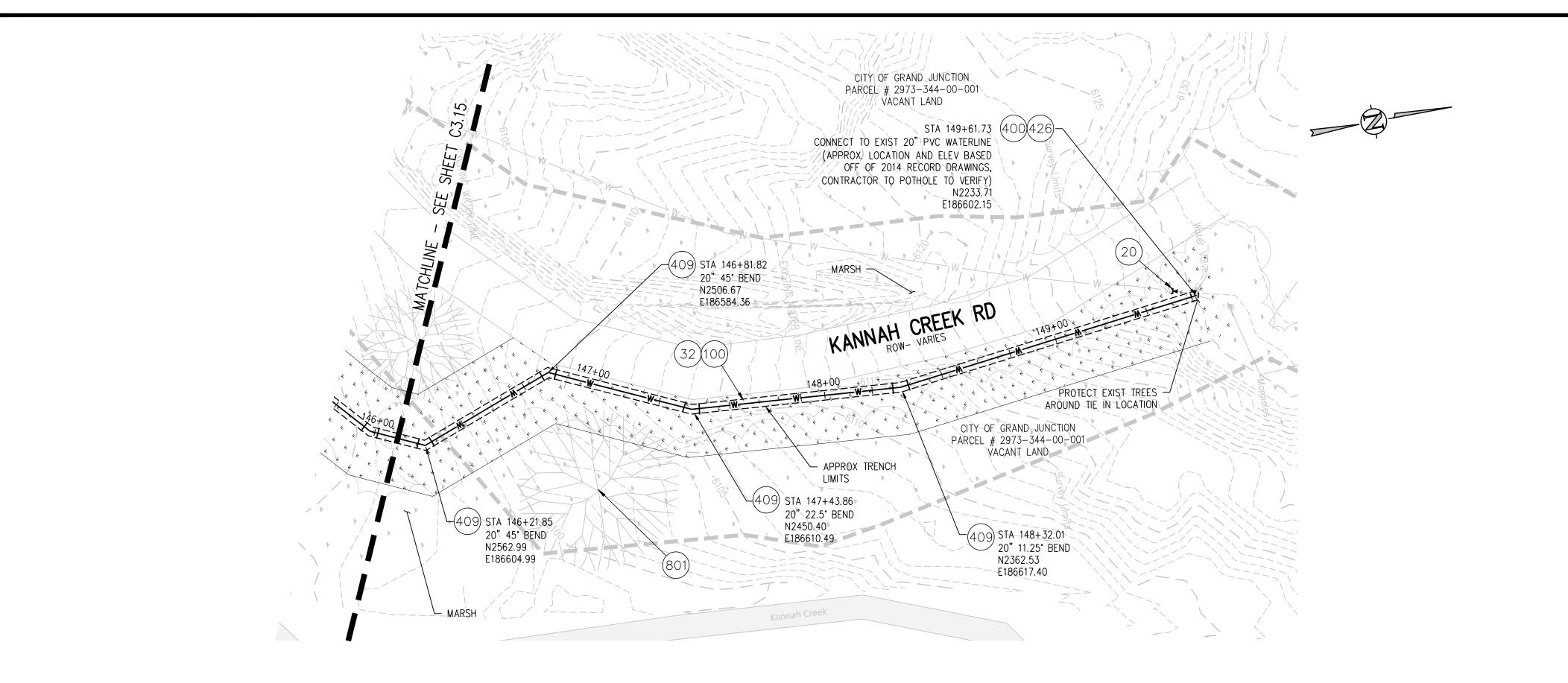
REVISION A

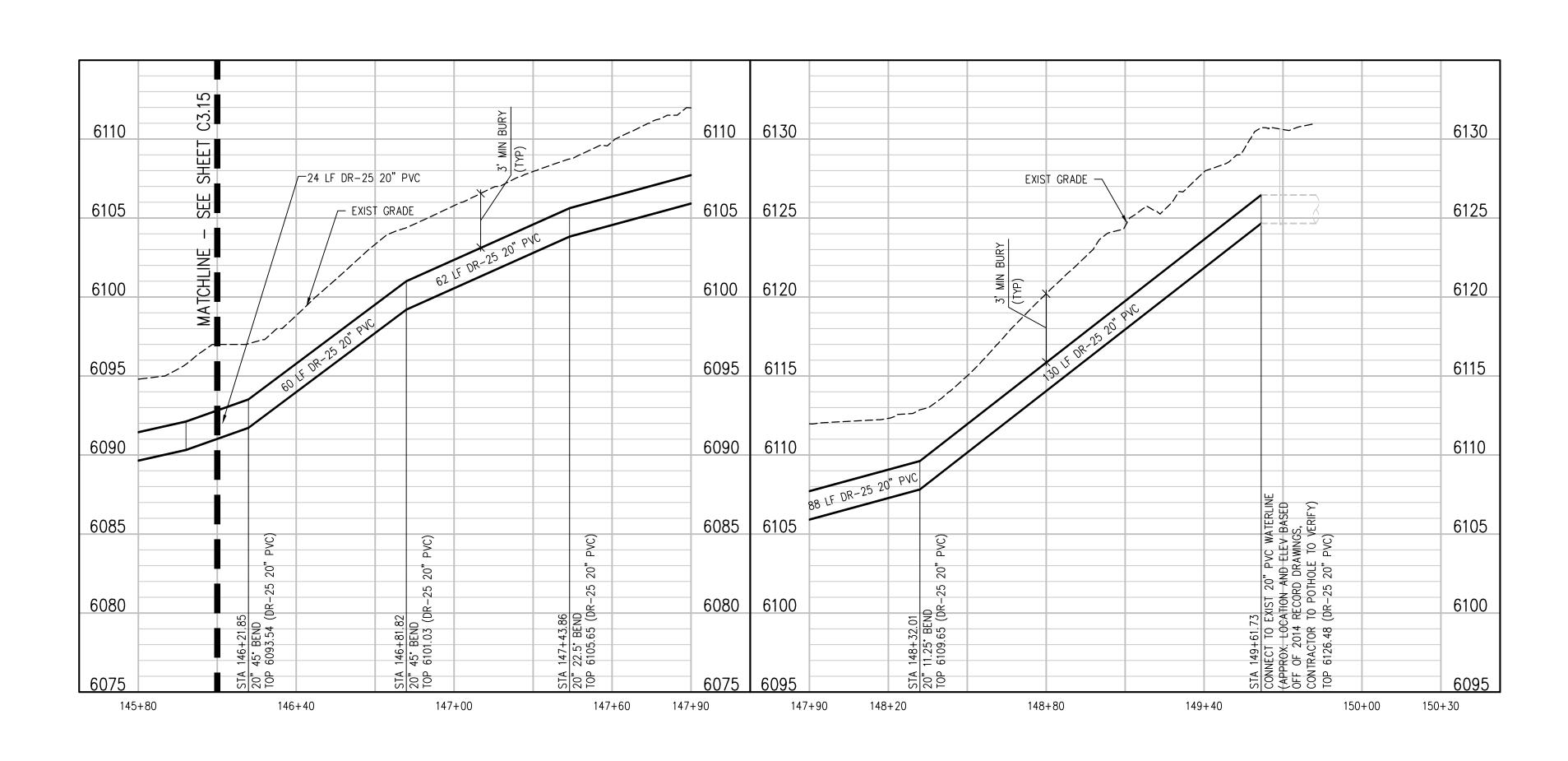
REVIS

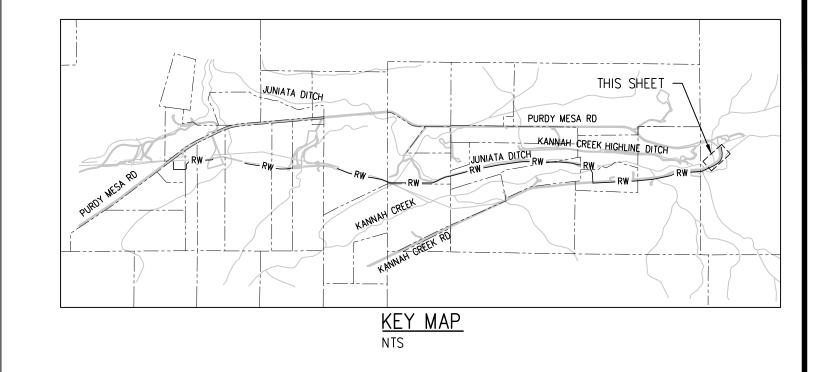


Grand Junction









- 4 02 REMOVAL OF TREE
- 20) 202 ABANDON PIPE. ABANDON BY PLUGGING REMAINING ENDS WITH CONCRETE.
- (32) 201 CLEARING AND GRUBBING (NATIVE VEGETATION CONSISTS OF SAGEBRUSH, CEDARS, OAK BUSHES, TREES).
- 210 RESET LANDSCAPE GROUND COVER. CONTRACTOR SHALL REMOVE GROUND COVER AND ANY UNDERLYING WEED BARRIER AS NEEDED AND STOCKPILE MATERIALS. CONTRACTOR SHALL RESET THESE MATERIALS AND PROVIDE ADDITIONAL MATERIALS AS NEEDED TO RESTORE LANDSCAPING.
- (400) 102.7/108.2 WATER MAIN PIPE (C-900 DR-18 PVC) (SIZE AS SHOWN). INCLUDES TYPE A BEDDING AND HAUNCHING MATERIAL AND BACKFILL OF TRENCH WITH NATIVE MATERIALS MEETING 103.16 EARTH BACKFILL MATERIAL.
- (409) 102.8/108.3 ELBOW (SIZE AND ANGLE AS SHOWN)
- CONNECT TO EXISTING WATER PIPE/VALVE/FITTING. THE CONTRACT UNIT PRICE FOR WATER PIPE SHALL INCLUDE THE COST OF CONNECTION TO EXISTING PIPELINE
- (801) PROTECT TREE

NOTES:


- CONTRACTOR TO COORDINATE WITH PROPERTY OWNER AND CITY PRIOR TO CONSTRUCTION FOR LOCATION OF ANY EXISTING ABOVE OR BELOW GROUND PRIVATELY OWNED FEATURES WITHIN THE EASEMENT THAT REQUIRES PROTECTION. FEATURES SHALL BE IDENTIFIED IN THE FIELD AND MARKED ON THE PLANS.
- 2) CONTRACTOR TO COORDINATE WITH PROPERTY OWNER AND CITY PRIOR TO CONSTRUCTION FOR RELOCATION OF EXISTING ABOVE GROUND FEATURES THAT ARE IN CONFLICT WITH THE NEW CONSTRUCTION WITHIN THE EASEMENT AREA
- 3) TURN BELLS TO POINT UPHILL ON SLOPES GREATER THAN 15%

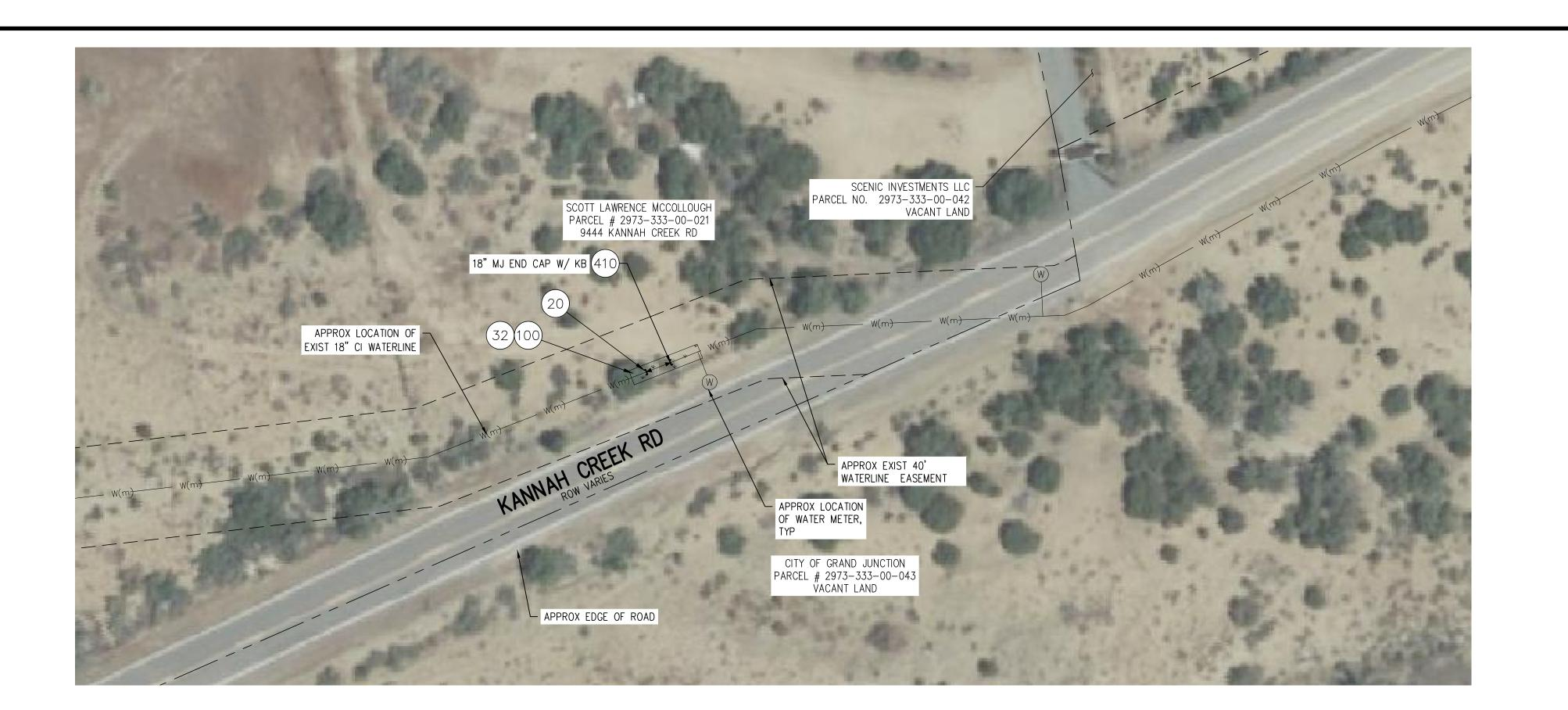
DESCRIPTION

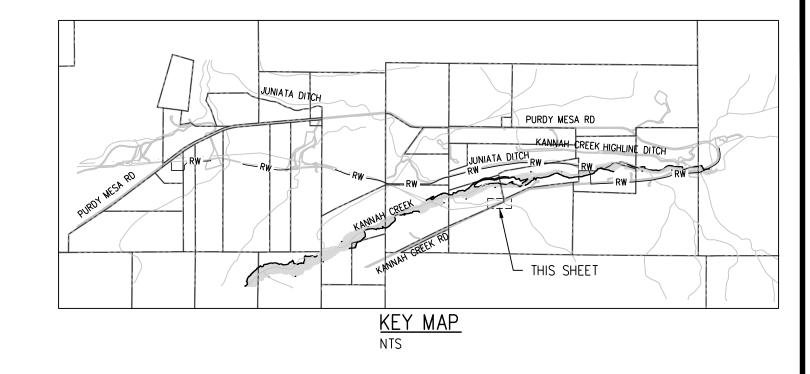
REVISION A DATE

REVISION A

Grand Junction







- (20) 202 ABANDON PIPE. ABANDON BY PLUGGING REMAINING ENDS WITH CONCRETE.
- (32) 201 CLEARING AND GRUBBING (NATIVE VEGETATION CONSISTS OF SAGEBRUSH, CEDARS, OAK BUSHES, TREES).
- (100) 210 RESET LANDSCAPE GROUND COVER. CONTRACTOR SHALL REMOVE GROUND COVER AND ANY UNDERLYING WEED BARRIER AS NEEDED AND STOCKPILE MATERIALS. CONTRACTOR SHALL RESET THESE MATERIALS AND PROVIDE ADDITIONAL MATERIALS AS NEEDED TO RESTORE LANDSCAPING.
- (410) 102.8/108.3 END CAP / PLUG (SIZE AS SHOWN).


1) CONTRACTOR TO COORDINATE WITH PROPERTY OWNER AND CITY PRIOR TO CONSTRUCTION FOR LOCATION OF ANY EXISTING ABOVE OR BELOW GROUND PRIVATELY OWNED FEATURES WITHIN NOTES: THE EASEMENT THAT REQUIRES PROTECTION. FEATURES SHALL BE IDENTIFIED IN THE FIELD AND 1) MARKEDNONFTHROPEARTS LINES, WATERLINES, AND WATER METERS WERE ACQUIRED FROM THE

- 2) EUNTRACGBAND JUNGRION AGES WAATAPROPERTION OARTERAPARD XIMATERADAD TSHADON STRUCTION FOR RECOTATION ENSTANS TREGOTED TO THE NEW CONSTRUCTION WITHIN THE EASEMENT AREA
- 3) TURN BELLS TO POINT UPHILL ON SLOPES GREATER THAN 15%

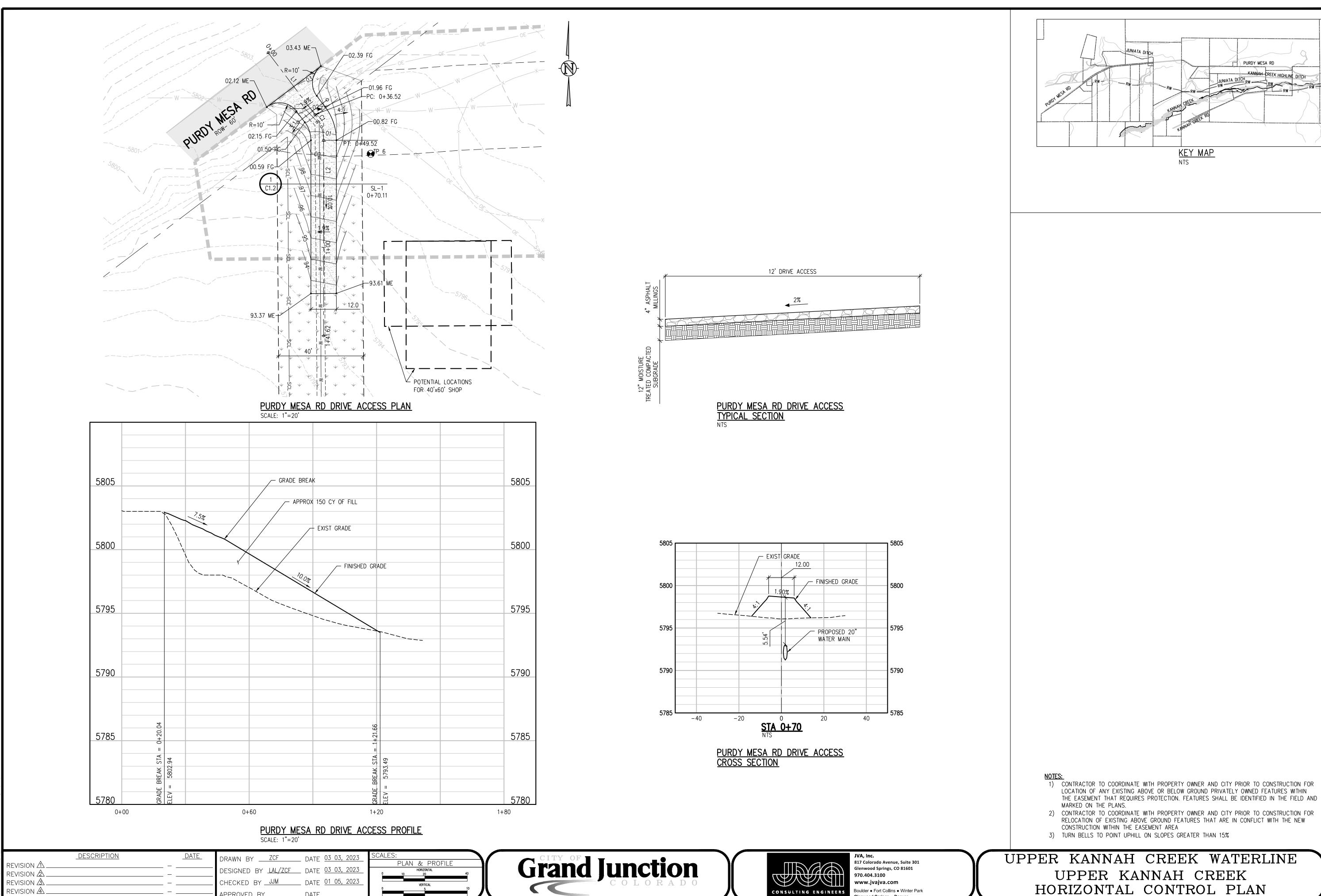
DESCRIPTION DRAWN BY <u>ZCF</u> DATE <u>03 03, 2023</u> REVISION 🛆 _ DESIGNED BY LAL/ZCF DATE 03 03, 2023 REVISION 🛆 CHECKED BY JJM DATE 01 05, 2023 REVISION 🕸 REVISION A.

PLAN & PROFILE

Grand Junction



UPPER KANNAH CREEK WATERLINE UPPER KANNAH CREEK EXIST 18-INCH ABANDONMENT



REVISION A

APPROVED BY _____ DATE ___

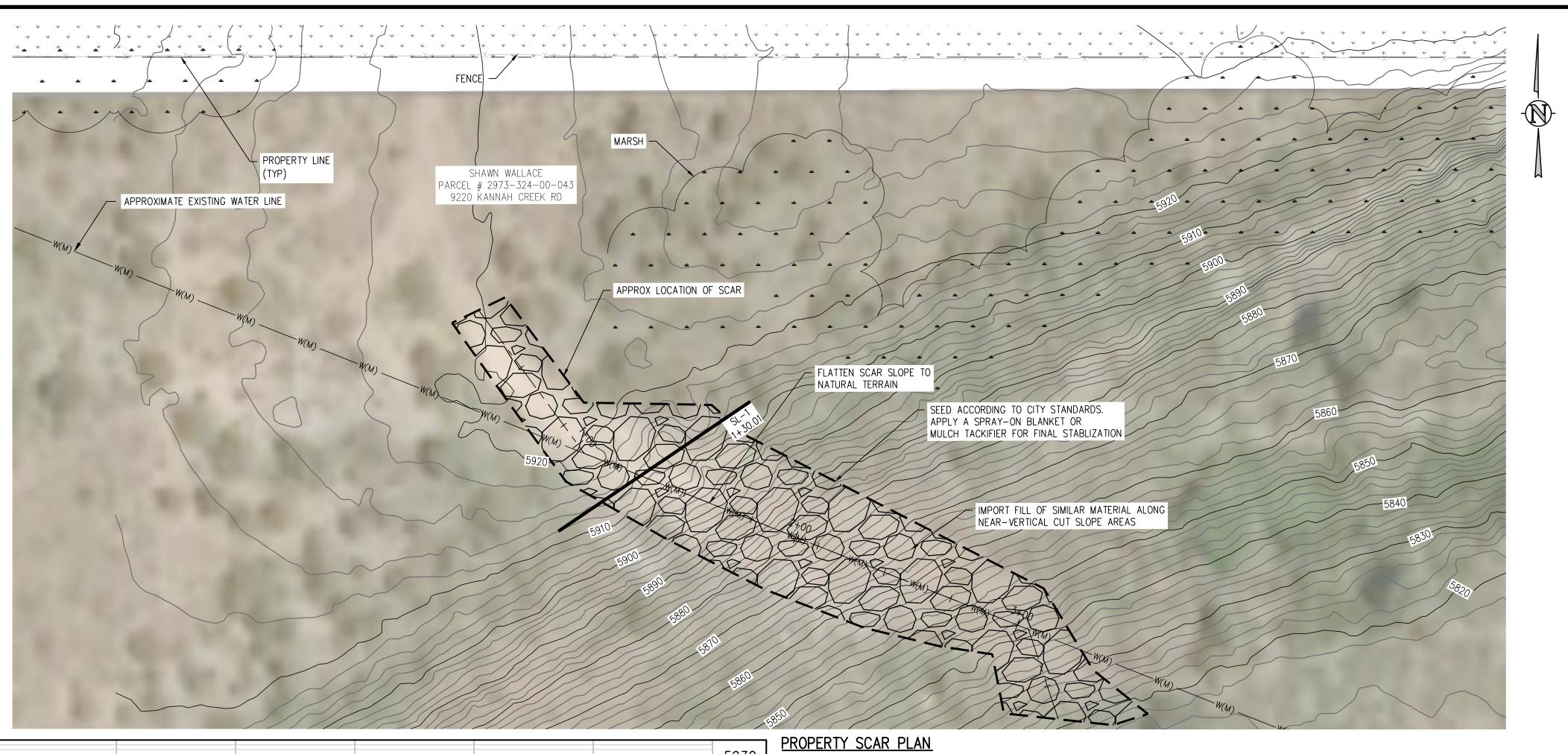
UPPER KANNAH CREEK WATERLINE UPPER KANNAH CREEK HORIZONTAL CONTROL PLAN

Boulder ● Fort Collins ● Winter Park

CONSULTING ENGINEERS

KEY MAP

C5.0



5930 5930 5925 5925 SCAR AREA REQUIRING REHABILITIATION 5920 5920 5915 5915 5910 5910 5905 5905 5900 5900 5895 5895 5890 5890 5885 5885 5880 5880 5875 5875 5870 5870 5865 5865 5860 5860 5855 5855 5850 5850 5845 5845 5840 5840 5835 5835 5830 5830 5825 5825 5820 5820 5815 5815 5810 5810

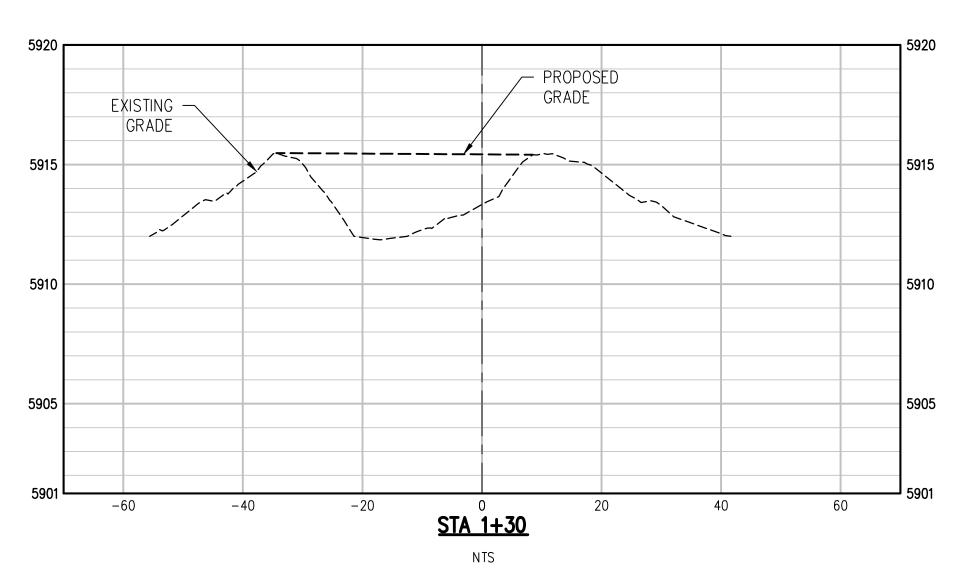
PROPERTY_SCAR PROFILE

SCALE: 1"=30' HORIZ 1"=15' VERT

APPROVED BY _____ DATE ___

3+00

4+00



<u>KEY MAP</u>

CONSTRUCTION NOTES



LOOKING UPSLOPE THE SCAR AREA IN NW DIRECTION



LOOKING DOWNSLOPE THE SCAR AREA IN SE DIRECTION

NOTES:

- 1. CONTOURS ARE FROM PITKIN COUNTY GIS/MAPPING DEPARTMENT, HTTPS://WWW.PITKINCOUNTY.COM/876/CONTOURS. 2016 CONTOUR 2FT. ELEVATIONS SHOULD BE CONSIDERED APPROXIMATE
- 2. WATERLINE LOCATION WAS TAKEN FROM CITY OF GRAND JUNCTION GIS DATABASE

EROSION AND SEDIMENTATION NOTES:

- 1. CONTRACTOR IS RESPONSIBLE FOR INSTALLING AND MAINTAINING ALL CONTROLS DURING INITIAL, INTERIM, AND FINAL CONDITIONS.
- 2. ALL CONTROLS SHALL BE INSTALLED WITHIN THE PROPERTY LINES UNLESS OTHERWISE SPECIFIED. WHEN CONSTRUCTION ACTIVITIES DISTURB ADJACENT AND/OR RIGHT-OF-WAY PROPERTIES, COORDINATION WITH PROPERTY OWNERS IS REQUIRED PRIOR TO
- . CONTRACTOR IS RESPONSIBLE FOR FOLLOWING ALL EROSION CONTROL GUIDELINES SUGGESTED IN THE GEOTECHNICAL MEMO BY ROCKSOL DATED 3/16/2021

DESCRIPTION DRAWN BY <u>ZCF</u> DATE <u>03 03, 2023</u> PLAN & PROFILE REVISION A DESIGNED BY LAL/ZCF DATE 03 03, 2023 REVISION 🛆 CHECKED BY JJM DATE 01 05, 2023 REVISION A REVISION A.

2+00

1+00





UPPER KANNAH CREEK WATERLINE SCAR REHABILITATION AND EROSION CONTROL