CITY OF GRAND JUNCTION, COLORADO

ORDINANCE NO. 4045

AN ORDINANCE ANNEXING TERRITORY TO THE CITY OF GRAND JUNCTION, COLORADO

HERON'S NEST ANNEXATION #2

APPROXIMATELY 9.21 ACRES

LOCATED AT 3125 D ROAD

WHEREAS, on the 7th day of February, 2007, the City Council of the City of Grand Junction considered a petition for the annexation of the following described territory to the City of Grand Junction; and

WHEREAS, a hearing on the petition was duly held after proper notice on the 21st day of March, 2007; and

WHEREAS, the City Council determined that said territory was eligible for annexation and that no election was necessary to determine whether such territory should be annexed.

NOW, THEREFORE, BE IT ORDAINED BY THE CITY COUNCIL OF THE CITY OF GRAND JUNCTION, COLORADO:

That the property situate in Mesa County, Colorado, and described to wit:

HERON'S NEST ANNEXATION NO. 2

A certain parcel of land located in the Northwest Quarter of the Northwest Quarter (NW1/4 NW1/4) of Section 22, Township 1 South, Range 1 East of the Ute Principal Meridian, County of Mesa, State of Colorado and being more particularly described as follows:

COMMENCING at the Northeast corner of the NW1/4 NW1/4 of said Section 22, and assuming the North line of the NW1/4 NW1/4 of said Section 22 to bear N89°53'17"W with all bearings contained herein relative thereto; thence S00°13'57"W, along the East line of the NW1/4 NW1/4 of said Section 22, a distance of 680.00 feet to the POINT OF BEGINNING; thence S00°13'57"W, along said East line of the NW1/4 NW1/4 a distance of 605.02 feet to the Southeast corner of that certain parcel of land as described in Book 2037, Pages 223-226, Public Records, Mesa County, Colorado; thence S89°53'44"W along

the South line of said parcel being a line 35.00 feet North of and parallel with the South line of the NW 1/4 NW 1/4 of said section 22, a distance of 326.92 feet to the Southwest corner of said parcel; thence N00°10'47"E along the West line of said parcel a distance of 1245.06 feet to a point on a line being 10.00 feet South of and parallel with the South line of D Road; thence S89°53'17"E along said parallel line a distance of 318.07 feet to a point on a line, being 10.00 feet West of and parallel with the East line of said NW1/4 NW1/4; thence S00°13'57"W along said parallel line a distance of 640.00 feet; thence S89°53'17"E a distance of 10.00 feet, more or less, to the POINT OF BEGINNING.

Said parcel contains 9.21 acres (401,342 square feet), more or less, as described.

Be and is hereby annexed to the City of Grand Junction, Colorado.

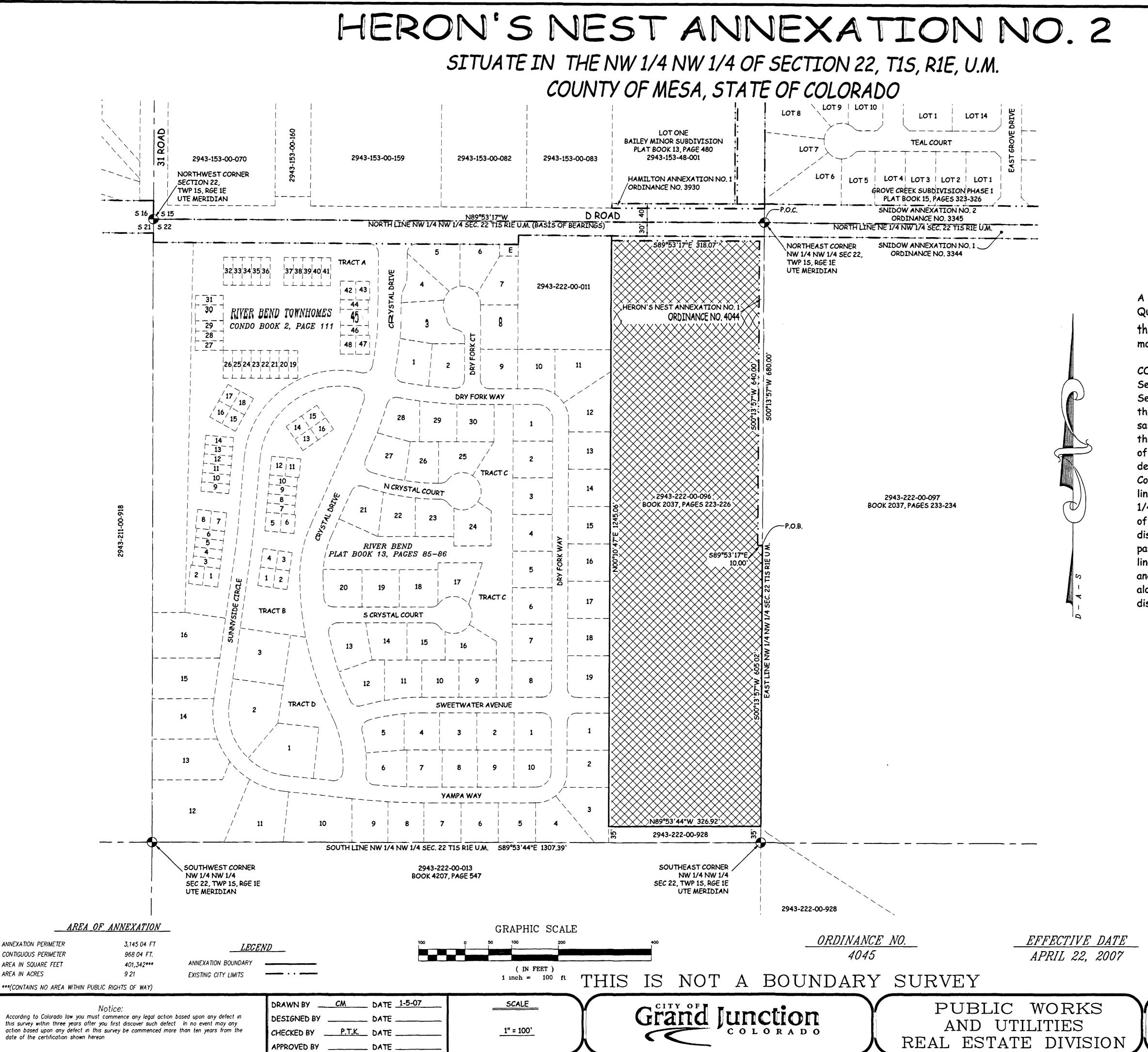
INTRODUCED on first reading on the 7th day of February, 2007 and ordered published.

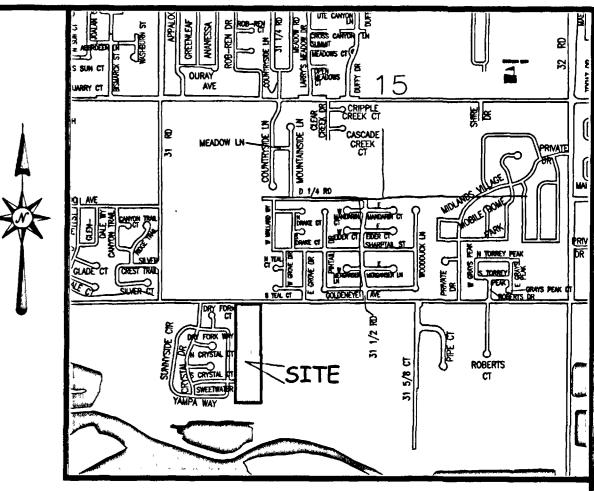
ADOPTED this 21st day of March, 2007.

Attest:

<u>/s/ James J. Doody</u> President of the Council

<u>/s/ Stephanie Tuin</u> City Clerk





LOCATION MAP: NOT-TO-SCALE


LEGAL DESCRIPTION

A certain parcel of land located in the Northwest Quarter of the Northwest Quarter (NW1/4 NW1/4) of Section 22, Township 1 South, Range 1 East of the Ute Principal Meridian, County of Mesa, State of Colorado and being more particularly described as follows:

COMMENCING at the Northeast corner of the NW1/4 NW1/4 of said Section 22, and assuming the North line of the NW1/4 NW1/4 of said Section 22 to bear N89°53'17"W with all bearings contained herein relative thereto; thence S00°13'57"W, along the East line of the NW1/4 NW1/4 of said Section 22, a distance of 680.00 feet to the POINT OF BEGINNING; thence S00°13'57"W, along said East line of the NW1/4 NW1/4 a distance of 605.02 feet to the Southeast corner of that certain parcel of land as described in Book 2037, Pages 223-226, Public Records, Mesa County, Colorado; thence S89°53'44"W along the South line of said parcel being a line 35.00 feet North of and parallel with the South line of the NW 1/4 NW 1/4 of said section 22, a distance of 326.92 feet to the Southwest corner of said parcel; thence NOO°10'47"E along the West line of said parcel a distance of 1245.06 feet to a point on a line being 10.00 feet South of and parallel with the South line of D Road; thence S89°53'17"E along said parallel line a distance of 318.07 feet to a point on a line, being 10.00 feet West of and parallel with the East line of said NW1/4 NW1/4; thence S00°13'57"W along said parallel line a distance of 640.00 feet; thence S89°53'17"E a distance of 10.00 feet, more or less, to the POINT OF BEGINNING.

| <u>ABBREVIATIO</u> | <u>DNS</u> |
|--------------------|-----------------------|
| P.O.C. | POINT OF COMMENCEMENT |
| P.O.B. | POINT OF BEGINNING |
| R.O.W. | RIGHT OF WAY |
| SEC. | SECTION |
| TWP. | TOWNSHIP |
| RGE. | RANGE |
| U.M. | UTE MERIDIAN |
| NO. | NUMBER |
| SQ FT. | SQUARE FEET |
| ∆= | CENTRAL ANGLE |
| RAD | RADIUS |
| AL | ARC LENGTH |
| CHL | CHORD LENGTH |
| CHB | CHORD BEARING |
| BLK | BLOCK |
| PB | PLAT BOOK |
| BK | BOOK |
| PG | PAGE |
| | • • • • • |

The Description(s) contained herein have been derived from subdivision plats and deed descriptions as they appear in the office of the Mesa County Clerk and Recorder. This plat does not constitute a legal survey, and is not intended to be used as a means for establishing or verifying property boundary lines.



HERON'S NEST ANNEXATION NO. 13069700.tif