CITY OF GRAND JUNCTION, COLORADO ORDINANCE NO. 4057

AN ORDINANCE ANNEXING TERRITORY TO THE CITY OF GRAND JUNCTION, COLORADO

DYER/GREEN/OTTENBERG ANNEXATION #2

APPROXIMATELY 14.47 ACRES

LOCATED AT 2993, 2995 AND THE MAJORITY OF 2991 B ROAD

WHEREAS, on the 21st day of February, 2007, the City Council of the City of Grand Junction considered a petition for the annexation of the following described territory to the City of Grand Junction; and

WHEREAS, a hearing on the petition was duly held after proper notice on the 4th day of April, 2007; and

WHEREAS, the City Council determined that said territory was eligible for annexation and that no election was necessary to determine whether such territory should be annexed;

NOW, THEREFORE, BE IT ORDAINED BY THE CITY COUNCIL OF THE CITY OF GRAND JUNCTION, COLORADO:

That the property situate in Mesa County, Colorado, and described to wit:

DYER/GREEN/OTTENBURG ANNEXATION #2

A certain parcel of land lying in the Northeast Quarter of the Northeast Quarter (NE 1/4 NE 1/4) and the Southeast Quarter of the Northeast Quarter (SE 1/4 NE 1/4) of Section 32, Township 1 South, Range 1 East of the Ute Principal Meridian, County of Mesa, State of Colorado and being more particularly described as follows:

COMMENCING at the Northeast corner of that certain parcel of land as described in Book 2908, Page 495, Public Records, Mesa County, Colorado, and assuming the North line of said parcel bears N89°52'02"E with all other bearings contained herein being relative thereto; thence S00°15'28"W along the East line of said parcel a distance of 50.00 feet to the POINT OF BEGINNING; thence from said Point of Beginning S00°15'28"W along said East line a distance of 1323.16 feet to the Southeast corner of that certain parcel of land as described in

Book 3774, Page 184, Public Records, Mesa County, Colorado; thence N89°44'26"W along the South line of said parcel a distance of 624.54 feet to the Southwest corner of said parcel, also being a point on the West line of the SE 1/4 of the NE 1/4 of said Section 32; thence N00°11'50"E along said West line a distance of 80.58 feet to the Northwest corner of the SE 1/4 NE 1/4 of said Section 32; thence N00°11'54"E along the West line of the NE 1/4 of the NE 1/4 of said Section 32 a distance of 1054.43 feet to the Southwest corner of that certain parcel of land as described in Book 3046, Pages 522-523, Public Records, Mesa County, Colorado; thence S89°43'58"E along the South line of said parcel a distance of 335.34 feet to the Southeast corner of said parcel; thence N00°15'54"E along the East line of said parcel a distance of 583.49 feet; thence N89°52'02"E along a line being 80.00 feet South of and parallel with the North line of the NE 1/4 of the NE 1/4 of said Section 32, a distance of 289.89 feet, more or less, to the Point of Beginning.

Said parcel contains 14.47 acres (630,461 square feet), more or less, as described.

Be and is hereby annexed to the City of Grand Junction, Colorado.

INTRODUCED on first reading on the 21st day of February, 2007 and ordered published.

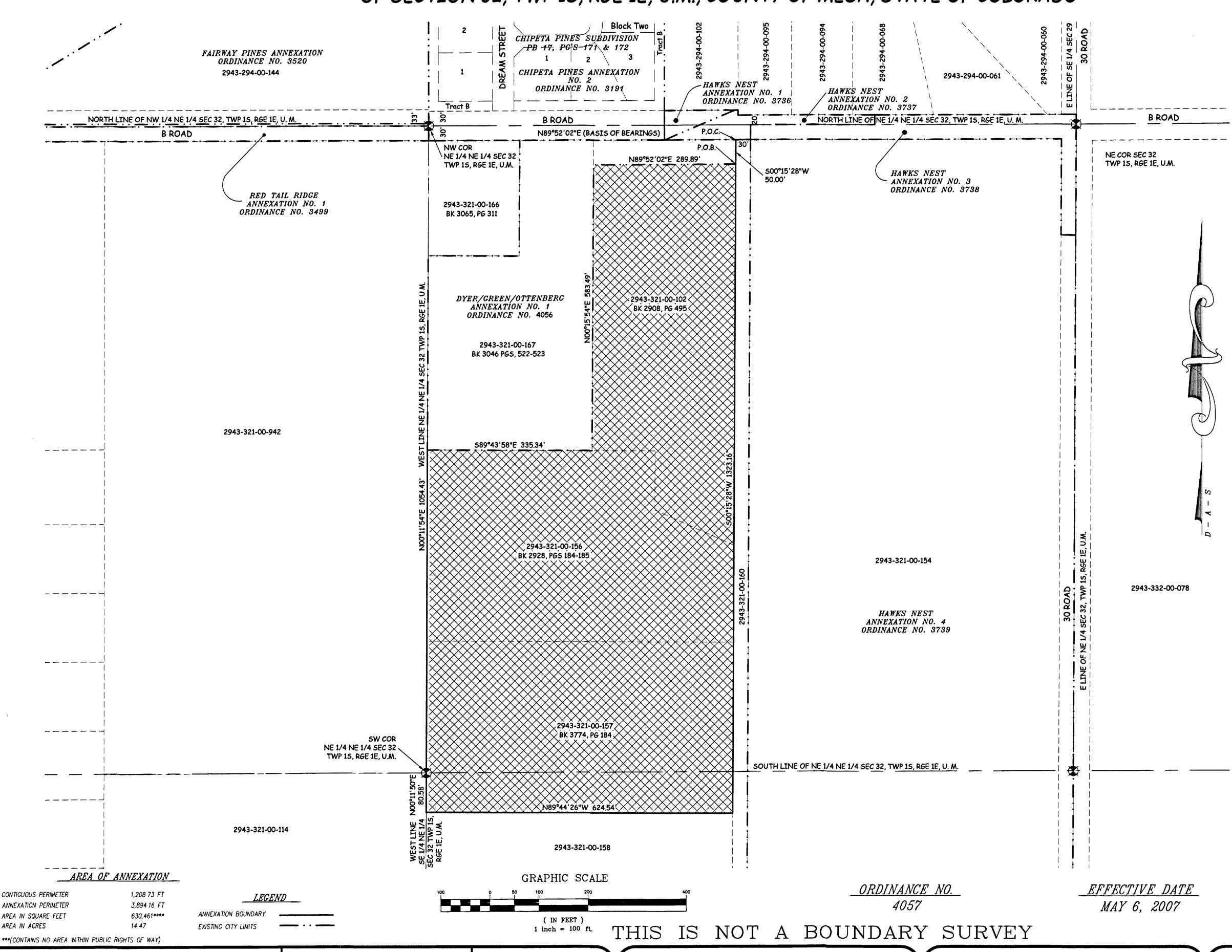
ADOPTED this 4th day of April, 2007.

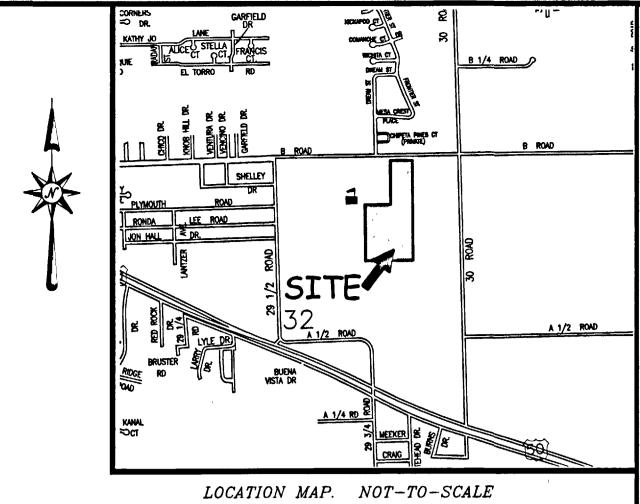
City Clerk

Attest:	
	<u>/s/ James J. Doody</u> President of the Council
/s/ Stephanie Tuin	

DYER/GREEN/OTTENBERG ANNEXATION NO. 2

SITUATE IN THE NE 1/4 OF THE NE 1/4 AND THE SE 1/4 OF THE NE 1/4 OF SECTION 32, TWP 15, RGE 1E, U.M., COUNTY OF MESA, STATE OF COLORADO

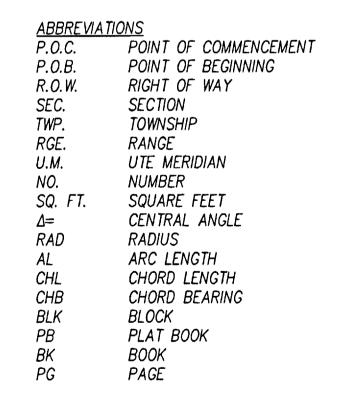




LEGAL DESCRIPTION

A certain parcel of land lying in the Northeast Quarter of the Northeast Quarter (NE 1/4 NE 1/4) and the Southeast Quarter of the Northeast Quarter (SE 1/4 NE 1/4) of Section 32, Township 1 South, Range 1 East of the Ute Principal Meridian, County of Mesa, State of Colorado and being more particularly described as follows:

COMMENCING at the Northeast corner of that certain parcel of land as described in Book 2908, Page 495, Public Records, Mesa County, Colorado, and assuming the North line of said parcel bears N89°52'02"E with all other bearings contained herein being relative thereto; thence 500°15'28"W along the East line of said parcel a distance of 50.00 feet to the POINT OF BEGINNING; thence from said Point of Beginning 500°15'28"W along said East line a distance of 1323.16 feet to the Southeast corner of that certain parcel of land as described in Book 3774, Page 184, Public Records, Mesa County, Colorado; thence N89°44'26"W along the South line of said parcel a distance of 624.54 feet to the Southwest corner of said parcel, also being a point on the West line of the SE 1/4 of the NE 1/4 of said Section 32; thence N00°11′50″E along said West line a distance of 80.58 feet to the Northwest corner of the SE 1/4 NE 1/4 of said Section 32; thence N00°11'54"E along the West line of the NE 1/4 of the NE 1/4 of said Section 32 a distance of 1054.43 feet to the Southwest corner of that certain parcel of land as described in Book 3046, Pages 522-523, Public Records, Mesa County, Colorado; thence 589°43'58"E along the South line of said parcel a distance of 335.34 feet to the Southeast corner of said parcel; thence N00°15′54″E along the East line of said parcel a distance of 583.49 feet; thence N89°52'02"E along a line being 80.00 feet South of and parallel with the North line of the NE 1/4 of the NE 1/4 of said Section 32, a distance of 289.89 feet, more or less, to the Point of Beginning.



The Description(s) contained herein have been derived from subdivision plats and deed descriptions as they appear in the office of the Mesa County Clerk and Recorder. This plat does not constitute a legal survey, and is not intended to be used as a means for establishing or verifying property boundary lines.

PETER T. KRICK, PLS No. 32824 Professional Land Surveyor for the City of Grand Junction

DATE: April 6, 2007

According to Colorado law you must commence any legal action based upon any defect in this survey wihin three years after you first discover such defect. In no event may any action based upon any defect in this survey be commenced more than ten years from the date of the certification shown hereon

DRAWN BY _____ DATE __01-26-2007 DESIGNED BY _____ DATE _ CHECKED BY P.T.K. DATE APPROVED BY _____ DATE __

SCALE 1" = 100'

Grand Junction COLORADO

PUBLIC WORKS AND UTILITIES REAL ESTATE DIVISION

DYER/GREEN/OTTENBERG ANNEXATION NO. 2 13070300.tif