#### **ORDINANCE NO. 4075**

## AN ORDINANCE ANNEXING TERRITORY TO THE CITY OF GRAND JUNCTION, COLORADO

#### **RIVER BEND ANNEXATION NO. 1**

### **APPROXIMATELY 0.93 ACRES**

## LOCATED SOUTH OF DRY FORK WAY, CRYSTAL DRIVE AND SUNNYSIDE CIRCLE

**WHEREAS**, on the 21st day of March, 2007, the City Council of the City of Grand Junction considered a petition for the annexation of the following described territory to the City of Grand Junction; and

**WHEREAS**, a hearing on the petition was duly held after proper notice on the 2nd day of May, 2007; and

**WHEREAS**, the City Council determined that said territory was eligible for annexation and that no election was necessary to determine whether such territory should be annexed;

# NOW, THEREFORE, BE IT ORDAINED BY THE CITY COUNCIL OF THE CITY OF GRAND JUNCTION, COLORADO:

That the property situate in Mesa County, Colorado, and described to wit:

#### **RIVER BEND ANNEXATION NO. 1**

A certain parcel of land located in the Northwest Quarter of the Northwest Quarter (NW1/4 NW1/4) of Section 22, Township 1 South, Range 1 East of the Ute Principal Meridian, County of Mesa, State of Colorado and being more particularly described as follows:

BEGINNING at the Northeast corner of Lot 1, Block Four of River Bend as same is recorded in Plat Book 13, Pages 85-86, Public Records, Mesa County, Colorado, and assuming the East line of said River Bend to bear S00°10'47"W with all bearings contained herein relative thereto; thence S00°10'47"W, along said East line a distance of 160.00 feet to the Southeast corner of Lot 2 of said River Bend; thence N89°53'44"W along the South line of said Lot 2 a distance of 98.72 feet to the Southwest corner and a point on the East line of Yampa Way; thence along the East line of said Yampa Way 70.74 feet along the arc of a 67.00 foot radius curve concave Northwest, having a central angle of 60°29'33" and a

chord bearing S59°51'30"W a distance of 67.50 feet to the Northeast corner of Lot 5 of said River Bend; thence N00°06'16"E a distance of 34.00 feet to a point on the North line of said Yampa Way; thence N89°53'44"W along said North line a distance of 125.04 feet to the Southwest corner of Lot 9 of Block Three of said River Bend; thence N00°10'56"E along the West line of said Lot 9 a distance of 80.00 feet to the Northwest corner of said Lot 9; thence S89°53'44"E along the North line of said Lot 9 a distance of 78.00 feet to the Northeast corner of said Lot 9; thence N00°10'56"E along the West line of Lot 1 of said Block Three a distance of 80.00 feet to the Northwest corner and a point on the South line of Sweetwater Avenue; thence S89°53'44"E along said South line a distance of 204.06 feet, more or less, to the POINT OF BEGINNING.

Said parcel contains 0.93 acres (40,298 square feet), more or less, as described.

Be and is hereby annexed to the City of Grand Junction, Colorado.

**INTRODUCED** on first reading on the 21st day of March, 2007 and ordered published.

**ADOPTED** this 2<sup>nd</sup> day of May, 2007.

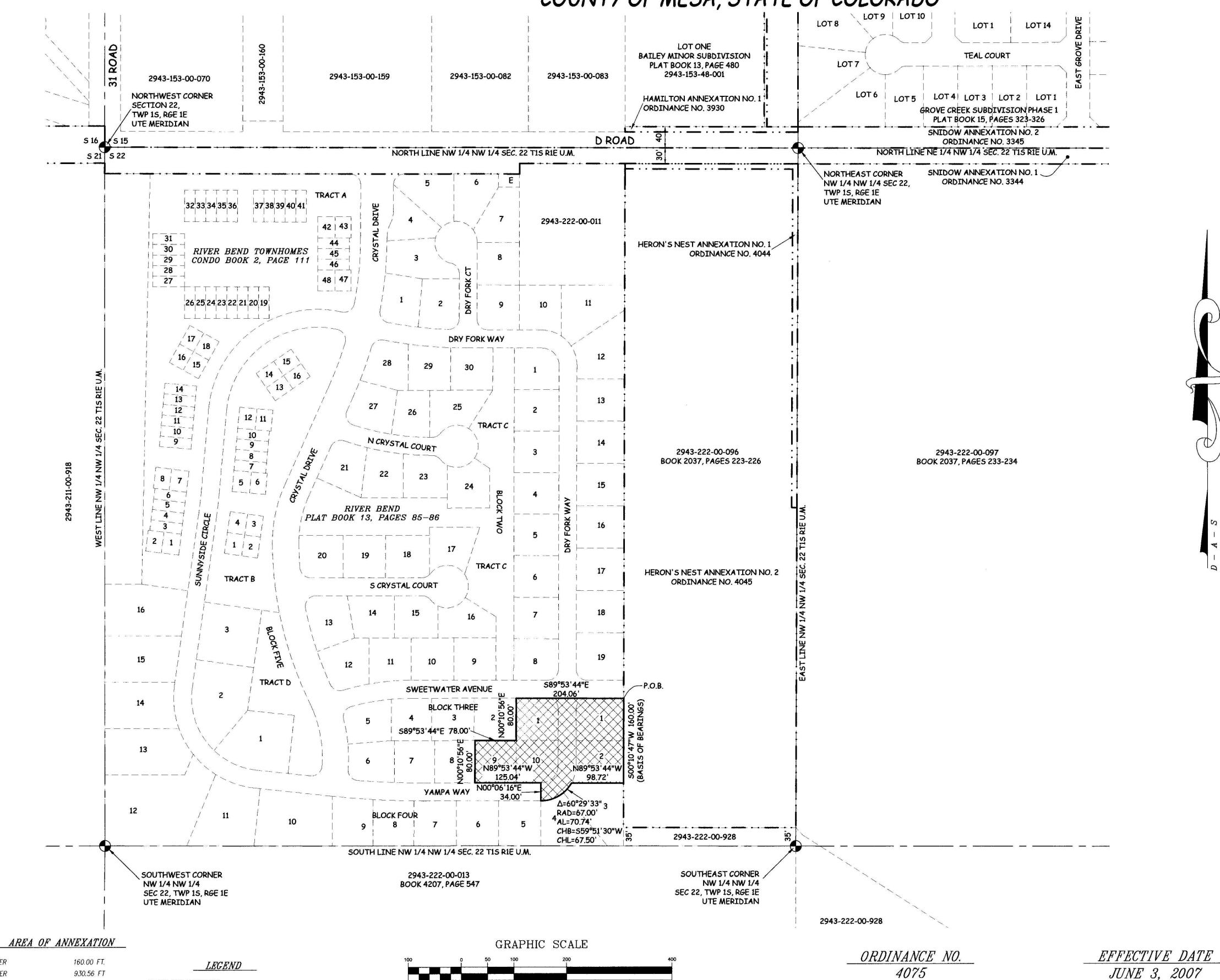
Attest:

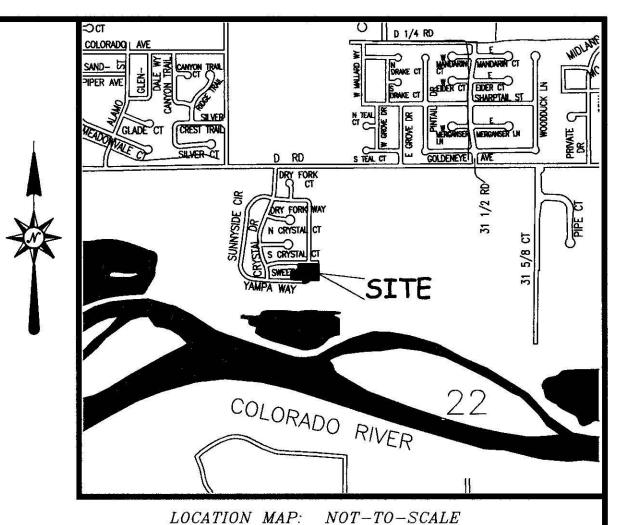
/s/: James J. Doody President of the Council

/s/: Stephanie Tuin City Clerk

# RIVER BEND ANNEXATION NO. 1

SITUATE IN THE NW 1/4 NW 1/4 OF SECTION 22, T1S, R1E, U.M. COUNTY OF MESA, STATE OF COLORADO

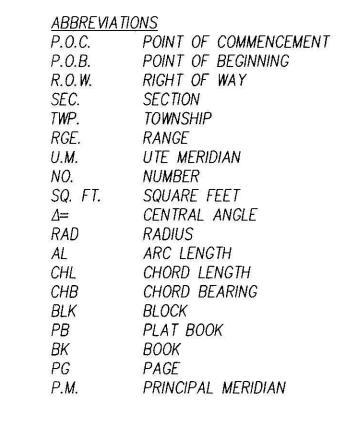




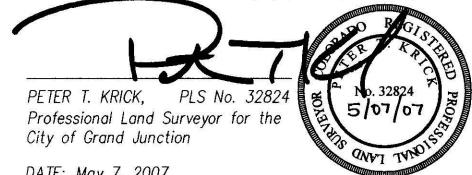
A certain parcel of land located in the Northwest Quarter of the Northwest Quarter (NW1/4 NW1/4) of Section 22, Township 1 South, Range 1 East of the Ute Principal Meridian, County of Mesa, State of Colorado and being more particularly described as follows:

LEGAL DESCRIPTION

BEGINNING at the Northeast corner of Lot 1, Block Four of River Bend as same is recorded in Plat Book 13, Pages 85-86, Public Records, Mesa County, Colorado, and assuming the East line of said River Bend to bear 500°10'47"W with all bearings contained herein relative thereto; thence 500°10'47"W, along said East line a distance of 160.00 feet to the Southeast corner of Lot 2 of said River Bend; thence N89°53'44"W along the South line of said Lot 2 a distance of 98.72 feet to the Southwest corner and a point on the East line of Yampa Way; thence along the East line of said Yampa Way 70.74 feet along the arc of a 67.00 foot radius curve concave Northwest, having a central angle of 60°29'33" and a chord bearing 559°51'30"W a distance of 67.50 feet to the Northeast corner of Lot 5 of said River Bend; thence N00°06'16"E a distance of 34.00 feet to a point on the North line of said Yampa Way; thence N89°53'44"W along said North line a distance of 125.04 feet to the Southwest corner of Lot 9 of Block Three of said River Bend; thence N00°10′56″E along the West line of said Lot 9 a distance of 80.00 feet to the Northwest corner of said Lot9; thence 589°53'44"E along the North line of said Lot 9 a distance of 78.00 feet to the Northeast corner of said Lot 9; thence NO0°10'56"E along the West line of Lot 1 of said Block Three a distance of 80.00 feet to the Northwest corner and a point on the South line of Sweetwater Avenue; thence 589°53'44"E along said South line a distance of 204.06 feet, more or less, to the POINT OF BEGINNING.



The Description(s) contained herein have been derived from subdivision plats and deed descriptions as they appear in the office of the Mesa County Clerk and Recorder. This plat does not constitute a legal survey, and is not intended to be used as a means for establishing or verifying property boundary lines.



DATE: May 7, 2007

NOT A BOUNDARY SURVEY

According to Colorado law you must commence any legal action based upon any defect in this survey within three years after you first discover such defect. In no event may any action based upon any defect in this survey be commenced more than ten years from the date of the certification shown hereon.

\*\*\*(CONTAINS 7,160 SQUARE FEET WITHIN PUBLIC RIGHTS OF WAY)

40,298\*\*\* 0.93

EXISTING CITY LIMITS

CONTIGUOUS PERIMETER

ANNEXATION PERIMETER

AREA IN SQUARE FEET

AREA IN ACRES

SCALE DESIGNED BY 1" = 100' P.T.K. DATE CHECKED BY APPROVED BY \_\_\_\_\_ DATE \_\_\_



PUBLIC WORKS AND UTILITIES REAL ESTATE DIVISION

RIVER BEND ANNEXATION NO. 1