#### **CITY OF GRAND JUNCTION, COLORADO**

#### ORDINANCE NO. 4094

#### AN ORDINANCE ANNEXING TERRITORY TO THE CITY OF GRAND JUNCTION, COLORADO

#### **SENATORE ANNEXATION NO. 2**

#### APPROXIMATELY 2.35 ACRES LOCATED AT 2302 E ROAD INCLUDING PORTIONS OF 23 ROAD AND E ROAD RIGHTS-OF-WAY

**WHEREAS**, on the 16<sup>th</sup> day of May, 2007, the City Council of the City of Grand Junction considered a petition for the annexation of the following described territory to the City of Grand Junction; and

**WHEREAS**, a hearing on the petition was duly held after proper notice on the 20<sup>th</sup> day of June, 2007; and

**WHEREAS**, the City Council determined that said territory was eligible for annexation and that no election was necessary to determine whether such territory should be annexed;

### NOW, THEREFORE, BE IT ORDAINED BY THE CITY COUNCIL OF THE CITY OF GRAND JUNCTION, COLORADO:

That the property situate in Mesa County, Colorado, and described to wit:

#### SENATORE ANNEXATION No.2

A certain parcel of land lying in the Southwest Quarter of the Southwest Quarter (SW 1/4 SW 1/4) of Section 8 and the Northwest Quarter of the Northwest Quarter (NW 1/4 NW 1/4) of Section 17, Township 1 South, Range 1 West of the Ute Principal Meridian, County of Mesa, State of Colorado and being more particularly described as follows:

BEGINNING at the Northeast corner of Lot 3 of Palace Verdes Estates Filing No. 3, as same is recorded in Plat Book 11, Page 4, Public Records, Mesa County, Colorado and assuming the East line of 23 Road bears S00°03'06"W with all other bearings contained herein being relative thereto; thence S00°03'06"W along said East line a distance of 1210.00 feet to the Northwest corner of that certain parcel of land as described in Book, 2423, Page 41, Public Records, Mesa County, Colorado; thence N89°59'58"E along the North line of said parcel

a distance of 290.04 feet; thence S39°09'29"E along the East line of said parcel a distance of 116.59 feet; thence S30°25'01"E along the East line of said parcel a distance of 55.19 feet; thence S00°10'16"E along the East line of said parcel a distance of 36.18 feet to a point on the North line of E Road; thence S00°00'59"W a distance of 30.00 feet to a point on the South line of said E Road: thence N89°59'01"W along said South line a distance of 371.68 feet; thence 31.44 feet along the arc of a 20.00 foot radius curve concave Southeast, having a central angle of 90°04'10" and a chord bearing S44°58'54"W a distance of 28.30 feet to a point on the East line of said 23 Road; thence S89°56'47"W a distance of 20.00 feet to a point on a line being 10.00 feet East of and parallel with the West line Northwest Quarter of the Northwest Quarter (NW 1/4 NW 1/4) of said Section 17; thence N00°03'13"W along said West line a distance of 115.03 feet to a point on the North line of said NW 1/4 NW 1/4; thence N00°03'06"E along a line being 10.00 feet East of and parallel with the West line of the Southwest Quarter of the Southwest Quarter (SW 1/4 SW 1/4) of said Section 8 a distance of 1319.10 feet to a point on the North line of said SW 1/4 SW 1/4; thence S89°57'56"E along said North line a distance of 20.00 feet, more or less, to the Point of Beginning.

CONTAINING 2.35 Acres (102,222 Sq. Ft.), more or less, as described

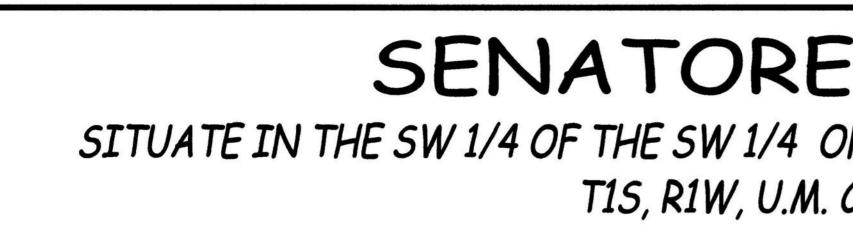
**INTRODUCED** on first reading on the 16<sup>th</sup> day of May, 2007 and ordered published.

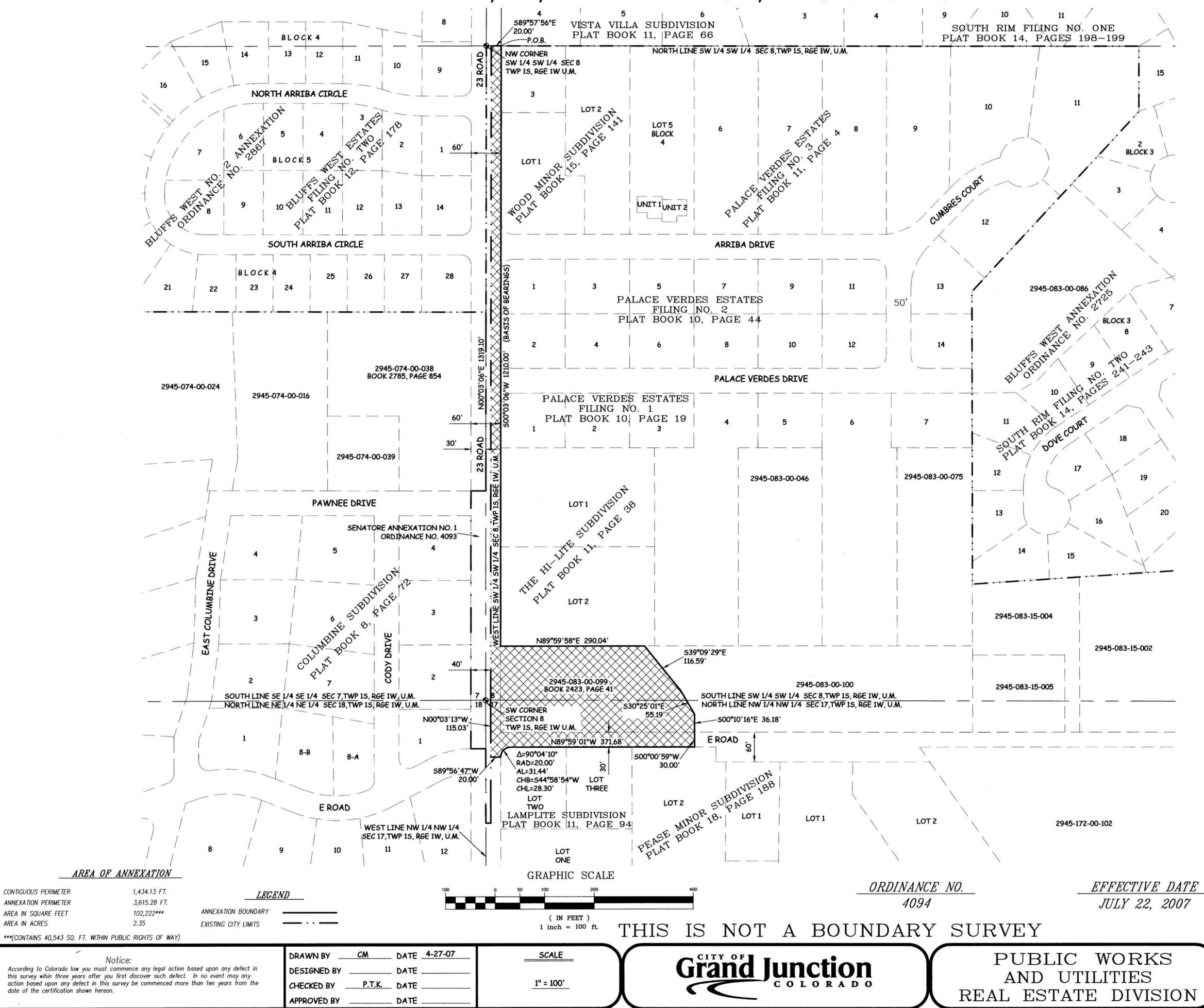
**ADOPTED** on second reading the 20<sup>th</sup> day of June, 2007.

Attest:

/s/: James J. Doody President of the Council

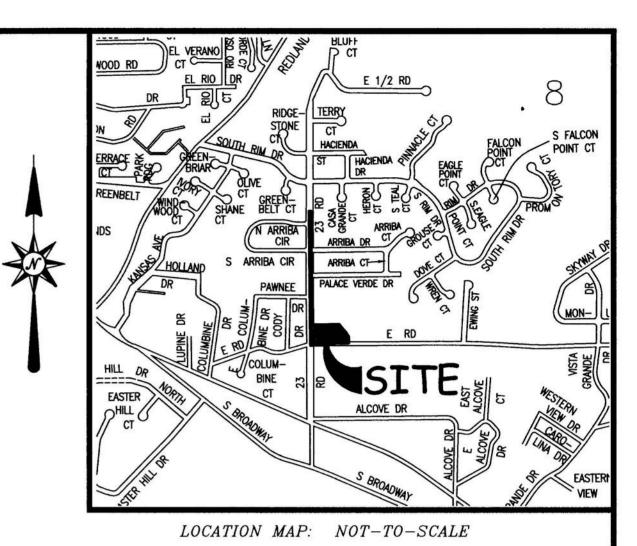
/s/: Stephanie Tuin City Clerk





# SENATORE ANNEXATION NO. 2

SITUATE IN THE SW 1/4 OF THE SW 1/4 OF SECTION 8, AND THE THE NW 1/4 OF THE NW 1/4 OF SECTION 17, T1S, R1W, U.M. COUNTY OF MESA, STATE OF COLORADO



## LEGAL DESCRIPTION

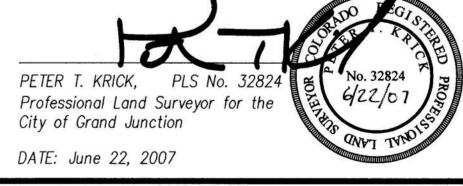
A certain parcel of land lying in the Southwest Quarter of the Southwest Quarter (SW 1/4 SW 1/4) of Section 8 and the Northwest Quarter of the Northwest Quarter (NW 1/4 NW 1/4) of Section 17, Township 1 South, Range 1 West of the Ute Principal Meridian, County of Mesa, State of Colorado and being more particularly described as follows:

BEGINNING at the Northeast corner of Lot 3 of Palace Verdes Estates Filing No. 3, as same is recorded in Plat Book 11, Page 4, Public Records, Mesa County, Colorado and assuming the East line of 23 Road bears 500°03'06"W with all other bearings contained herein being relative thereto; thence S00°03'06"W along said East line a distance of 1210.00 feet to the Northwest corner of that certain parcel of land as described in Book, 2423, Page 41, Public Records, Mesa County, Colorado; thence N89°59'58"E along the North line of said parcel a distance of 290.04 feet; thence 539°09'29"E along the East line of said parcel a distance of 116.59 feet; thence S30°25'01"E along the East line of said parcel a distance of 55.19 feet; thence 500°10'16"E along the East line of said parcel a distance of 36.18 feet to a point on the North line of E Road; thence S00°00'59"W a distance of 30.00 feet to a point on the South line of said E Road; thence N89°59'01"W along said South line a distance of 371.68 feet; thence 31.44 feet along the arc of a 20.00 foot radius curve concave Southeast, having a central angle of 90°04'10" and a chord bearing S44°58'54"W a distance of 28.30 feet to a point on the East line of said 23 Road; thence S89°56'47"W a distance of 20.00 feet to a point on a line being 10.00 feet East of and parallel with the West line Northwest Quarter of the Northwest Quarter (NW 1/4 NW 1/4) of said Section 17; thence N00°03'13"W along said West line a distance of 115.03 feet to a point on the North line of said NW 1/4 NW 1/4; thence N00°03'06"E along a line being 10.00 feet East of and parallel with the West line of the Southwest Quarter of the Southwest Quarter (SW 1/4 SW 1/4) of said Section 8 a distance of 1319.10 feet to a point on the North line of said SW 1/4 SW 1/4; thence S89°57'56"E along said North line a distance of 20.00 feet, more or less, to the Point of Beginning.

ABBRE VIATIO P.O.C. P.O.B. R.O.W. SEC. TWP. RGE. U.M. NO. SQ. FT. Δ= RAD AL CHL CHP	POINT OF COMMENCEMENT POINT OF BEGINNING RIGHT OF WAY SECTION TOWNSHIP RANGE UTE MERIDIAN NUMBER SQUARE FEET CENTRAL ANGLE RADIUS ARC LENGTH CHORD LENGTH
RGE.	RANGE
NO.	NUMBER
SQ. FT.	
∆=	CENTRAL ANGLE
RAD	RADIUS
AL	ARC LENGTH
CHL	CHORD LENGTH
CHB	CHORD BEARING
BLK	BLOCK
PB	PLAT BOOK
BK	BOOK
PG	PAGE

The Description(s) contained herein have been derived from subdivision plats and deed descriptions as they appear in the office of the Mesa County Clerk and Recorder. This plat does not constitute a legal survey, and is not intended to be used as a means for establishing or verifying property boundary lines.

13072400.tif



SENATORE ANNEXATION NO. 2