CITY OF GRAND JUNCTION, COLORADO

ORDINANCE NO. 4169

AN ORDINANCE ANNEXING TERRITORY TO THE CITY OF GRAND JUNCTION, COLORADO

CUNNINGHAM INVESTMENT ANNEXATION NO. 1

APPROXIMATELY 0.05 ACRES

INCLUDING A PORTION OF THE E ½ ROAD RIGHT-OF-WAY

WHEREAS, on the 21st day of November, 2007, the City Council of the City of Grand Junction considered a petition for the annexation of the following described territory to the City of Grand Junction; and

WHEREAS, a hearing on the petition was duly held after proper notice on the 16th day of January, 2008; and

WHEREAS, the City Council determined that said territory was eligible for annexation and that no election was necessary to determine whether such territory should be annexed;

NOW, THEREFORE, BE IT ORDAINED BY THE CITY COUNCIL OF THE CITY OF GRAND JUNCTION, COLORADO:

That the property situate in Mesa County, Colorado, and described to wit:

CUNNINGHAM INVESTMENT ANNEXATION NO. 1

A certain parcel of land located in the Southwest Quarter of the Northeast Quarter (SW 1/4 NE 1/4) and the Northwest Quarter of the Southeast Quarter (NW 1/4 SE 1/4) of Section 22, Township 11 South, Range 101 West of the 6th Principal Meridian, County of Mesa, State of Colorado and being more particularly described as follows:

COMMENCING at the Southwest corner of the Northeast Quarter (NE 1/4) of said Section 22 and assuming the South line of the NE 1/4 of said Section 22 bears N 89°30'14" W with all other bearings contained herein being relative thereto; thence from said Point of Commencement, S 89°30'14" E along the South line of the NE 1/4 of said Section 22 a distance of 40.00 feet to the POINT OF BEGINNING; thence from said Point of Beginning, N 00°02'05" E along the East line of Reinking Annexation No. 2, City of Grand Junction Ordinance No. 3254 a distance of 20.00 feet to a point on the North right of way for E-1/2 Road; thence S 89°30'14" E along said North right of way, a

distance of 90.00 feet; thence S $00^{\circ}29'46''$ W a distance of 20.00 feet to a point on the South line of the NE 1/4 of said Section 22; thence N $89^{\circ}30'14''$ W along said South line, a distance of 79.64 feet; thence S $00^{\circ}29'46''$ W a distance of 25.00 feet to a point on the South right of way for E-1/2 Road; thence N $89^{\circ}30'14''$ W along said South right of way, a distance of 10.00 feet to a point on the East line of said Reinking Annexation No. 2; thence N $00^{\circ}02'05''$ E along said East line (also being the East right of way for 20-1/2 Road) a distance of 25.00 feet, more or less, to the Point of Beginning.

CONTAINING 2,051 Square Feet or 0.05 Acres, more or less, as described.

Be and is hereby annexed to the City of Grand Junction, Colorado.

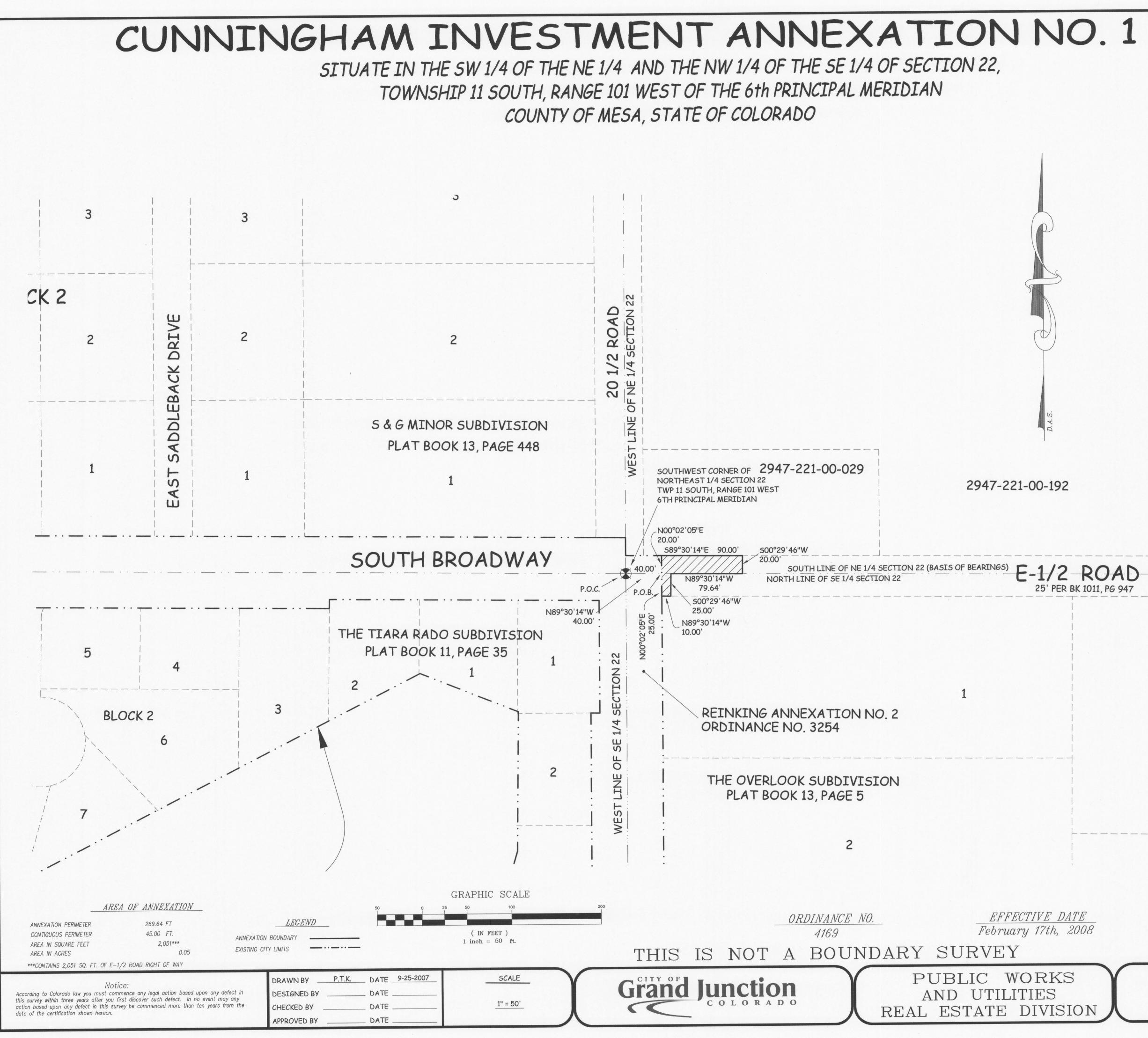
INTRODUCED on first reading on the 21st day of November, 2007 and ordered published.

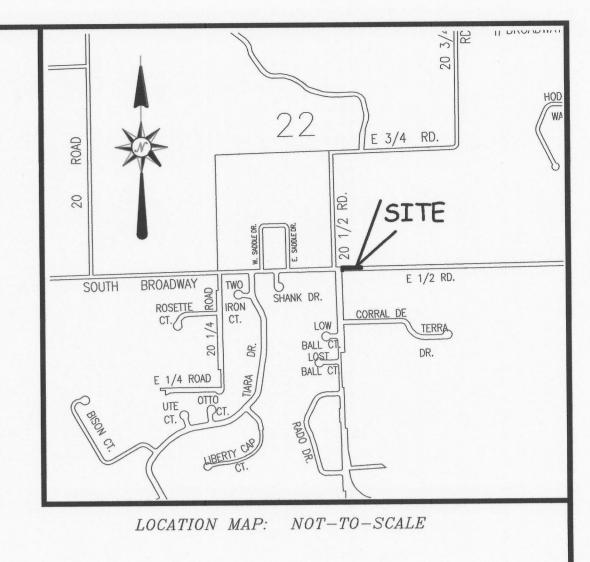
ADOPTED on second reading the 16th day of January, 2008.

Attest:

/s/: James J. Doody President of the Council

/s/: Stephanie Tuin City Clerk

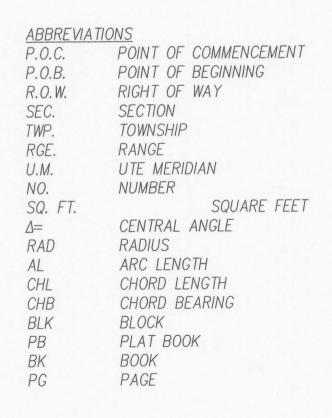




LEGAL DESCRIPTION

A certain parcel of land located in the Southwest Quarter of the Northeast Quarter (SW 1/4 NE 1/4) and the Northwest Quarter of the Southeast Quarter (NW 1/4 SE 1/4) of Section 22, Township 11 South, Range 101 West of the 6th Principal Meridian, County of Mesa, State of Colorado and being more particularly described as follows:

COMMENCING at the Southwest corner of the Northeast Quarter (NE 1/4) of said Section 22 and assuming the South line of the NE 1/4 of said Section 22 bears N 89°30'14" W with all other bearings contained herein being relative thereto; thence from said Point of Commencement, 5 89°30'14" E along the South line of the NE 1/4 of said Section 22 a distance of 40.00 feet to the POINT OF BEGINNING; thence from said Point of Beginning, N 00°02'05" E along the East line of Reinking Annexation No. 2, City of Grand Junction Ordinance No. 3254 a distance of 20.00 feet to a point on the North right of way for E-1/2 Road; thence 5 89°30'14" E along said North right of way, a distance of 90.00 feet; thence 5 00°29'46" W a distance of 20.00 feet to a point on the South line of the NE 1/4 of said Section 22; thence N 89°30'14" W along said South line, a distance of 79.64 feet; thence S 00°29'46" W a distance of 25.00 feet to a point on the South right of way for E-1/2 Road; thence N 89°30'14" W along said South right of way, a distance of 10.00 feet to a point on the East line of said Reinking Annexation No. 2; thence N 00°02'05" E along said East line (also being the East right of way for 20-1/2 Road) a distance of 25.00 feet, more or less, to the Point of Beginning.



The Description(s) contained herein have been derived from subdivision plats and deed descriptions as they appear in the office of the Mesa County Clerk and Recorder. This plat does not constitute a legal survey, and is not intended to be used as a means for establishing or verifying property boundary lines.

PETER T. KRICK, PLS No. 32824 Professional Land Surveyor for the City of Grand Junction DATE: January 23rd, 2008

CUNNINGHAM INVESTMENT ANNEXATION NO. 1



13074900.pdf