### **CITY OF GRAND JUNCTION, COLORADO**

#### ORDINANCE NO. 4332

#### AN ORDINANCE ANNEXING TERRITORY TO THE CITY OF GRAND JUNCTION, COLORADO

#### NORTHWEST GJ ANNEXATION NO. 1

#### **APPROXIMATELY 45.52 ACRES**

#### LOCATED EAST OF 860 21 ROAD, ALONG 21 1/2 ROAD

**WHEREAS**, on the 7th day of January, 2009, the City Council of the City of Grand Junction considered a petition for the annexation of the following described territory to the City of Grand Junction; and

**WHEREAS**, a hearing on the petition was duly held after proper notice on the 4<sup>th</sup> day of March, 2009; and

**WHEREAS**, the City Council determined that said territory was eligible for annexation and that no election was necessary to determine whether such territory should be annexed;

#### NOW, THEREFORE, BE IT ORDAINED BY THE CITY COUNCIL OF THE CITY OF GRAND JUNCTION, COLORADO:

That the property situated in Mesa County, Colorado, and described to wit:

Northwest GJ Annexation No. 1

A certain parcel of land located in the Northwest Quarter (NW 1/4), Southwest Quarter (SW 1/4), and the Southeast Quarter (SE 1/4) of Section 25, Township One North, Range Two West of the Ute Principal Meridian, County of Mesa, State of Colorado and being more particular described as follows:

Beginning at the Southeast corner of the SE 1/4 NW 1/4 of said Section 25 and assuming the South line of the SE 1/4 NW 1/4 of said Section 25 to bear N89°52'45"W with all bearings contained herein relative thereto; thence S89°54'23"E a distance of 40.00 feet along the South line of the SW 1/4 NE 1/4 of said Section 25; thence S00°00'45"W a distance of 155.02 feet along a line being 40.00 feet East of and parallel with the East line of the NE 1/4 SW 1/4 of said Section 25 to the Northeast corner of Kelly Annexation No. 3, Ordinance No. 3991, City of Grand Junction; thence N89°52'43"W a distance of 80.00 feet along the Northerly line of said Kelly Annexation

No. 3; thence N00°00'45" E a distance of 155.00 feet along a line being 40.00 feet West of and parallel with the East line of the NE 1/4 SW 1/4 of said Section 25 to a point on the South line of the SE 1/4 NW 1/4 of said Section 25; thence N89°52'45"W a distance of 1284.66 feet along the South line of the SE 1/4 NW 1/4 of said Section 25 said line also being the North line of said Kelley Annexation No. 3 to the Southwest corner of the SE 1/4 NW 1/4 of said Section 25; thence N89°52'42"W a distance of 167.07 feet along the South line of the SW 1/4 NW 1/4 of said Section 25, said line also being the North line of HDP Investment Group Annexation, Ordinance No. 4113, City of Grand Junction; thence N00°00'36"E a distance of 1321.21 feet to a point on the North line of the SW 1/4 NW 1/4 of said Section 25; thence S89°52'22"E a distance of 166.87 feet along the North line of the SW 1/4 NW 1/4 of said Section 25 to the Northwest corner of the SE 1/4 NW 1/4 of said Section 25; thence S89°52'22"E a distance of 1324.47 feet along the North line of the SE 1/4 NW 1/4 of said Section 25 to the Northeast corner of the SE 1/4 NW 1/4 of said Section 25; thence S00°00'27"E a distance of 1321.06 feet along the East line of the SE 1/4 NW 1/4 of said Section 25 to the Southeast corner of the SE 1/4 NW 1/4 of said Section 25, said point also being the Point of Beginning.

Said parcel contains 45.52 acres (1,982,924.35 sq. ft.), more or less, as described.

Be and is hereby annexed to the City of Grand Junction, Colorado.

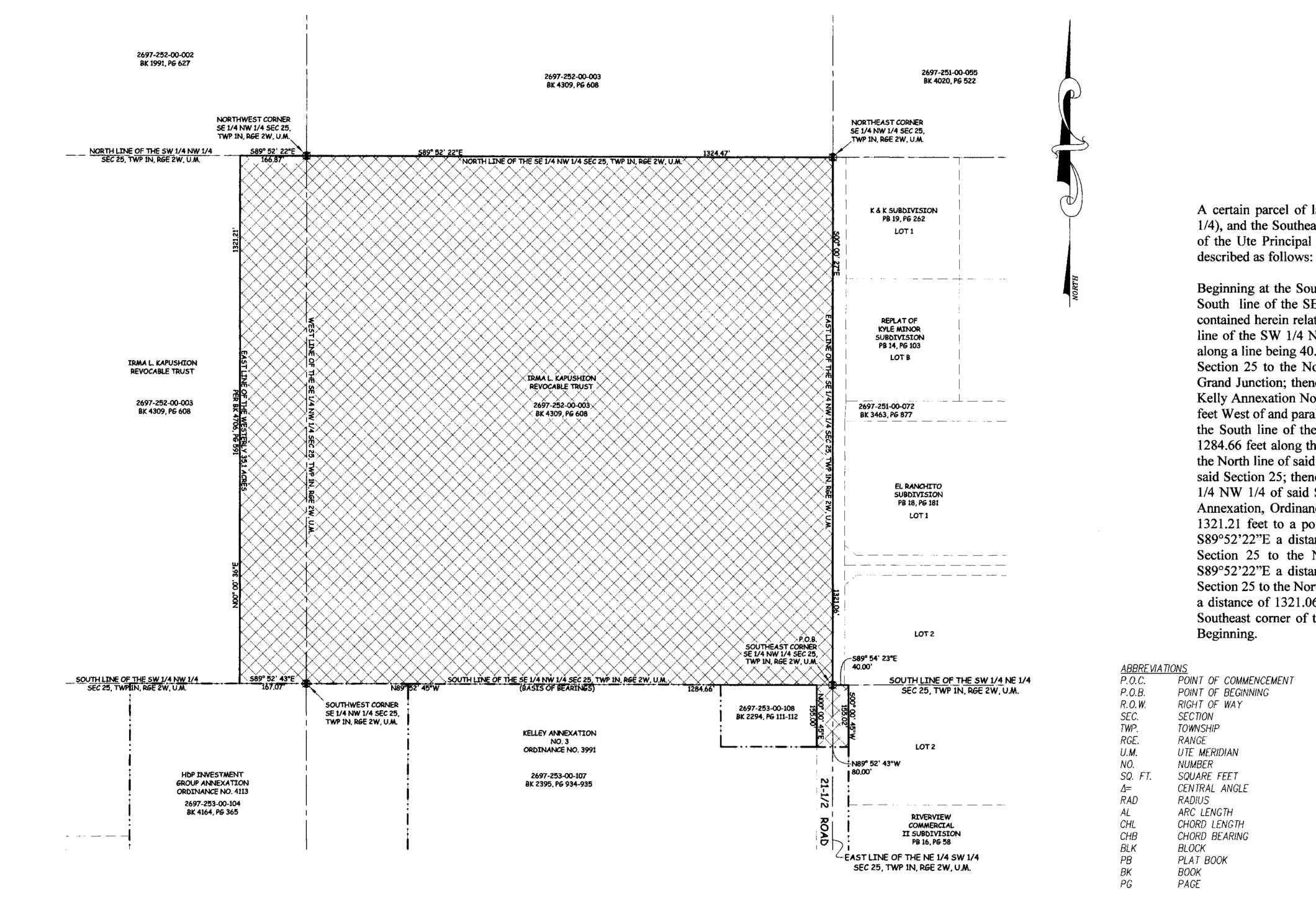
**INTRODUCED** on first reading on the 7<sup>th</sup> day of January, 2009 and ordered published.

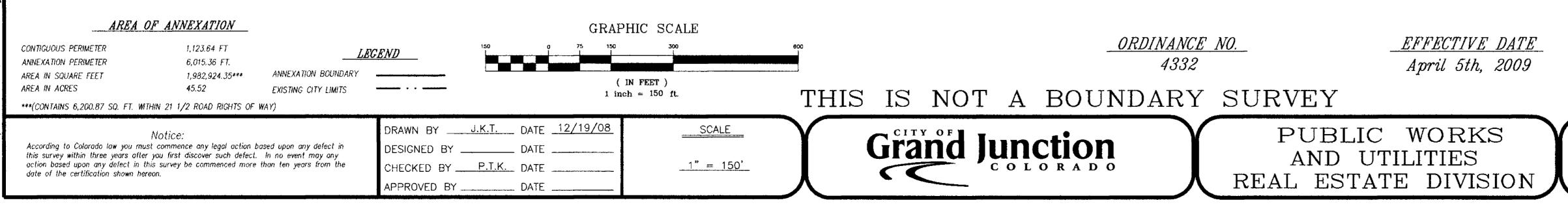
**ADOPTED** on second reading the 4<sup>th</sup> day of March, 2009.

Attest:

/s/: Gregg Palmer President of the Council

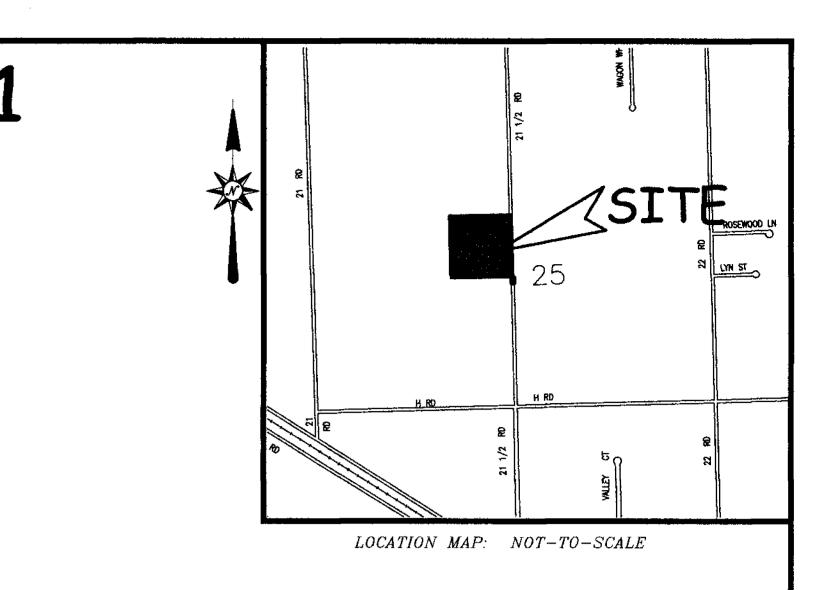
/s/: Stephanie Tuin City Clerk





# NORTHWEST GJ ANNEXATION NO. 1

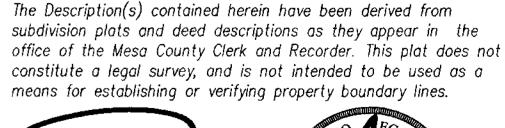
SITUATE IN THE NW 1/4, SW 1/4, AND THE SE 1/4 OF SECTION 25, TWP 1N, RGE 2W, U.M., COUNTY OF MESA, STATE OF COLORADO



## LEGAL DESCRIPTION

A certain parcel of land located in the Northwest Quarter (NW 1/4), Southwest Quarter (SW 1/4), and the Southeast Quarter (SE 1/4) of Section 25, Township One North, Range Two West of the Ute Principal Meridian, County of Mesa, State of Colorado and being more particular

Beginning at the Southeast corner of the SE 1/4 NW 1/4 of said Section 25 and assuming the South line of the SE 1/4 NW 1/4 of said Section 25 to bear N89°52'45"W with all bearings contained herein relative thereto; thence S89°54'23"E a distance of 40.00 feet along the South line of the SW 1/4 NE 1/4 of said Section 25; thence S00°00'45"W a distance of 155.02 feet along a line being 40.00 feet East of and parallel with the East line of the NE 1/4 SW 1/4 of said Section 25 to the Northeast corner of Kelly Annexation No. 3, Ordinance No. 3991, City of Grand Junction; thence N89°52'43"W a distance of 80.00 feet along the Northerly line of said Kelly Annexation No. 3; thence N00°00'45"E a distance of 155.00 feet along a line being 40.00 feet West of and parallel with the East line of the NE 1/4 SW 1/4 of said Section 25 to a point on the South line of the SE 1/4 NW 1/4 of said Section 25; thence N89°52'45"W a distance of 1284.66 feet along the South line of the SE 1/4 NW 1/4 of said Section 25 said line also being the North line of said Kelley Annexation No. 3 to the Southwest corner of the SE 1/4 NW 1/4 of said Section 25; thence N89°52'42"W a distance of 167.07 feet along the South line of the SW 1/4 NW 1/4 of said Section 25, said line also being the North line of HDP Investment Group Annexation, Ordinance No. 4113, City of Grand Junction; thence N00°00'36"E a distance of 1321.21 feet to a point on the North line of the SW 1/4 NW 1/4 of said Section 25; thence S89°52'22"E a distance of 166.87 feet along the North line of the SW 1/4 NW 1/4 of said Section 25 to the Northwest corner of the SE 1/4 NW 1/4 of said Section 25; thence S89°52'22"E a distance of 1324.47 feet along the North line of the SE 1/4 NW 1/4 of said Section 25 to the Northeast corner of the SE 1/4 NW 1/4 of said Section 25; thence S00°00'27"E a distance of 1321.06 feet along the East line of the SE 1/4 NW 1/4 of said Section 25 to the Southeast corner of the SE 1/4 NW 1/4 of said Section 25, said point also being the Point of



No. 32824 PETER T. KRICK, PLS No. 32824 3-6-09 Professional Land Surveyor for the City of Grand Junction DATE: March 6th, 2009