**CITY OF GRAND JUNCTION, COLORADO** 

PAGE DOCUMENT

#### **ORDINANCE NO. 4469**

#### AN ORDINANCE ANNEXING TERRITORY TO THE CITY OF GRAND JUNCTION, COLORADO

#### HATCH ANNEXATION

#### **APPROXIMATELY 4.39 ACRES**

### LOCATED AT 2063 S. BROADWAY

**WHEREAS**, on the 2<sup>nd</sup> day of May, 2011, the City Council of the City of Grand Junction considered a petition for the annexation of the following described territory to the City of Grand Junction; and

**WHEREAS**, a hearing on the petition was duly held after proper notice on the 13<sup>th</sup> day of June, 2011; and

**WHEREAS**, the City Council determined that said territory was eligible for annexation and that no election was necessary to determine whether such territory should be annexed;

# NOW, THEREFORE, BE IT ORDAINED BY THE CITY COUNCIL OF THE CITY OF GRAND JUNCTION, COLORADO:

That the property situate in Mesa County, Colorado, and described to wit:

#### HATCH ANNEXATION

A certain parcel of land lying in the Northwest Quarter of the Northeast Quarter (NW 1/4 NE 1/4) of Section 27, Township 11 South, Range 101 West of the 6<sup>th</sup> Principal Meridian, County of Mesa, State of Colorado and being more particularly described as follows:

ALL of the plat of Replat of the Fairway, as same is recorded in Plat Book 13, Page 243, Public Records of Mesa County, Colorado, LESS HOWEVER, Lots 1 through 6 inclusive of Block One and all of Tract A, TOGETHER WITH, all the lands lying East of said Replat of the Fairway; North of the Northerly limits of the Tiara Rado Golf Course Annexation, City of Grand Junction Ordinance No. 2982, as same is recorded in Book 2305, Page 834, Public Records of Mesa County, Colorado; West of the Westerly limits of the South Camp Annexation, City of Grand Junction Ordinance No. 2759, as same is recorded in Book 2092, Page 214, Public Records of Mesa County, Colorado; and South of the North line of the NW 1/4 NE 1/4 of said Section 27.

CONTAINING 191,429 Square Feet or 4.39 Acres, more or less, as described.

Be and is hereby annexed to the City of Grand Junction, Colorado.

**INTRODUCED** on first reading on the 2<sup>nd</sup> day of May, 2011 and ordered published in pamphlet form.

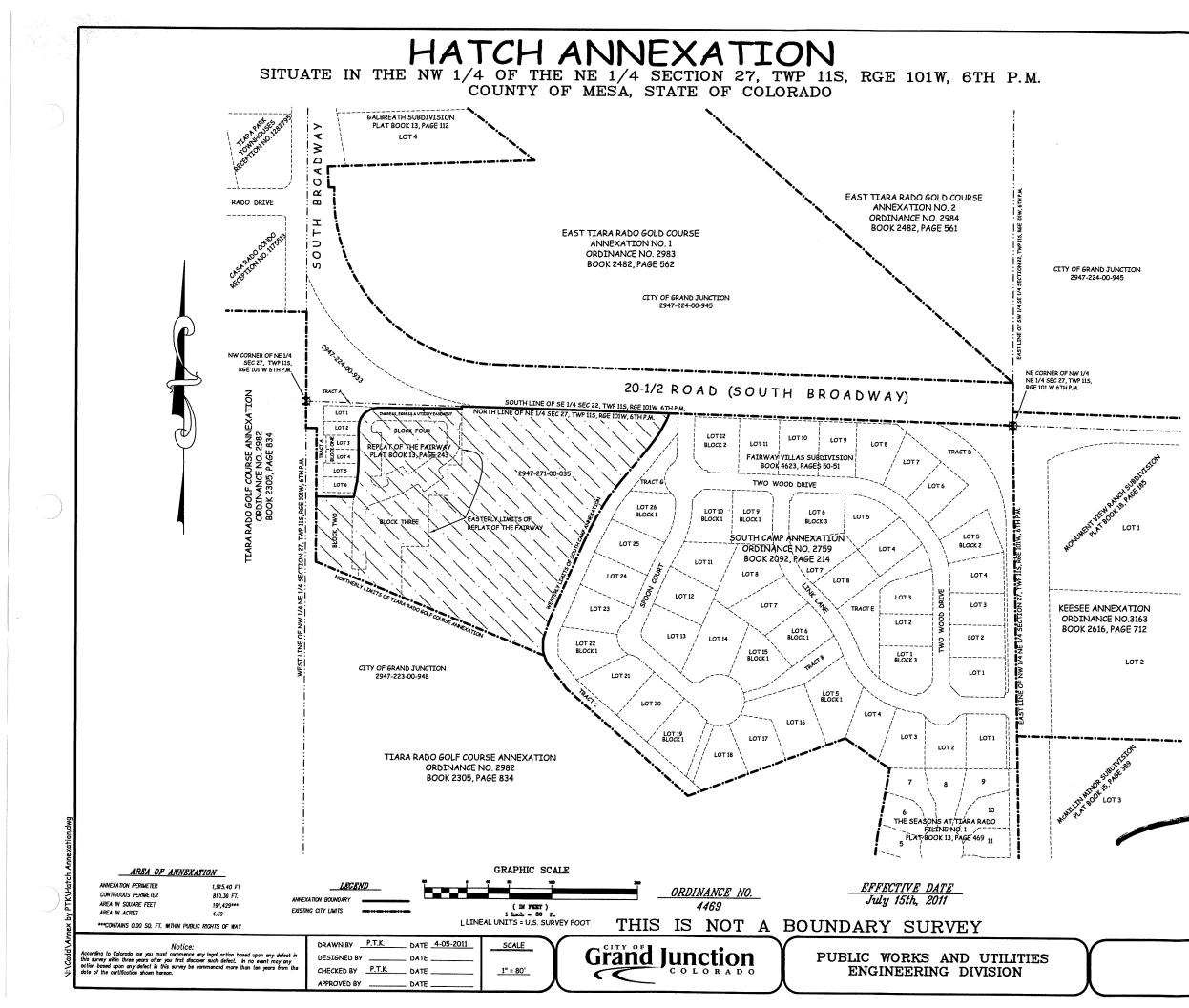
**PASSED and ADOPTED** on second reading the 13<sup>th</sup> day of June, 2011 and ordered published in pamphlet form.

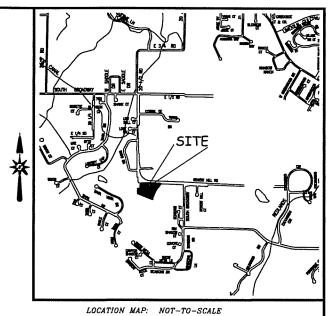
Attest:

enno

President of the Council

Deputy City Clerk GRAND 11



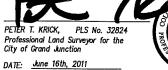


#### DESCRIPTION

A certain parcel of land lying in the Northwest Quarter of the Northeast Quarter (NW 1/4 NE 1/4) of Section 27, Township 11 South, Range 101 West of the 6th Principal Meridian, County of Mesa, State of Colorado and being more particularly described as follows:

ALL of the plat of Replat of the Fairway, as same is recorded in Plat Book 13, Page 243, Public Records of Mesa County, Colorado, LESS HOWEVER, Lots 1 through 6 inclusive of Block One and all of Tract A, TOGETHER WITH, all the lands lying East of said Replat of the Fairway: North of the Northerly limits of the Tiara Rado Golf Course Annexation, City of Grand Junction Ordinance No. 2982, as same is recorded in Book 2305, Page 834, Public Records of Mesa County, Colorado; West of the Watterhy Limits of the Saith Course Annexation, City of Grand Junction City of Grand Junction Public City of Grand Junction City of Grand Junction City of Book 2305, Page 834, Public Records of Mesa County, Colorado; West of the Saith Course Annexation, City of Grand Junction City of City of City of Different Public Records of Mesa County, Colorado; West of the Saith Course Annexation, City of Grand Junction City of Cit Westerly limits of the South Camp Annexation, City of Grand Junction Ordinance No. 2759, as same is recorded in Book 2092, Page 214, Public Records of Mesa County, Colorado; and South of the North line of the NW 1/4 NE 1/4 of said Section 27.

ABBREVIATIO	<u>NS</u>
P.O.C.	POINT OF COMMENCEMENT
P.O.B.	POINT OF BEGINNING
R.O.W.	RIGHT OF WAY
SEC.	SECTION
TWP.	TOWNSHIP
RGE.	RANGE
Р.М.	PRINCIPAL MERIDIAN
NO.	NUMBER
SQ. FT.	SQUARE FEET
∆==	CENTRAL ANGLE
RAD	RADIUS
AL	ARC LENGTH
CHL	CHORD LENGTH
CHB	CHORD BEARING
BLK	BLOCK
PB	PLAT BOOK
BK	BOOK
PG	PAGE



## HATCH ANNEXATION