POD82DDA

TYPE OF RECORD: PERMANENT

CATEGORY OF RECORD: CONTRACT

NAME OF CONTRACTOR: DOWNTOWN DEVELOPMENT AUTHORITY

(DDA)

SUBJECT/PROJECT: PLAN OF DEVELOPMENT

CITY DEPARTMENT: GRAND JUNCTION DOWNTOWN

DEVELOPMENT AUTHORITY

YEAR: 1982

EXPIRATION DATE: NONE

DESTRUCTION DATE: NONE

Grand Junction Downtown Development Authority

200 North Sixth Street, Suite 204 P.O. Box 296 Grand Junction, Colorado 81502 Phone (303) 245-2926

DOWNTOWN DEVELOPMENT AUTHORITY

PLAN OF DEVELOPMENT

FOR GRAND JUNCTION, COLORADO

Including The Designation Of
Commercial Renovation Districts
And A Plan Of Development Area
Within Which
Tax Increment Financing Will Be Utilized

PREPARED BY:
Grand Junction
Downtown Development Authority

DERIVED FROM:

The Grand Junction Downtown

Development Strategy

Prepared By The Consulting Firm

Of Johnson, Johnson & Roy, Inc.

Ann Arbor, Michigan



EFFECTIVE DATE: DECEMBER 16, 1981

CERTIFIED RECORD

OF

PROCEEDINGS

OF

THE CITY COUNCIL

OF

THE CITY OF GRAND JUNCTION, COLORADO

RELATING TO

A RESOLUTION

APPROVING

 \overline{y}

PLAN OF DEVELOPMENT

FOR

GRAND JUNCTION, COLORADO, DOWNTOWN DEVELOPMENT AUTHORITY

STATE OF COLORADO)

COUNTY OF MESA) ss.

CITY OF GRAND JUNCTION)

The City Council of the City of Grand Junction, Colorado, held a regular meeting open to the public at the Council Chambers at City Hall, 250 North Fifth Street, Grand Junction, Colorado, on Wednesday, the 16th day of December, 1981, at the hour of 7:30 p.m.

The following members of the City Council, constituting a quorum thereof, were present:

Name	<u>Title</u>
Louis R. Brach	President
Frank Dunn	President Pro-Tem
Gary Lucero	Member
Karl Johnson	Member
Robert Holmes	Member
Betsy Clark	Member

The following members of the City' Council were absent:

None		
	×	

The following persons were also present:

Neva B. Lockhart, City Clerk

James E. Wysocki, City Manager

Gerald J. Ashby, City Attorney

The President declared that this was the time and place for a public hearing on the proposed Plan of Development for Grand Junction, Colorado, Downtown Development Authority.

The City Clerk reported that a notice of this hearing in the form required by Section 31-25-807(4)(c), Colorado Revised Statutes 1973, as amended, was given by publication once by one publication during the week immediately preceding this hearing in The Daily Sentinel, Grand Junction, Colorado, a newspaper having a general circulation in the City. The form of the notice and the proof of publication thereof were approved by the City Council and are attached hereto as pages 16 and 17, respectively.

Thereupon all persons having comments on the proposed Plan of Development we afforded the opportunity to be heard. The names of such persons and the substance of their remarks are as follows:

Thereupon, Council Member Holmes introduced and moved the adoption of the following Resolution:

RESOLUTION

A RESOLUTION APPROVING A PLAN OF DEVELOPMENT FORGRAND JUNCTION, COLORADO, DOWNTOWN DEVELOPMENT AUTHORITY.

WHEREAS, Grand Junction, Colorado, Downtown Development Authority (the Authority) has studied conditions within the central business district of the City of Grand Junction (the City); and

WHEREAS, said study has resulted in the preparation of a Downtown Development Strategy; and

WHEREAS, the Authority is authorized to plan and propose public facilities and other improvements to public and private property of all kinds which will aid and improve the downtown development area; and

WHEREAS, Johnson, Johnson & Roy, Inc., authors of the Downtown Development Strategy reported therein that blight exists within the downtown development area; and

WHEREAS, the plan of development attached hereto as Exhibit

A (the Plan of Development) was presented to the Board of

Directors of the Authority for its consideration; and

WHEREAS, Mesa County Valley School District No. 51, within which the entire plan of development area (the Plan of Development Area) designated in the Plan of Development lies, was permitted to participate in an advisory capacity with respect to the inclusion in the Plan of Development of the provision for the utilization of tax increment financing; and

WHEREAS, the Authority held a public meeting on the Plan of Development on November 13, 1981, which meeting was preceded by a notice of the meeting published in The Daily Sentinel on November 11, 1981; and

WHEREAS, the Authority adopted the Plan of Development by resolution on December 2, 1981; and

WHEREAS, the Plan of Development was presented to the City Council (the City Council) on December 2, 1981, at which time the City Council referred the Plan of Development to the City Planning Commission for its review and recommendations; and

WHEREAS, the Planning Commission has made written its recommendations to the City Council concerning the Plan of Development, which recommendations are attached hereto at page 18; and

WHEREAS, a notice of a public hearing before the City

Council was given by publication once by one publication during

the week immediately preceding the hearing in The Daily

Sentinel, a newspaper having a general circulation in the City,

on December 11, 1981; and

WHEREAS, a public hearing was held before the City Council on December 16, 1981, wherein comments were taken from those in attendance concerning the Plan of Development; and

WHEREAS, the City Council has been adequately informed in this matter because of public input prior to the completion of the Plan of Development, the public hearing on the Plan of Development, the evidence presented in the Downtown Development Stategy and the Plan of Development, a review of the Grand

Junction Downtown Development Plan Information Base, and the personal knowledge of the members of the City Council,

NOW, THEREFORE, BE IT RESOLVED BY THE CITY COUNCIL OF THE CITY OF GRAND JUNCTION, COLORADO, THAT:

Section 1. The City Council hereby finds and determines as follows:

- A) There is a presence of a substantial number of deteriorated or deteriorating structures within the Authority as shown by:
- approximately 85% are 30 or more years old, and although generally sound, they will require various amounts of renovation to meet present fire and building codes;
- vacant, and therefore deteriorating from lack of use, located at the southeast corner of Fifth and Main, the northwest corner of Fourth and Main, the southeast corner of Third and Main and the middle of the block between Second and Third on Main; and
- 3) Approximately 18.8% of the retail space available is vacant, even though demand is high in areas outside the central business districts;
- B) There is a predominance of defective or inadequate street layout as shown by:
- 1) The lack of adequate long-term parking because of time limits on meters; and
- 2) The existence of one-way streets on Rood and Colorado and Fourth and Fifth, which cause drivers to travel

from four to six blocks out of their way to reach desired destinations because of the effect of the one-way streets combined with the effect of restricted turning intersections on Main Street; and

- 3) An under-utilization of parking areas to the south of Main Street while the parking areas to the north of Main Street are over-utilized;
- C) There exists faulty lot layout in relation to size, adequacy, accessibility or usefulness as shown by:
- l) The lot and block layout in the downtown area developed at an early date and resulted in long, narrow lots with the average lot being 25 feet by 125 feet; a size not compatible with modern architectural approaches;
- 2) Although west of Seventh Street significant pieces of land have been aggregated for potential development, many potential development sites are still held by a number of individual owners, including trusts and estates, and are subdivided by alleys and streets making it difficult to consolidate the needed land for redevelopment;
- 3) Of land within the Authority, between one-third and one-half is publicly owned and used for streets, alleys or public buildings, and, therefore, not available for private use and redevelopment;
- D) There exists deterioration of site or other improvements as shown by:

- 1) Sidewalk repairs are necessary within the area.
- 2) There are deteriorating underdrains in the Shopping Park along Main Street from Third to Fifth Streets;
- 3) Foundation work on some of the older buildings has deteriorated in the past or is presently in a deteriorated condition, thereby making these buildings more susceptible to damage;
 - E) Unsanitary or unsafe conditions exist as shown by:
- downtown area have the potential to back up into the drains of property owners after extreme rains, thereby creating an unsanitary condition;
- 2) Older buildings are located near railroad property which encourages transients to seek shelter in or around such older buildings;
- 3) There is a need to improve and upgrade utilities and sewers in the downtown area before any major redevelopment, for the present system would not be adequate under increased use:
- major delivery and service routes; however, heavy pedestrain traffic has been encouraged by the use of walkthroughs at the U.S. Bank Building and on the north side of the 600 block of Main Street, and by the placement of parking areas across an alley from business establishments. Many business have

encouraged the use of back doors as the most direct entrace from a parking area to their establishment. However, the alley surfaces are not adapted to pedestrian travel; there are no crosswalks, the lighting at night is inadequate, and during business hours, there is a flow of both delivery trucks and trash collection trucks which pose a potential threat to pedestrians.

- 5) The presence of older buildings and their ornate building facades encourage pigeons to nest in and around these buildings causing unsanitary conditions to exist around such nesting sites.
- 6) The alleys are used for utilities upon poles, and this factor, combined with the lack of adequate lighting at night, can encourage burglars to gain access to building roofs by climbing these utility poles.
- F) There exist conditions which endanger life or property by fire or other causes as shown by:
- The use of second stories of buildings as storage areas; and
- 2) The density of buildings of an older nature along Main Street which increases the opportunity for fire spreading from one building to another because of the lack of adequate fire walls in the design of older buildings.
- 3) There are no north/south water mains on Second, Third and Fourth, and the east/west mains on Grand, White and Rood are no larger than 6 inches, thereby providing

limited supplies

Section 2. The City Council hereby finds and determines that there is a deterioration of property values or structures within the Authority as shown by:

- A) A decrease in sales tax revenue in the central downtown area along both sides of Main Street from \$408,088 in 1979 to \$384,140 in 1980, and \$304,338 in 1981 (in the first eight months of the year); and
- B) A decrease in the total assessed valuation of the Authority of 9.02% within the last year despite approximately a 6% increase in the size of the Authority because of recent inclusions.

Section 3. Based upon the foregoing, the City Council hereby finds and determines that there exists blight in the Authority within the meaning of Section 31-25-802(1.5), Colorado Revised Statutes 1973, as amended, and that there is a need to take corrective measures in order to halt or prevent the growth of blighted areas within the Plan of Development Area and the commercial renovation districts designated in the Plan of Development.

Section 4. The City Council hereby finds and determines that the approval of the Plan of Development will serve a public use; will promote the health, safety, prosperity, security, and general welfare of the inhabitants of the City and of its central business district; will halt or prevent the deterioration of property values or structures within said

central business district; will halt or prevent the growth of blighted areas within said district; and will assist the City and the Authority in the development and redevelopment of said district and in the overall planning to restore or provide for the continuance of the health thereof; and will be of special benefit to the property within the boundaries of the Authority.

Section 5. The Plan of Development is hereby approved by the City Council, and the Authority is hereby authorized to undertake development projects as described in the Plan of Development.

Section 6. The City Council hereby finds and determines that the Plan of Development will afford maximum opportunity, consistent with the sound needs and plans of the City as a whole, for the development or redevelopment of the Plan of Development Area and the commercial renovation districts designated therein by the Authority and by private enterprise.

Section 7. In accordance with the Plan of Development, there is hereby designated the Plan of Development Area (the boundaries of which are described with particularity on page 9 of the Plan of Development), in connection with which tax increment financing shall be utilized as provided in Section 31-25-807, Colorado Revised Statutes 1973, as amended, for the purposes specified in the Plan of Development.

Section 8. There is hereby created a separate special fund of the City designated as the "Tax Increment Fund" into which shall be deposited the ad valorem and municipal sales tax

increment funds described in Section 31-25-807, Colorado Revised Statutes 1973, as amended, derived from and attributable to development and redevelopment within the Plan of Development Area. Said funds shall be held, invested, reinvested and applied as permitted by law. For the purpose of ascertaining the amount of funds to be deposited in the Tax Increment Fund as provided by law, the County Assessor is hereby requested to certify to the City Council on or before December 31, 1981, the valuation for assessment of the Plan of Development Area as of the effective date of this Resolution. For the same purpose, the City Finance Director is hereby directed to certify to the City Council on or before April 1, 1982, the amount of municipal sales taxes collected within the Plan of Development Area for the period from December 1, 1980, to November 30, 1981.

Section 9. Those parcels described on page 12 of the Plan of Development are a part of a development or redevelopment area designated by the City Council pursuant to Section 39-5-105, Colorado Revised Statutes 1973, as amended, and commercial buildings or structures on such parcels are therefore entitled to the benefits granted under said statute.

Section 10. No public servant of the City who is authorized to take part in any manner in preparing, presenting, or approving the Plan of Development or any contract contemplated thereby has a potential interest in the Plan of Development or any such contract which has not been disclosed in accordance with the requirements of Section 18-8-308, Colorado Revised Statutes 1973, as amended, and no such public servant has

received any pecuniary benefit from the Plan of Development or any such contract.

Section 11. If any provision of this Resolution is judicially adjudged invalid or unenforceable, such judgment shall not affect the remaining provisions hereof, it being the intention of the City Council that the provisions hereof are severable.

Section 12. This Resolution shall be effective immediately upon its adoption and approval.

ADOPTED AND APPROVED this 16th day of December, 1981.

CITY OF GRAND JUNCTION, COLORADO

By: Janes // Dean President, City Council

(CITY) (SEAL)

ATTEST:

Steva B. Jocks City Clerk



December 12, 1981

(303) 244-1628

T0:

Grand Junction City Council

FROM:

Planning Commission of Grand Junction

SUBJECT:

Plan of Development of Grand Junction, Colorado

Downtown Development Authority

On December 2, 1981, the Grand Junction City Council, pursuant to C.R.S. 1973, \$31-25-807(4)(b), submitted the Plan of Development of the Grand Junction, Colorado, Downtown Development Authority to the Planning Commission for review and recommendations.

Because of such request, we have obtained copies of the Plan of Development for study and review and have also provided copies to the personnel of the Planning Department for their review. On December 12, 1981, the Planning Commission held a work session at which we considered the comments of the employees of the Planning Department, reviewed the Plan of Development in light of past policies for development and renovation, and considered the questions and comments of the members of the Commission. After this review, we offer the following comments and recommendations:

The Plan of Development, as presented, is a coherent and unified approach to redevelopment and renovation within the downtown area. The Plan of Development does call for certain projects that may require or result in changes in present use and zoning patterns. However, as constituted, the Plan of Development is consistent with the policies adopted by the Commission in the past.

The Plan of Development contains no redevelopment or renovation plans which are not feasible under current policies. Neither does the Plan of Development call for policies or development patterns in conflict with city-wide policies or patterns. It appears to be consistent with the Downtown Development Strategy which has been adopted as an element of the Master Plan for Grand Junction, as well as consistent with other current policies.

On the basis of this review, and the considerations expressed here, the Commission feels that it is not necessary that we specifically enumerate those areas of the Plan with which we are in agreement since the Plan of Development contains no items to which we specifically object. We, therefore, can endorse the Plan of Development as being consistent with existing city policies and recommend that the City hold a Public Hearing on the Plan of Development.

Respectfully submitted,

RESOLUTION BY THE BOARD OF DIRECTORS OF THE GRAND JUNCTION, COLORADO, DOWNTOWN DEVELOPMENT AUTHORITY ADOPTING A PLAN OF DEVELOPMENT

WHEREAS, the Grand Junction, Colorado, Downtown Development Authority has studied conditions within the central business district, pursuant to C.R.S. 1973, § 31-25-807; and

WHEREAS, such study has resulted in the preparation of a Downtown Development Strategy; and

WHEREAS, the Grand Junction, Colorado, Downtown Development Authority is authorized, pursuant to C.R.S. 1973, \$31-25-807, to plan and propose public facilities and other improvements to public and private property which will aid and improve the downtown development area; and

WHEREAS, Johnson, Johnson & Roy, Inc., authors of the Downtown Development Strategy, reported therein that areas of blight exist within the downtown area; and

WHEREAS, a plan of development has been presented to this Board for its consideration; and

WHEREAS, this Board has held a public meeting on such plan of development, which meeting was preceded by a notice of such meeting published in the Daily Sentinel on November 11, 1981, prior to such meeting; and

WHEREAS, Mesa County Valley School District #51, within which the entire area of development designated in the Plan of Development lies, has been permitted to participate in an advisory capacity with respect to the inclusion in the Plan of Development of the provision for utilization of tax increment financing; and

WHEREAS, the Board has been adequately informed in this matter because of public input prior to the completion of the plan of development, the public meeting on the proposed plan of development, the evidence presented in the Downtown Development Strategy and the plan of development, a review of the Grand Junction Downtown Development Plan Information Base,

and the personal knowledge of the members of this Board;
NOW THEREFORE BE IT RESOLVED THAT:

- 1. The Board hereby finds;
- A) There is a presence of a substantial number of deteriorated or deteriorating structures within the Downtown Development Authority as shown by:
- 1) Of the buildings within the Downtown Development Authority, approximately 85% are 30 or more years old, and although generally sound, will require various amounts of renovation to meet present fire and building codes;
- 2) There are presently older buildings that are vacant, and therefore, deteriorating from lack of use, located at the southeast corner of Fifth and Main, the northwest corner of Fourth and Main, the southeast corner of Third and Main and the middle of the block between Second and Third on Main; and
- 3) Approximately 18.8% of the retail space available is vacant, even though demand is high in areas outside the central business district;
- B) There is a predominance of defective or inadequate street layout as shown by:
- 1) The lack of adequate long-term parking because of time limits on meters; and
- 2) The existence of one-way streets on Rood and Colorado and Fourth and Fifth, which cause drivers to travel from four to six blocks out of their way to reach desired destinations because of the effect of the one-way streets combined with the effect of restricted turning intersections on Main Street; and
- south of Main Street while the parking areas to the north of Main Street are over-utilized;
- C) There exists faulty lot layout in relation to size, adequacy, accessibility or usefulness as shown by:
- developed at an early date and resulted in long, narrow lots with the average lot being 25 feet by 125 feet; a size not compatible with modern architectural approaches;

- 2) Although west of Seventh Street significant pieces of land have been aggregated for potential development, many potential development sites are still held by a number of individual owners, including trusts and estates, and are subdivided by alleys and streets making it difficult to consolidate the needed land for redevelopment;
- 3) Of land within the Downtown Development Authority, between 1/3 and 1/2 is publicly owned and used for streets, alleys, or public buildings, and, therefore, not available for private use and redevelopment;
- D) There exists deterioration of site or other improvements as shown by:
- I) There are sidewalks in a deteriorating condition on the southeast corner of Fifth and Rood and on the 200 block between Main and Colorado;
- 2) There are deteriorating underdrains in the Shopping Park along Main Street from Third to Fifth Streets;
- 3) Foundation work on some of the older buildings has deteriorated in the past or is presently in a deteriorated condition, thereby making these buildings more susceptible to damage;
 - E) Unsanitary or unsafe conditions exist as shown by:
- Combined sanitary and storm sewers in the downtown area which have the potential to back up into the drains of property owners after extreme rains, thereby creating an unsanitary condition;
- 2) Older buildings are located near railroad property which encourages transients to seek shelter in or around such older buildings;
- 3) There is a need to improve and upgrade utilities and sewers in the downtown area before any major redevelopment, for the present system would not be adequate under increased use;
- 4) The alleys in the downtown area are still major delivery and service routes; however, heavy pedestrian traffic has been encouraged by the use of walkthroughs at the U.S. Bank building and the north side of the 600 block of Main Street, and by the placement of parking areas across alleys from business establishments. Many businesses have encouraged the use of back doors as the most direct entrance from a parking

area to their establishment. However, the alley surfaces are uneven and not adapted to pedestrian travel; there are no crosswalks, the lighting at night is inadequate, and during business hours, there is a flow of both delivery trucks and trash collection trucks which pose a potential threat to pedestrians.

13

- 5) The presence of older buildings and their ornate building facades encourage pigeons to nest in and around these buildings causing unsanitary conditions to exist around such nesting sites.
- 6) The alleys are used for utilities upon poles and this factor, combined with the lack of adequate lighting at night, encourages burglars to gain access to building roofs by climbing these utility poles.
- F) There exist conditions which endanger life or property by fire or other causes as shown by:
- 1) The use of second stories of buildings as storage areas; and
- 2) The density of buildings of an older nature along Main Street which increases the opportunity for fire spreading from one building to another because of the lack of adequate firewalls and the design of older buildings; and
- 3) There are no north/south water mains on Second, Third, and Fourth and the east/west mains on Grand, White and Rood are no larger than 6 inches, thereby providing limited supplies which are not adequate under present codes for fire protection.
- 2. The Board hereby finds and determines that there is a deterioration of property values or structures within the Downtown Development Authority as shown by:
- A) A decrease in sales tax revenue in the central downtown area along both sides of Main Street from \$454,727 in 1979 to \$436,598 in 1980, and \$343,484 in 1981 for the first nine months of each year; and
- B) A decrease in the total assessed valuation of the Downtown Development Authority of 9.02% within the last year despite approximately a 6% increase in the size of the Downtown Development Authority because of recent inclusions,

- exists blight in the Downtown Development.

 C.R.S. 9 31-25-802(1.5) as amended, and that action is and prevent the growth of blighted areas and to halt of property values.
- 4. The Board hereby finds that the adoption of this Plan of Development will halt and prevent deterioration of property values and structures within the central business district, will halt and prevent the growth of blighted areas within the central business district, will assist the City of Grand Junction, Colorado, in the development and redevelopment of such central business district and in the overall planning to restore or provide for the continuance of the health thereof, and will be of especial benefit to the property within the boundaries of the Grand Junction, Colorado, Downtown Development Authority.

BE IT FURTHER RESOLVED THAT:

- 5. The Plan of Development, attached hereto and incorporated herein as Exhibit "A", is hereby adopted as the Plan of Development for the Grand Junction, Colorado, Downtown Development Authority, including those provisions designating a Plan of Development area within which tax increment financing will be utilized as described on Pages 8 through 10 and 49 through 52, of the Plan of Development, and creation of three commercial renovation districts as described on Pages 12, 47 and 52, of the Plan of Development, in which a five year tax deferral is allowed for renovation of commercial structures more than 30 years old.
- 6. Such Plan of Development shall be submitted to the City Council of Grand Junction, Colorado, with a request that they immediately submit said Plan of Development to the Planning Commission for their written recommendations; and that the City Council hold a public hearing on such Plan of Development, after public notice, and that the City Council be requested to approve such Plan of Development.
- 7. No Board member nor any employee of the Board with a specific financial interest, as defined in C.R.S. 1973, \$31-25-819, as amended, in the adoption of the Plan of Development has voted thereon or otherwise participated in its preparation or presentation or failed to make such interest known to the Board.

unenforceable, such judgment shall not the little intention of the Board that the provisions described

INTRODUCED, READ, PASSED and ADOPTED this and day of December, 1981.

Pat Gormley

Chairman of the Board Grand Junction, Colorado

Downtown Development Authority

ATTEST:

severable.

Sandra Gose

Secretary

Grand Junction, Colorado

Downtown Development Authority

Grand Junction Downtown Development Authority

200 North Sixth Street, Suite 204 P.O. Box 296 Grand Junction, Colorado 81502 Phone (303) 245-2926

EXHIBIT A

DOWNTOWN DEVELOPMENT AUTHORITY

PLAN OF DEVELOPMENT

FOR GRAND JUNCTION, COLORADO

Including The Designation Of
Commercial Renovation Districts
And A Plan Of Development Area
Within Which
Tax Increment Financing Will Be Utilized

PREPARED BY:
The Grand Junction
Downtown Development Authority



TABLE OF CONTENTS

		Page
Cover Sheet		
Table of Contents		
List of Exhibits		
Section I	Introduction and Recommendations	1
Section II	Plan of Development Area Boundaries	7
Section III	Statutory Requirements	16
Section IV	Description of Existing Conditions	20
Section V	Purpose and Objectives	25
Section VI	Plan Implementation Activities	27
Section VII	Kind, Location, and Approximate Cost of Public Facilities	35
Section VIII	Redevelopment and Renovation Project Areas	44
Section IX	Project Financing	49
Section X	Amendments to the Plan and Future Inclusions to the Downtown Development Authority District	53
Appendices		
Α.	Grand Junction Downtown Development Strategy	
в.	Information Base, Grand Junction Downtown Development Plan	
C.	Grand Junction City Council Policy Statement on Downtown Development - April 15, 1981	
D. •	National Main Street Center Resource Team Report on Grand Junction	
Е.	Letter, Police Chief, Ed Vandertook	
F.	Letter, Fire Chief, R. T. Mantlo	
G.	Letter, Public Works Director, Jim Patterson	
н.	Grand Junction Downtown Development Authority Interim Plan of Development Relating to Street Vendors	

LIST OF EXHIBITS

EXH	HIBIT	Page
λ.	Boundaries of the Grand Junction, Colorado Downtown Development Authority	8
в.	Description of the Plan of Development Area	11
c.	Description of the Commercial Renovation Districts	14
D.	Map of the Downtown Development Authority, Plan of Development Area, and Commercial Renovation Districts	15
E.	Map showing Public Improvement Project Locations	43
F.	Map of DDA Plan of Development Redevelopment Areas	48

SECTION I

INTRODUCTION AND RECOMMENDATIONS

A. INTRODUCTION

- 1. This Plan of Development is the result of the City of Grand Junction's continued interest in the revitalization of the downtown area. This interest began as early as 1962, when, in response to issues similar to today's concerns, a revitalization effort was undertaken by the City and the Main Street merchants. A General Improvement District was created to finance utilities and landscaping improvements to Main Street converting four blocks to a Shopping Park. Called Operation Foresight, this revitalization effort led to Grand Junction being named an All-American City.
- 2. These efforts were continued by the creation of the Grand Junction Downtown Development Authority (DDA) in April of 1977, by a 2 to 1 vote of the downtown electors. The Downtown Development Authority has had a full time director since February of 1980 and pursuant to C.R.S. 1973, S31-25-807, has been involved in the study and analysis of the impact of metropolitan growth upon the central business district. Studies of land use, urban design, parking, traffic and market conditions were made jointly by the City and DDA in 1980 and 1981.
- 3. As a result of such studies, a comprehensive Downtown Development Strategy was completed in November of 1981. Based upon the recommendations and evaluations contained within the Downtown Development Strategy, this Plan of Development—was devised to promote the economic growth of the area encompassed by the boundaries of the DDA and to halt deterioration of existing structures and property values.
- 4. The Plan of Development, as presented here, attempts to rely upon the strength of the central business district to finance the public facilities, renovations, and repairs necessary to revitalize the area encompassed by the DDA boundaries. Three types of financing are of

primary importance in this Plan of Development.

- 5. First, a 5 mill ad valorem tax on all taxable real and personal property within the DDA has been imposed since 1978. The proceeds from such levy are used to finance the administrative and budgeted operations of the DDA, including necessary studies and promotional activities. It is anticipated that this source of funds will continue.
- 6. Secondly, for commercial buildings which are 30 or more years old, Colorado law (C.R.S. S39-5-105, 1973 as amended) allows an owner to defer for five years the assessment of the increased value caused by improvements made for rehabilitation or renovation. This encourages the owner to rehabilitate or renovate his property when he might otherwise not have done so. To qualify for such deferral, the renovation area must be included in a plan of development approved by the governing body of the City. However, the five year deferral of assessments may not be used for property which is included in a plan of development area wherein a tax increment financing district will be used.
- 7. Third, to foster development outside the areas designated for the five year deferral on assessments but within the DDA boundary, the plan of development calls for the use of tax increment financing.
- 8. With the adoption of a plan of development for a specific plan of development area within a city, the last certified assessment of taxable property in that area is calculated and becomes the "frozen tax base". Taxes generated from that frozen base continue to be received by the individual taxing entities within the project area; taxes collected upon the incremental assessed valuation over the frozen base are received by the entity undertaking the project to pay for project costs. That entity does not have the authority to levy any additional taxes and must rely specifically on the allocation of taxes produced by growth over the base year. The amount of allocated tax increment depends upon a combination of growth in assessed valuations and tax rates of the taxing jurisdictions. Before the funds from tax increment financing may be pledged for the payment of bonds, loans or other indebtedness, such pledge must be approved by the voters of the tax increment district at a special election.

9. Additionally, municipal sales tax revenues collected from a plan of development area can be frozen at an annual level. That level is defined as total collections in the twelve calendar months preceding the effective date of the plan of development. In subsequent years municipal sales tax collections up to the base year amount will continue to flow into the city's general fund. After the base year amount has been collected, however, all or any part of the incremental amount above the base year figure can be used to pay for bonds used to finance project costs in the same way property tax increment financing is used. Sales tax increment financing is used within the same limits as property tax increment financing. The entity does not have the authority to levy any additional taxes; the amount of increment depends upon growth in retail sales, and none of the tax increment funds can be pledged until approved by the electors of the district at a special election.

The second of th

10. Revitalization of the downtown area must be a dynamic process that is flexible enough to allow for necessary changes in the plan of development. Under Colorado law, the Plan of Development may be amended by the same procedures necessary for adoption of the Plan. This provides needed flexibility for the changing downtown environment, which, at the present time, needs certain specific activities to commence if revitalization is to commence.

B. RECOMMENDATIONS

1. This Plan of Development describes the utilization of a five year property tax deferral on the increased value of commercial property due to renovation and the utilization of tax increment financing including the projects which could be funded. When adopted, this Plan will be complete and could be implemented solely with the tools described herein. However, the activities described in this Plan constitute only a few of many mechanisms that can and should be employed to effect the revitalization, of Downtown Grand Junction. The following list of recommended actions, some of which are included in this Plan and some which are taken from the City Council's Policy Statement on Downtown Development dated April 15, 1981, the Downtown Development Strategy and the National Main Street

Center Resource Team Report attached hereto as exhibits C, λ , and D, respectively, are suggested for consideration by the DDA and City Council. Each recommended action should be carefully considered to determine its effects on downtown revitalization activities, and the community generally, and if appropriate, implemented.

- 2. Continuation of the planning process for downtown redevelopment.

 Once the Downtown Development Strategy Plan is in place, specific implementation plans should be pursued including:
 - a. Design Guidelines for Downtown
 - b. Parking Management
 - c. Traffic Management
 - d. Zoning and Development Control Revisions
 - e. Housing Rehabilitation
 - f. Landscape and Street Lighting Plan
 - g. Detailed Improvement Designs
 - h. Retail Mix and Recruitment
- 3. Adopt a parking management plan and develop, adopt, and implement a parking district and a future parking development plan. Financing mechanisms for this include parking revenue bonds. In addition, a special study should be conducted to ensure that parking is provided and financed in a way amenable to downtown redevelopment.
- 4. Adopt revisions to the zoning ordinance that will combine development incentives, design guidelines and zoning regulations within a group of downtown zones. The Authority should be designated as the site plan review agency for all downtown project proposals.
 - 5. Assist the state to develop a state office building in the downtown.
- 6. Provide Industrial Development Revenue Bond financing to downtown developers for appropriate economically feasible projects in accordance with state and federal statute.
- 7. Vacate alleys to accommodate new development provided that such vacation is necessary for the successful development of a project where the developer holds title to adjacent properties and construction is imminent.
- 8. Vacate or provide air rights or easements over street rights-of-way provided such vacation, air right or easement is necessary for the

successful development of a project when the developer holds title to adjazent properties and construction is imminent.

- A. Apply for (planal and/or state (inancial assistance to complement private state) and specific state of the property of the state of
- 10. Melocate municipal utilities to accommunate now development and received to implement the agreement with Public Service Company of Colorson and Mountain Bell to underground utilities.
- 11. Designate the renovation districts delineated in the Plan as "Historic Commercial Renovation Districts" for the purposes of Section 104(f) of the Uniform Building Code, 1979 edition as adopted by the City of Grand Junction as a further incentive to renovate older buildings and reduce existing life and fire safety hazards.
- 12. Initiate redevelopment projects by obtaining control of redevelopment sites and soliciting development proposals and agreements from qualified developers to undertake priority redevelopment projects.
- 13. Extend Horizon Drive from 7th to 1st Street and upgrade Horizon Drive and 1st Streets to facilitate traffic flow.
- M. Contract with a hotel developer for the facility and food service management of Two Rivers Plaza when a hotel project is undertaken adjacent to Two Rivers.
- 15. Pursue the preliminary design and feasibility analysis on a community performing arts/civic events center for eventual location in the immediate vicinity of Two Rivers Plaza.
- 16. Adopt and implement a Traffic Circulation Improvement Plan that specifically addresses two way traffic on Rood and Colorado Avenues and Fourth and Fifth Streets, the intersection at First and Grand, turns onto and off of Main Street, access to the many destinations in the downtown and traffic traveling through the downtown to other destinations.
- 17. Pursue the completion of a citywide Master Plan that recognizes the finite limits of real estate development potential in the city and that directs and manages that development for the benefit of the entire community. The downtown is an integral part of the community and what happens in the

community as a whole and what happens in the downtown are closely linked. Planning, development controls, and growth policies should reflect an awareness of those interrelationships.

-6-

SECTION II

DESCRIPTION OF DISTRICT BOUNDARIES

The Plan of Development Area within which Tax Increment Financing will be used shall be that property included within the boundaries of the Downtown Development Authority, except for that property included within the boundaries of the Commercial Renovation District.

The boundaries of the Grand Junction Downtown Authority which are:

"Exhibit A"

The description of the Plan of Development Area within which the Tax Increment Financing will be used is:


"Exhibit B"

The description of the Commercial Renovation Districts is:

"Exhibit C"

These areas are graphically displayed on the attached map.

"Exhibit D"



Beginning at the Northwest Corner of Wilsons Subdivision of Block 2 of Mobleys Subdivision; thence East along the South right-of-way line of Grand Avenue to the North Corner point common to Lots 9 and 10 of Block 78, City of Grand Junction: thence South along the common line of Lots 9 and 10 and the common line of Lots 15 and 16 all in Block 78, City of Grand Junction, to the North right-of-way line of White Avenue; thence East to the East rightof-way line of 2nd Street; thence South to the North right-of-way line of the East-West alley in Block 98; thence East along the North line of the East-West alley Block 98; City of Grand Junction, to the West right-of-way line of 3rd Street; thence North along the West right-of-way line of 3rd Street to the South right-of-way line of Grand Avenue; thence East along the South right-of-way line of Grand Avenue to the East right-of-way line of 5th Street; thence South along the East right-of-way line of 5th Street to the North right-of-way line of the East-West alley in Block 82, City of Grand Junction, thence East to the Southwest couner of Lot 13 Block 82, City of Grand Junction; thence along the West line of Lot 13, Block 82, City of Grand Junction to the South right-of-way line of Grand Avenue; thence East along the South right-of-way line of Grand Avenue to the East line of Lot 16, Block 82, City of Grand Junction; thence South along the East line of said Lot 16 to the North right-of-way line of the East-West alley in Block 81: thence East along the North right-of-way line of the East-West alley in Block 82 and 83 to the West line of Lot 9, Block 83, City of Grand Junction; thence North along the West line of said Lot 9 to the South right-of-way line of Grand Avenue; thence East along the South right-of-way of Grand Avenue to the West right-of-Way line of 7th Street; thence South along the West rightof-way line of 7th Street to the South right-of-way line of White Avenue; thence East along the South right-of-way line of White Avenue to the West right-of-way line of the North-South alley in Block 93, City of Grand Junction; thence South along the West right-of-way line of the North-South alleys in Blocks 93, 106, 115, and 128, City of Grand Junction, to the North right-of-way Avenue to the Boutheast Cries is
west along the Southeast line of Block in the southerly projection of the fact.

Spruce Street; thence North along said East line to its Block 10, Mobley Subdivision; thence Northwesterly to a point wester 415.8 feet West and South 41003' East 68.97 feet from the Northeast Corner of the Southeast 1/4 and Southeast 1/4 of Section 15, Township 1 South, Range 1 West of the Ute Mcridian; thence North 89057' West for 271.8 feet along a line parallel to the North line of the Southeast 1/4 of the Southeast 1/4 of Section 15, Township 1 South, Range 1 West of the Ute Meridian; thence North 53003' West 16.66 feet; thence North 53003' West 70 feet to the Easterly right-of-way of the County Road to the East of the right-of-way of the Denver and Rio Grande Western right-of-way; thence Northwesterly along the Easterly right-of-way of said County Road to the South right-of-way of State Highway 340; thence Northeasterly along the Southern right-of-way of State Highway 340 to the Northwest Corner of Lot 9, Block 1, Richard D. Mobley's First Subdivision; thence South along the West line of said Lot 9 to the Southwest Corner; thence South to the center line of vacated alley; thence 25 feet East; thence North to a point 78 feet South of the North line of said Block 1; thence East to a point 7 1/2 feet West of the East line of Lot 11, Block 1, Richard D. Mobley's First Subdivision; thence North to the South right-of-way line of State Highway 340; thence along the South right-of-way line of State Highway 340 and Grand Avenue to the Point of Beginning.

However, excluding from the Downtown Development Authority of Grand Junction all of Block 5 of Richard D. Mobley's First Subdivision, and Lots 1 to 5, inclusive, of Block 4, Richard D. Mobley's First Subdivision, and Lots 12 to 16, inclusive, of Block 4, Richard D. Mobley's First Subdivision except the North 50 feet of Lots 12 to 16, exclusive of the West 15 feet of said North 50 feet of Lot 12.

And also exluding from the boundaries of the Grand Junction Downtown

Development Authority that part of Tract 8, AMENDED SURVEY OF THE LITTLE

BOOKCLIFFE RAILROAD YARDS lying South and East of a line beginning at a point

on the East line of Tract 1 of AMENDED SURVEY OF THE LITTLE BOOKLIFFE RAIL-ROAD YARDS from which the East 1/4 Corner of Section 15, Township 1 South, Range 1 West of the Ute Meridian bears North 44011' East 901.66 feet; thence North 89058' West 126.0 feet; thence South 0001' East 347.5 feet to a point on the South line of said Tract 8 which is the terminal point of said line; and also excluding from the boundaries of the Downtown Development Authority of Grand Junction, all of Tract 9 except that part of said Tract 9 included within the following described parcel:

That part of Tracts 1, 2, 3, 8, and 9 of AMENDED SURVEY OF THE LITTLE BOOKCLIFFE RAILRAOD YARDS described as follows:

Beginning at a point on the East line of said Tract 1 from which the East 1/4 Corner of Section 15, Township 1 South, Range 1 West of the Ute Meridian bears North 44°11' East 901.66 feet; thence North 89°58' West 126.0 feet; thence South 0°01' East 197.50 feet to the centerline of the railroad spur track; thence South 89°58' East 126.00 feet along said centerline; thence North 0°01' West 197.50 feet to the point of beginning.

TOGETHER with an easement over and across a strip of land extending South from the property hereby described to a line 3 feet South of and parallel to the South line of said railroad spur track.

EXHIBIT "B"

DESCRIPTION OF THE PLAN OF DEVELOPMENT AREA WITHIN WHICH TAX INCREMENT FINANCING WILL BE USED

Beginning at the Northwest Corner of Wilsons Subdivision of Block 2 of Mobleys Subdivision; thence East along the South right-of-way line of Grand Avenue to the North Corner point common to Lots 9 and 10 of Block 78, City of Grand Junction; thence South along the common line of Lots 9 and 10 and the common line of Lots 15 and 16 all in Block 78, City of Grand Junction, to the North right-of-way line of White Avenue; thence East to the East rightof-way line of 2nd Street; thence South to the North right-of-way line of the East-West alley in Block 98; thence East along the North line of the East-West alley Block 98, City of Grand Junction, to the West right-of-way line of 3rd Street; thence North along the West right-of-way line of 3rd Street to the South right-of-way line of Grand Avenue; thence East along the South right-of-way line of Grand Avenue to the East right-of-way line of 5th Street; thence South along the East right-of-way line of 5th Street to the North right-of-way line of the East-West alley in Block 82, City of Grand Junction; thence East to teh Southwest Corner of Lot 13, Block 82, City of Grand Junction; thence along the West line of Lot 13, Block 82, City of Grand Junction to the South right-of-way line of Grand Avenue; thence East along the South right-of-way line of Grand Avenue to the East line of Lot 16, Block 82, City of Grand Junction; thence South along the East line of said Lot 16 to the North right-of-way line of the East-West alley in Block 81; thence East along the North right-of-way line of the East-West alley in Block 82 and 83 to the West line of Lot 9, Block 83, City of Grand Junction; thence North along the West line of said Lot 9 to the South right-of-way line of Grand Avenue: thence East along the South right-of-way of Grand Avenue to the West right-of-way line of 7th Street; thence South along the West rightof-way line of 7th Street to the South right-of-way line of White Avenue; thence thence East along the South right-of-way line of White Avenue to the West right-of-way line of White Avenue to the West right-of-way line of the North-South alley in Block 93, City of Grand Junction; thence South along the West right-of-way line of the North-South alleys in Blocks 93, 106, 115, and 128,

City of Grand Junction, to the North right-of-way line of Ute Avenue; thence West along the North right-of-way line of Ute Avenue to the Southwest Corner, Block 10, Mobley Subdivision; thence Northwest along the Southwest line of Block 10, Mobley Subdivision to the intersection with the southerly projection of the East right-of-way line of Spruce Street; thence North along said East line to the Northwest Corner, Block 10, Mobley Subdivision; thence Northwesterly to a point which lies 415.8 feet West and South 41003' East 68.97 feet from the Northeast Corner of the Southeast 1/4 and Southeast 1/4 of Section 15, Township 1 South, Range 1 West of the Ute Meridian; thence North 89057' West for 271.8 feet along a line parallel to the North line of the Southeast 1/4 of the Southeast 1/4 of Section 15, Township 1 South, Range 1 West of the Ute Meridian; thence North 53"03' West 16.66 feet; thence North 53"03' West 70 feet to the Easterly right-of-way of the County Road to the East of the right-of-way of the Denver and Rio Grande Western right-ofway; thence Northwesterly along the Easterly right-of-way of said County Road to the South right-of-way of State Highway 340; thence Northeasterly along the Southern right-of-way of State Highway 340 to the Northwest Corner of Lot 9, Block 1, Richard D. Mobley's First Subdivision; thence South along the West line of said Lot 9 to the Southwest Corner; thence South to the centerline of vacated alley; thence 25 feet East; thence North to a point 78 feet South of the North line of said Block 1; thence East to a point 7 1/2 feet West of the East line of Lot 11, Block 1, Richard D. Mobley's First Subdivision: thence North to the South right-of-way line of State Highway 340; thence along the South right-of-way line of State Highway 340 and Grand Avenue to the Point of Beginning.

However, excluding from the Downtown Development Authority of Grand Junction all of Block 5 of Richard D. Mobley's First Subdivision, and Lots 1 to 5, inclusive, of Block 4, Richard D. Mobleys' First Subdivision, and Lots 12 to 16, inclusive, of Block 4, Richard D. Mobley's First Subdivision except the North 50 feet of Lots 12 to 16, exclusive of the West 15 feet of said North 50 feet of Lot 12.

And also excluding from the boundaries of the Grand Junction Downtown Development Authority that part of Tract 8, AMENDED SURVEY OF THE LITTLE BOOKCLIFFE RAILROAD YARDS from which the East 1/4 Corner of Section 15,

Township 1 South, Range 1, West of the Ute Meridian Bears North 44⁰11' East 901.66 feet; thence North 89⁰58' West 126.0 feet; thence South 0⁰01' East 347.5 feet to a point on the South line of said Tract 8 which is the terminal point of said line; and also excluding from the boundaries of the Downtown Development Authority of Grand Junction, all of Tract 9 except that part of said Tract 9 included within the following described parcel:

That part of Tracts 1, 2, 3, 8, and 9 of AMENDED SURVEY OF THE LITTLE BOOKCLIFFE RAILROAD YARDS described as follows:

Beginning at a point on the East line of said Tract 1 from which the East 1/4 Corner of Section 15, Township 1 South, Range 1 West of the Ute Meridian bears North 44° 11' East 901.66 feet; thence South 0°01' East 197.50 feet to the centerline of the railroad spur track; thence South 89°58' East 126.00 feet along said centerline; thence North 0°01' West 197.50 feet to the point of beginning.

TOGETHER with an easement over and across a strip of land extending

South from the property hereby described to a line 3 feet South of and parallel to the South line of said railroad spur track.

And except the following parcels:

Lots 11 to 16, inclusive, in Block 83, City of Grand Junction, Mesa County, Colorado; and

The North 75 feet of Lots 1, 2, and 3 of Block 104, City of Grand Junction, Mesa County, Colorado: and

Lots 17 to 25, inclusive, in Block 102; Lots 17 to 32, inclusive, in Block 103, Lots 17 to 32, inclusive, in Block 104; Lots 16 to 30, inclusive, except all the East 71.95 feet of Lots 16 to 20, inclusive, except the North 30 feet of the East 71.95 feet of Lots 16 to 20 inclusive, in Block 105; Lots 1 to 15, inclusive, except the East 50.45 feet of Lots 11 to 15, inclusive, in Block 116; Lots 1 to 16 inclusive, in Block 117; and Lots 1 to 16, inclusive, in Block 118, all in the City of Grand Junction, Mesa County, Colorado.

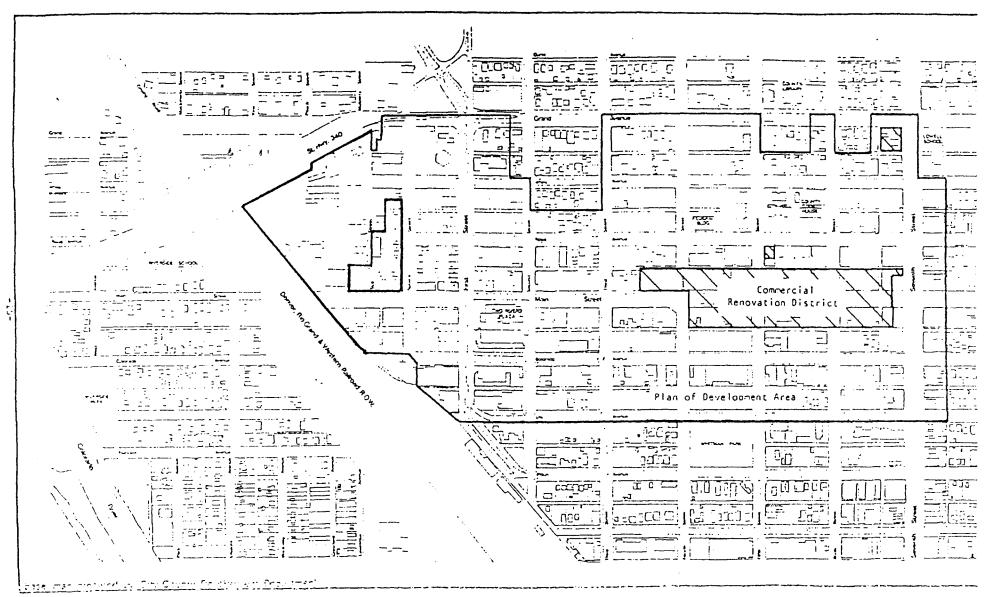
EXHIBIT "C"

DESCRIPTION OF THE COMMERCIAL RENOVATION DISTRICTS

Lots 11 to 16, inclusive, in Block 83, City of Grand Junction, Massa County, Colorado; and

The North 75 feet of Lots 1, 2, and 3 of Block 104, City of Grand Junction, Mesa County, Colorado; and

Lots 17 to 25, inclusive, in Block 102; Lots 17 to 32, inclusive, in Block 103, Lots 17 to 32, inclusive, in Block 104; Lots 16 to 30, inclusive, except all the East 71.95 feet of Lots 16 to 20, inclusive, except the North 30 feet of the East 71.95 feet of Lots 16 to 20, inclusive, in Block 105; Lots 1 to 15, inclusive, except the East 50.45 feet of Lots 11 to 15, inclusive, in Block 116; Lots 1 to 16 inclusive, in Block 117; and Lots 1 to 16, inclusive, in Block 118, all in the City of Grand Junction, Mesa County, Colorado



O TIETHKE

SECTION III

STATUTORY REQUIREMENTS FOR ADOPTION AND IMPLEMENTATION

OF A DOWNTOWN DEVELOPMENT AUTHORITY PLAN OF DEVELOPMENT WHICH INCLUDES

BOTH RENOVATION DISTRICTS AND A PLAN OF DEVELOPMENT AREA WITHIN WHICH TAX

INCREMENT FINANCING WILL BE USED

A. GENERAL

- 1. Revitalization of a downtown area is a time-consuming and dynamic process. The results of the planning phase may influence the downtown environment for years, and it is, therefore, necessary that those affected by a plan of development are provided adequate opportunity to voice their suggestions and concerns for the future of "their" downtown. The minimum requirements are those dictated by Colorado law.
- 2. The following summarizes the statutory requirements for adoption of this Plan of Development and indicates the date of completion of this Plan. Additionally, also shown are the other opportunities provided for input into the Plan and optional activities undertaken to assure maximum public input as well as compliance with the policies of the City Council.

C. STATUTORY REQUIREMENTS

1.	1/19/77	Resolution authorizing election of formation of DDA	
2.	2/8/77	Election	- Alian
3.	3/16/77	City Ordianance No. 1669 establishing DDA State Statute 31-25-804	
4.	6/2/80	▼ 0 -	Employment of consultants to study and analyze land use, urban design, parking, traffic, and market condi-

5. 8/21/80

DATE OF ACTION

Formation of Downtown Action Committee to Provide input on Plan of Development

tions

OPTIONAL ACTIVITIES

· . •	B. DATE OF ACTION	C. STATUTORY REQUIREMENTS	D. OPTIONAL ACTIVITIES
r	(Continued)		
	6. 4/15/81		Adoption by City Council of Policy Resolution for downtown
	7. 10/2/81		Public presentation by Johnson, Johnson & Roy, Inc. of their conclusions concerning the downtown area
	8. 10/7/81		Discussion with County Assessor and Treasurer concerning implementa- tion of tax deferral and tax increment financing
	9. 10/28/81	Meeting with school district personnel seeking their advice and comments on tax increment financing 31-25-807 (3)(d)	-
	10. 11/6/81		Review of Downtown Development Strategy Plan by DDA Board of Directors and invitation to Mesa County Commissioners to attend for explanation of Plan concept including tax increment financing
	11. 11/11/81	•	Published notice of meeting of DDA Board to consider and adopt Plan of Development after public input
	12. 11/11/81	•	Presentation of Plan to local architects, engincers, and planners
	13. 11/13/81		Public meeting of DDA Board concerning Plan of Development concept

B. DATE OF ACTION

C. STATUTORY REQUIREMENTS

D. OPTIONAL ACTIVITIES

(Continued)

22. Upon adoption of Plan of Development

Freezing of Ad Valorem tax base and sales tax base as of effective date of Plan 31-25-807(3)

23. To be determined during 1982

Resolution of DDA Board to have election for pledging of tax increment funds 35-25-807(3)(b)

24. To be determined during 1982

Approval by City Council of election at least 30 days prior to election 35-25-807(3)(b)

25. To be determined during 1982 Election - qualified electors of district 35-25-807(3)(b)

26. To be determined during 1982 City Council adoption of ordinance authorizing the issuance of bonds

27. To be determined during 1982 Bonds issued for project

SECTION IV

EXISTING CONDITIONS WITHIN THE BOUNDARIES OF THE DOWNTOWN DEVELOPMENT AUTHORITY

A. RESULTS OF THE ANALYSIS OF EXISTING CONDITIONS

- 1. Johnson, Johnson & Roy, Inc., concluded that a Downtown Development Strategy Plan was needed because: "Within the downtown area, there exist clear measures of blight and deterioration, which require improvements to ensure the economic well-being and quality of life of all our residents. We have a substantial number of deteriorating structures; some of these suffer from structural blight, some from functional blight. Although our street system is generally wide and adequate, we face circulation problems which call for simplification. The utility systems serving our downtown must be replaced both for our safety and our future growth. Most of all, we need to grasp the opportunity to bring life back into the downtown area through the addition of sound housing and attractive commercial and office space."
- 2. Among the many factors presently existing within the boundaries of the Downtown Development Authority which led Johnson, Johnson & Roy, Inc. to the above conclusion are:
- a. Any increase in intensity of development or redevelopment will require replacement and upgrading of present utilities, including replacing and upgrading of water and sewer lines;
- b. A present need for parking locations which provide reasonable location distribution of long and short term parking as well as effectively provide for long term parking.
- c. A present combination of one-way streets and restricted turning intersections along Main Street which requires one to travel four to six blocks to find a parking space and which often prevents one from getting to visible parking lots on cross streets and inhibits the ability to reach offstreet lots:
- d. Potential development sites at which ownership has not been consolidated and where the potential major development parcels are divided by alleys and streetways:

- e. Present zoning classifications which do not always make it possible to attract the desired type of redevelopment;
- f. Existing land use of adjacent parcels and existing zoning are not such as to encourage successful redevelopment of multiple family housing:
- g. Fragmented ownership and land prices which put the area at a disadvantage in attracting new builders;
 - h. Lack of high quality lodging;
- i. Areas adjacent to the DDA which contain areas that no longer fulfill their original function, and which are unattractive, at times unsafe, and provide a loitering spot for transients, such as Whitman Park; and
- j. Upper stories of most downtown structures which are generally underutilized as activity generators for the downtown area because of their present use as storage areas.

B. ADDITIONAL FACTORS

- 1. In addition to the above factors, other factors indicate that, despite the traditional advantages of the central business district over other locations because of its core of governmental, financial, and related activities, the central business district is no longer able to attract new development or redevelopment.
- 2. The area within the boundaries of the Downtown Development Authority has traditionally been a strong retail area for the City. However, at the present time there are vacant buildings, not presently undergoing redevelopment or conversion, at the corners of 5th and Main, 2nd and Colorado, 4th and Main, and 3rd and Main. At the present time approximately one square foot of each five available for retail space is vacant since there is presently a retail vacancy rate of approximately 18.8% even though retail space is in high demand in other areas. Each square foot of vacant retail space means that there is lost revenue to the property owner, a loss in the entire spectrum of retail goods available to the consumer, and a loss of consumer-attracting businesses.
- 3. The downtown area is also an old area. Although there has been some new construction within the last 10 years, approximately 85% of all the structures are older than 30 years old. There have been three periods

of significant construction downtown: 1887 to 1894, 1907 to 1922, and 1946 to 1952. Because of the different building requirements during these periods, these older buildings, unless renovated, remodeled, or redeveloped, contain structural hazards to health and safety. For example, the large windows used on older buildings to provide sunlight and ventilation, now create safety problems because of the easy access they may provide for burglars and transients, and the high ceiling of many older buildings may provide more air space for combustible matter.

- 4. The decline of the downtown central business district can best be seen in a comparison of the sales income and assessed valuation of property in the last three years. Sales taxes collected in the central downtown area along both sides of Main Street have fallen from \$408,088 in 1979 to \$384,140 in 1980 and \$304,338 in 1981, during the first eight months of each year. This reflects that the share of the city-wide retail market in this area has fallen from 13.23% to 7.24%.
- 5. This reduction in sales tax revenue is not due to a change of use, for the total assessed valuation of property has also declined. Although the total assessed valuation of real property within the boundaries of the Downtown Development Authority increased by 5.85% because of substantial inclusions of new property in the Downtown Development Authority, the assessed value of personal property fell by 31.80% and the overall assessed value fell by 9.02%. This decline in tax revenues, when viewed against the massive development occurring on Horizon Drive and in other areas, indicates that the central business district is failing to keep pace with the rest of the county.
- 6. All of these factors indicate that the conclusion by Johnson,
 Johnson & Roy, Inc., that blight exists within the downtown area, applies to
 the property within the Downtown Development Authority. Under Colorado law,
 a blighted area is not equated with what is traditionally thought of as a
 "slum", but, rather is an area in which sound growth, adequate housing
 provisions and the public health and welfare are impaired because of the type
 of structures and the land upon which they are located as well as other
 unsanitary, or unsafe conditions.

C. PUBLIC INPUT

- 1. During public meetings and through discussion with City officials, other potential problems have been identified. These problems vary in severity. Some problems are scheduled to be remedied by work programs in the future, while others are not scheduled for corrective action. The problems include:
- a. Combined sanitary and storm sewers in the downtown area have the potential to back up into the drains of property owners after extreme rains, thereby creating an unsanitary condition. Any future sewer construction would require the installation of separate lines.
- b. There are deteriorating underdrains in the Shopping Park along Main Street from 3rd to 5th.
- c. There are sidewalks in a deteriorating condition on the southeast corner of 5th and Rood and on the 200 block between Main and Colorado.
- d. The street lighting in the Shopping Park is on tall poles, but since the vegetation is now quite large on Main Street, little light reaches the sidewalks and walkways creating a potential public safety hazard.
- e. There are no north-south water mains on 2nd, 3rd, and 4th and the east/west mains on Grand, White, and Rood are no larger than 6 inches, thereby providing limited supplies which are not adequte under present codes for adequate fire protection levels.
- f. Public officials are aware that the foundation work on some of the older buildings have deteriorated in the past or are presently in a deteriorated condition. For example, one of the buildings has wooden piles which rotted because of a fluctuating water table. During the Main Street water main break, extensive damage occurred because of the old style, porous foundations.
- g. The alleys in the downtown area are still major delivery and service routes; however, heavy pedestrian traffic has been encouraged by the use of walkthroughs at the U. S. Bank building and on the northside of the 600 block, and by the placement of parking areas across an alley from business establishments. Many businesses have encouraged the use of back doors as the most direct entrance from a parking area to their establishment. However, the alley surfaces are often uneven and not adapted to pedestrian travel, there are no crosswalks, the lighting at night is inade-

quate, and during business hours there is a flow of both delivery trucks and trash collection trucks which pose a potential threat to pedestrians.

2. The combination of these problems and those identified by Johnson, Johnson & Roy, Inc., presents a picture of large scale future problems as growth occurs in the community, creating a greater demand upon downtown facilities. Both public and private development will be needed to keep the downtown from further deterioration.

- m. Construction Management: This is provided by either a skilled public agency or private sector specialists. It can help to assure completion of a project on time and within budget, and on complicated projects may become an absolute necessity.
- n. Supervision of Project Planning and Design: This is the responsibility of the City and DDA and calls for both the establishment of a close working relationship between public and private professionals and an understanding by both of the goals and performance needs of the other.

B. IMPLEMENTATION TOOLS

A wide variety of tools are available to the City of Grand Junction and the Downtown Development Authority for the implementation of this Plan.

- 1. Most important of these to the implementation of this Plan of Development is the Downtown Development Authority. Under Colorado legislation, the Downtown Development Authority has the power to acquire by purchase, lease, license, option or otherwise, any property and to improve land and to construct and operate buildings and other improvements on it as well as to act as solicitor by any property owned by or under its control. The Authority can issue revenue bonds for the purpose of financing its development facilities.
- 2. Industrial development bonds, issued by the City after review by the industrial bond committee, are also an extremely powerful tool, which, to date, have not been directed in significant form to the downtown area.
- 3. Tax increment financing is an extremely important tool for the implementation of this Plan of Development. Tax increment financing can provide for the construction of public facilities in the Plan of Development area and for property acquisition for public or private redevelopment. A Plan of Development area is established by this Plan. An election is required to authorize issuance of bonds. TIF bonds, however, cannot be expected to fund all of the projects.
- 4. General improvement districts offer an opportunity to fund public improvements. General improvement districts may be of importance here as an overlay to allow wider improvement throughout the downtown area. General improvement districts become a taxing unit with the power to construct or install public improvements including off-street parking facilities.
- 5. The City also has the power to establish and maintain a pedestrian mall under the Public Mall Act of 1974. This act provides for both fully

pedestrian, or pedestrian/vehicular transit malls such as the existing Shopping Park. The City could conceivably employ this act to provide for the construction and payment for improvements throughout a general improvement district or a smaller commercial renovation area. The statute authorizes the City to levy a special assessment against property within the district to be expended for the maintenance, operation, repair or improvement of the mall.

- 6. Parking revenue bonds can be issued by the City to provide for the construction, maintenance and operation of public parking facilities, buildings, stations or lots and to pay for their costs by a general tax levy or otherwise by the issuance of revenue bonds. The principal and interest on such revenue bonds can be paid for solely out of revenues assessed and collected as rentals, fees, or charges from the operation of such facilities or from parking meter renewals, rentals or charges.
- 7. The City also has the authority, under the Public Parks Act, to establish, maintain and acquire land necessary or proper for boulevards, parkways, avenues, driveways and roadways, or for park or recreational purposes for the preservation and conservation of sites, scenes, open spaces, and vistas of scientific, historic, aesthetic or other public interest. Monies in the park fund can also be used for the maintenance and improvement of parks, parkways, boulevards, avenues, driveways and roads.
- 8. The City and the Downtown Development Authority have the authority to enter into long-term rentals and lease-holds, both for undeveloped or improved property. In addition, intergovernmental cooperation agreements can be used to establish and provide for joint use of public services or facilities.
- 9. A local, nonprofit development corporation may be necessary to provide coordination for large, private, multi-property developments. Industrial Development, Inc., is currently established as a nonprofit development corporation, but additional corporations such as this may be necessary and should be encouraged if coordination can be ensured.
- 10. The Capital Improvements Program established by the City and the County are major tools for insuring that public improvements are installed and maintained consistent with the goals and priorities of the community.

 Downtown projects should be set aside in a separate category, and prioritized on an annual basis.

- 11. By state statute, deferral of property tax assessments is available to owners of certain older buildings who improve their property through renovation. This is available for private home owners without special designation of their areas as a renovation district. For commercial property owners, a commercial renovation district is established under this Plan.
- 12. Urban development action grants, and community development block grants are federal programs offering assistance for a wide range of development and renovation activities. There are strict qualification requirements, and each year's funding level is subject to changes in federal policy and national economic shifts.
- 13. Main Street Program technical assistance, and historic structure designation are programs under the auspices of National and State Historic groups. Incentives for the preservation and judicious re-use of historic buildings are available, and geared to the needs of private owners.
- 14. Conventional financing is the normal course for most development projects. Recent interest rate fluctuations have led to greater use of devices such as the reduced rate loan pool established by the Authority.
- 15. Various other federal and state agencies offer specialty grant or technical assistance services for public improvement. Here, these can include: Federal Highway Administration and Urban Mass Transit Administration grants; Joint Budget Committee decision and expenditure; Colorado Energy Impact Assistance funds; Housing Authorities at the local, state and federal level; Colorado highway users trust fund.

C. IMPLEMENTATION-STEPS

The following list of actions will need to be taken, not necessarily in this order to implement this Plan.

- 1. The first step in the implementation strategy is the adoption of the Authority's Plan of Development and the continuation of the planning process. The agencies primarily responsible for this are the City and the Downtown Development Authority. Special studies and plans need to be developed for the following:
 - a. Parking Management
 - b. Design Guidelines for Downtown
 - c. Landscape and Street Lighting Plan

- d. Zoning and Development Control Revisions
- e. Traffic Management
- f. Retail Mix and Recruitment
- g. Detailed Improvement Designs
- h. Housing Rehabilitation
- 2. The City should designate the Downtown Development Authority as the planning implementation agency for these projects.
- 3. The City and DDA will develop a detailed downtown implementation strategy and an annual work program based on fundable projects and activities. Specific planning and improvement projects will be paired with appropriate funding mechanisms.
- 4. The City and the DDA will hold a tax increment financing bond election.
- 5. The DDA and the City will prequalify for selected state and federal assistance programs. Although the exact use of these programs at the moment may not be clear, it is important that the City establish itself as qualified and interested in these funding programs for the implementation of this Plan of Development.
- 6. The DDA and the City will design and implement funding mechanisms for the commercial renovation district. These include those programs currently in place, such as the Low Interest Commercial Loan Pool and others which will require research and development.
- 7. The City and the DDA will prepare and consider for adoption revisions to the zoning ordinance. The DDA will be included in the Site Plan Review Process for all activities in the downtown.
- 8. The City, with DDA assistance, will provide industrial development bond financing for projects in the downtown in accordance with state and federal law.
- 9. The DDA and the City will coordinate market analysis studies, site plan designs, and packaging for projects such as the multi-use office/hotel/convention center.
- 10. The DDA, the City, and the Grand Junction Housing Authority will coordinate the development of market analysis studies, design studies, and packaging of properties for housing redevelopment projects where appropriate.

- 11. The DDA and the City will coordinate the market analysis, design planning, and packaging for the entry development project area.
- 12. The City and the DDA will coordinate selection of the state office building site and provide planning assistance for the state office building.
- 13. The DDA will need to coordinate design and development in a number of other redevelopment project areas, and should be aware of and anticipating the development of these.
- 14. The DDA with private sector assistance, will need to design and incorporate a local, private, non-profit development corporation. This corporation may be established for special projects, or may in fact begin to serve as an overall private partner to the Downtown Development Authority. The local development corporation could begin to coordinate implementation of the development of the downtown, taking some of the burden from the publicly financed DDA.
- 15. The City and DDA will adopt a parking management plan and may need to develop, adopt, and implement a parking district and a future parking development plan. Financing mechanisms for this include parking revenue bonds. A special study will be conducted to ensure that parking is provided and financed in a way amenable to downtown redevelopment.
- 16. The City and DDA will implement parking district improvements including property acquisition and constructing structures funded by parking revenue bonds, tax increment bonds, other sources or a combination of mechanisms.
- 17. The City, the DDA, the County, State and Federal governments and the school district could establish intergovernmental cooperation agreements for the joint provision and use of facilities and services. Such an example may occur in the governmental office district for the provision of parking or other maintenance, or property/street improvement activities.
- 18. The City, with the cooperation of the County, DDA and other agencies, needs to establish priorities and funding for federal and state urban transportation systems. These may include improvements to those major state highways bypassing or going through the downtown. It may require application or involvement with the Federal Highway Administration, the State Highway Users Trust Fund, the Colorado Department of Highways, the Federal

Urban Mass Transportaion Administration and perhaps the state's Energy Impact Assistance funds.

- 19. The City and DDA should establish financing for park, boulevard, median and landscaping improvements. The funding mechanisms for these, in addition to highway construction sources, may include the Public Parks Act which would allow this kind of construction. The City does not currently take advantage of this financing mechanism.
- 20. The City and the DDA should research, evaluate and develop special land development regulations for the downtown that combine development incentives and design guidelines with regulations. Considerable legal research will be necessary and modification to existing administrative systems may be necessary. This could include exploration of feasibility of transferrable development rights, condominium law applications to private home improvements, and the use of air rights in certain congested areas of the downtown.
- 21. The Downtown Development Authority's interim Plan of Development relating to street vendors, attached hereto as Appendix H, adopted by the Authority Board and City Council in response to Grand Junction City Ordinance Number 1989, is hereby made a part of this Plan of Development.

SECTION VII

PUBLIC FACILITIES

A. GENERAL

- 1. As mentioned in Section VI., the construction of public facilities and improvements can be used to support and encourage private redevelopment activities. Private redevelopment will encourage further reinvestment by the private sector. The result will be increased property values, increased tax revenues to the City, and reinforcement of land uses and business activities adjacent to the public facilities and improvements constructed as a result of this Plan.
- 2. A number of public works improvements will be undertaken to implement this Plan by the City and the Authority. Some of the improvements could be financed solely from tax increment revenues. Others could be financed with other available financing tools, i.e., special assessments, revenues bonds, general fund appropriations, general improvement districts, lease purchase, federal and state grant and loan programs and others. Some projects may be financed utilizing a combination of funding mechanisms.
- 3. The public improvements will be constructed to complement and provide incentives for private development. Scheduling the various public improvements will depend on the area and intensity of private sector redevelopment, the scheduling of the City's Capital Improvement Program, and the availability of tax increment and other financing mechanisms. City and Authority will install and construct, or cooperate as appropriate with other public or private agencies, in the installation and construction of such public improvements, public facilities and utilities as are necessary to carry out this Plan. Such improvements, facilities, and utilities include, but are not limited to, any streets, parks, plazas, parking facilities, playgrounds, pedestrian malls, rights-of-way, structures, waterways, bridges, lakes, ponds, canals, utility lines or pipes, and buildings, including access routes to any of the foregoing, designed for use by the public generally or used by any public agency with or without charge, whether or not the same is revenue-producing. Improvements will be undertaken whenever possible in conjunction with and as an incentive for private redevelopment projects.

However, redevelopment priorities of the City and DDA, available funding and other demands, not the requests of redevelopers will determine the schedule of public improvement projects.

3. A more detailed description of the public facilities and improvements follows. Individual facilities and improvements will be further defined in the Public Improvement Design Guidelines and project specific implementation plans and specifications. The location of many of the projects listed in Section VII.B. below are identified by number in Exhibit E. on Page 43.

B. PROJECTS

- 1. Renovation of the Main Street Shopping Park. In addition to the improvement of facades along the shopping core being funded by the loan pool administered by the Downtown Development Authority, improvements to the landscaping, street furniture, and lighting will be accomplished.
- 2. Improvements to Alleyways. The improvements to alleyways include undergrounding utility systems, a general clean-up of the area, resurfacing, and improvements to pedestrian through-paths and parking areas.
- 3. Improvements to Rood Avenue. The 19.5 foot traffic lanes will be narrowed to 12 feet, and canopy trees and landscaping improvements will be added. The street will be returned to two-way traffic.
- 4. Improvements to Colorado Avenue. Traffic movement lanes will be narrowed from 19.5 to 12 feet, canopy trees and street landscaping improvements will be added. The street will be returned to two-way traffic.
- 5. Improvements to Seventh Street. This involves the extension of the boulevard from Grand to South. It will require minor alterations to parking along Seventh and the installation of a landscaped boulevard down the center of Seventh. It will require minor narrowing of the traffic lanes and will improve the movement of traffic along Seventh.
- 6. Restoration of Whitman Park. Although Whitman Park is not presently within the Authority's boundaries, it is hoped that it will become part of the DDA within the near future because of its influence upon adjacent DDA property. The improvements proposed to Whitman Park include clean-up and modification of the landscape and improvements to the lighting to improve safety and reduce loitering. These improvements will enhance its use as a neighborhood park for potential future housing development.

- 7. Extension of the Shopping Park. The Shopping Park will be extended into the 200 block of Main Street and a plaza could be constructed at Second and Main to include a large sculptured fountain. This project will enhance Two Rivers Plaza and provide incentive for the future development of a multi-use hotel and office facility in close proximity to Two Rivers Plaza. It will also provide incentive for a performing arts complex at that location. It will be undertaken in conjunction with private development.
- 8. Relocation of Regional Bus Terminal. This terminal needs to be relocated to a site more appropriate for regional transportation, and to allow improvements in the neighborhood of its current site to occur. The project will involve site selection, acquisition and development, and could include clearance and acquisition of its current property.
- 9. Image Improvement at Seventh and Main. This project involves improvements in parking, lighting landscape, and signage at the entry to the Shopping Park. In the future, the site can serve as a community bus transfer point, dependent upon installation of a line haul bus facility program in Grand Junction.
- 10. Identify, Designate and Acquire Future Parking Facility Locations. The City and Authority will identify specific locations for future parking facilities and acquire and maintain these properties as development staging areas to encourage and provide incentive to future development.
- 11. Construct Parking Facilities. The City and Authority will build parking facilities (surface or multi-level) on appropriate designated sites to accommodate parking demand created by new development.
- 12. Expansion of the Museum of Western Colorado. The City and Authority will assist the Museum in identifying and acquiring a site to permit the expansion of the Museum facility. This could involve acquisition and resale or a long term property lease.
- 13. Public Building Sites. The City and DDA will identify, acquire and assemble sites or key parcels appropriate for the development of public buildings individually or in cooperation with other agencies desiring to undertake projects consistent with the objectives of this Plan and within the redevelopment areas designated in this Plan. Public buildings could include a state office building, City Hall, performing arts/civic events center, County offices and others.

- 14. Redevelopment Sites. The City and DDA will identify, acquire and assemble sites or key parcels appropriate for redevelopment projects (commercial, office, hotel, housing, etc.) for resale or lease to public or private developers desiring to undertake projects consistent with the objectives of this Plan and within the redevelopment areas designated in this Plan.
- 15. Utilities. The City will expand or replace municipal utilities (water distributions, sanitary sewer, storm sewer, lighting) where necessary and appropriate, and desirable to accommodate the utilities demands of redevelopment projects provided funds are available.
- 16. Right-Of-Way Acquisition. The City will acquire rights-of-way or easements where necessary to accommodate utility relocations and roadway and traffic circulation improvements.
- 17. Parks. The City and Authority will acquire sites for and develop parks, plazas, fountains and pedestrian walkways between parking areas and activity centers in accordance with the Downtown Development Strategy Plan and subsequent landscaping, public improvement and redevelopment plans.
- 18. Improvements to First Street. In cooperation with the State Highway Department, First Street will be landscaped and intersections improved to accommodate pedestrian traffic across First Street without adversely affecting traffic flow.

C. PRELIMINARY COST ESTIMATES

1. The following cost estimates are for typical block or work areas for several of the public improvement projects listed and are based upon current (October 30, 1981) construction costs. The individual unit costs used are slightly inflated to include approximately 10% contingency to cover related work but not itemized. These estimates were prepared without the aid of accurate existing condition surveys or detailed development plans. The estimates do not include any allowance for major underground work except as noted, or for unforescen construction problems.

2. TYPICAL UNIT AND PER BLOCK COSTS

a. Main Street Shopping Park Upgrade Cost Estimate - Typical Block

1.)	Work Items	Units			Cost/Uni	t	Total
	Remove dead trees Install low plantings	6	EA	:	\$ 50.00	ea \$	300.00
	planters plantings	6	EΛ		150.00	EA	900.00
	Remove existing planters	6	Eλ		150.00	Eλ	900.00
	Prune existing trees	12	Eλ		80.00	Ελ	960.00
	Paint existing shelters			Allow	500.00		500.00
	Reconstruct brickwork			Allow	2,000.00		2,000.00
					Subtot	al \$5	5,560.00

+ 25% contingency and general conditions:

1,390.00 \$6,950.00

Say: \$7,000.00

2.) Construct Small Fountain Feature Allow \$12,000 to \$25,000 each

- b. Typical Alley Treatment Cost Estimate Typical Block
 - 1.) Site Improvements

Site Preparation

Remove alley pavement Miscellaneous removals	940	SY Allow	G.00 1,000.00	SY	5,640.00 1,000.00 \$6,640.00
Utilities Adjust existing m.h. cover	s 5	Ελ	100.00	Ελ	500.00
New inlets		EΛ	1,500.00		3,000.00
Sitework					
New bituminous paint New special concrete	620 2,900	SF	15.00	SF	9,300.00 14,500.00
Screen wall Curb/seat wall	210 210	LF	180.00	LF	37,800.00 10,500.00
Entry trellis Entry difectory	7	Allow Allow	5,000.00		5,000.00 3,000.00 14,000.00
Pedestrian lights	/	EΛ	2,000.00	EA	\$84,100.00

Landscape Furnishings

Flowering trees	10	EΑ	\$	200.00	EΑ	Ş	2,000.00
Planting bed	1,260	SF		4.00	ΕΛ		5,040.00
Bench units	5	EA		400.00	Eλ		2,000.00
Irrigation		Allow	4	,000.00			4,000.00
						\$	13,040.00

TOTAL: \$1

\$107,280.00

Budget ranges from \$105,000 to \$135,000 per block.

Translation of the state of the

Budget ranges from \$45,000 to \$55,000 per block

- c. Rood and Colorado Avenue Improvements Cost Estimate Typical Block
 - 1.) Site Improvements

Site Preparation					
Remove existing street	1,130	SY	8.00	SY	9,040.00
Remove existing curb	1,040	LF	4.00	LF	4,160.00
Remove existing sidewalks		SY	5.00	SY	900.00
Remove existing lights	10	EA	250.00	EA	2,500.00
					\$16,600.00
Utilities					
Adjust existing m.h. cove	rs 16	EΛ	100.00	EA	1,600.00
Abandon existing inlets	6	EA	150.00	EA	9,000.00
New inlets and pipe	14	EA	1,500.00	Ελ	21,000.00
Miscellaneous		Λllow	3,000.00		3,000.00
					\$26,500.00
Sitework					
Concrete curbs	1,060	LF	10.00	LF	10,600.00
New brick/concrete walks	7,800	SF ·	4.50	LF	35,100.00
Concrete replacement	1,600	SF	2.00	SF	3,200.00
Street patching	100	SY	15.00	SY	•
30' lights	10	EΛ	3,000.00	EA	•
Brick crosswalks	1,600	SF	8.00	SF	12,800.00
€ 0 =					\$93,200.00
Landscape/Furnishings					
Street trees	36	EΛ	500.00	EA	18,000.00
Tree grates	36	Eλ	350.00	EΑ	12,600.00
Benches	G	EA	500.00	EΛ	4,800.00
Trash receptacles	G	EΛ	350.00	$E\lambda$	2,100.00
Low planters	8	Eλ	1,000.00		8,000.00
					\$45,500.00
			Subtotal		\$ 182,000.00

Budget ranges from \$180,000 to \$225,000 per block.

d. Seventh Street Boulevard Improvements Cost Estimate - Typical Block

.) Site Improvements	Units	Cost/Unit	Total
Site Preparation			
Remove existing street	1,450 SY	\$ 8.00 SY	\$ 11,600.00
Remove existing curb	800 LF	4.00 LF	3,200.00
Remove existing walks (20%)		5.00 SY	900.00
· ·			\$ 14,800.00
<u>Utilities</u>			
Adjust existing m.h.	10 EA	100.00 EA	1,000.00
Abandon existing inlets	6 EA	150.00 EA	9,000.00
New inlets and pipe	8 EA	1,500.00 EA	12,000.00
Miscellaneous	Allow	2,000.00	2,000.00
			\$ 24,000.00
Sitework			
Concrete curbs	1,300 LF	10.00 LF	13,000.00
New brick/concrete walks	7,200 SF	4.50 SF	32,400.00
Brick crosswalks	2,400 SF	8.00 SF	19,200.00
30' lights	6 EA	3,000.00 EA	18,000.00
Median lights	4 EA	2,000.00 EA	8,000.00
Irrigation	Allow	4,000.00	4,000.00
			\$ 94,000.00
Landscape/Furnishings			
Street trees (5" cal.)	18 EA	500.00 EA	9,000.00
Tree grates	18 EA	350.00 EA	6,300.00
Benches	4 EA	800.00 EA	3,200.00
Trash receptacles	4 EA	350.00 EA	1,400.00
Lawn planting	300 SY	3.00 SY	900.00
Low planters	6 EA	1,000.00 EA	6,000.00
-	,		\$ 21,400.00
		Subtotal:	\$154,800.00

Budget ranges from \$155,000 to \$195,000 per block.

2.) New Traffic Signalization

Budget ranges from \$25,000 to \$32,000 per block.

3. ESTIMATED TOTAL COSTS FOR SAMPLE PROJECTS

The final cost figures are given in a range from the base estimated cost to a figure escalated 25% to cover many of the unknown conditions and requirements that often occur on projects of these types. Actual costs will not be known until specific project development plans have been completed and projects are ready for construction.

a. Shopping Park Improvements, for the four block area on Main Street between Seventh and Third, including two small fountains:

\$22,000 - \$28,000 24,000 - 50,000 \$46,000 - \$78,000

b. Alleyway Improvements, for the four blocks of alleys north and south of Main Street between Fourth and Sixth.

\$420,000 - \$540,000

c. Rood Avenue Improvements between Fourth and Sixth

\$360,000 - \$450,000

d. Colorado Avenue Improvements between Fourth and Sixth

\$360,000 - \$450,000

e. Alleyway Improvements north and South of Main between Sixth and Seventh, and Third and Fourth

\$420,000 - \$540,000

f. Seventh Street Improvements, from Grand to Colorado, not including signal support changes

\$620,000 - \$780,000

g. Rood Avenue Improvements between Seventh and Sixth, and First and Fourth

\$720,000 - \$900,000

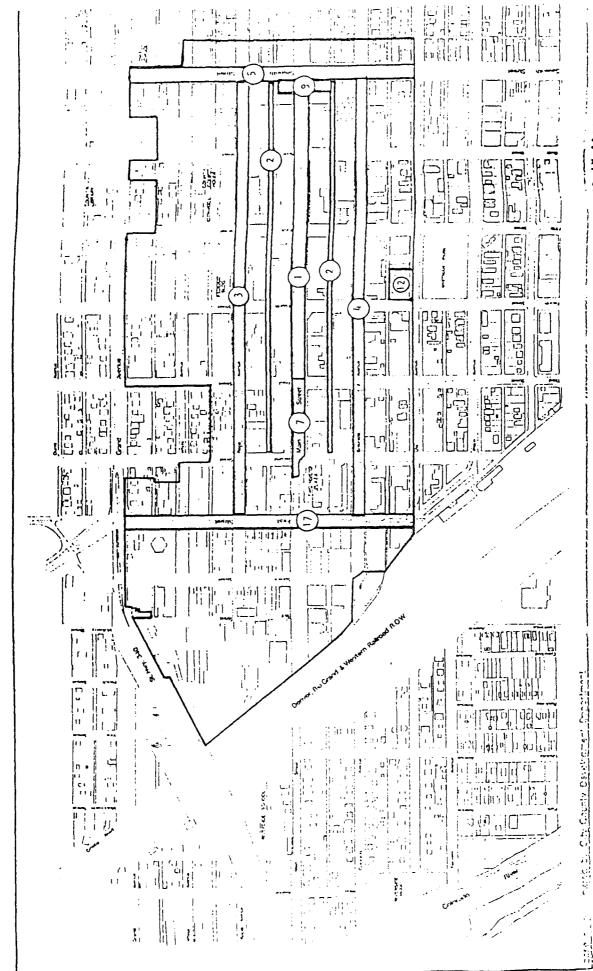
h. Colorado Avenue Improvements between Seventh and Sixth, and First and Fourth

\$720,000 - \$900,000

i. Seventh Street Improvements, from Colorado to Railroad Tracks

\$550,000 - \$685,000

As mentioned above, detailed costs of these and other projects will not be known until project specific planning and design has been accomplished. The cost of individual project planning and design has not been included in these estimates, but shall be included in the calculation of total cost for each project and may be financed in conjunction with the financing of the public improvement projects.



PUBLIC IMPROVEMENT PROJECT LOCATIONS (NUMBERS REFER TO SOME OF THE PROJECTS LISTED IN SECTION VII. 9.)

÷.

EXHIBIT E

-43-

SECTION VIII

REDEVELOPMENT AND RENOVATION PROJECT AREAS

A. GENERAL

- 1. The public facilities and improvements described in Section VII will provide some, but not all, of the needed incentives to the private sector to undertake desired redevelopment projects. Because of the difficulty in assembling small parcels with mixed ownerships into the large parcels necessary for redevelopment projects, the Authority and City will acquire key parcels and entire sites for priority redevelopment projects. Property so acquired can be cleared and prepared with utilities, surface treatment, landscaping and other amenities for lease or sale at fair value to redevelopers desiring to undertake a redevelopment project. Only qualified redevelopers submitting project plans consistent with this Plan and with any project specific criteria as determined by the Authority will be allowed to participate in projects on land acquired by the Authority and City.
- 2. The redevelopment areas, shown on the map in Exhibit F, establish a long-range land use and circulation framework for the future of the DDA Plan of Development area. Within each of the areas shown, redevelopment, both public and private, is intended to be predominantly concentrated within a certain type and to allow and provide for the redevelopment of properties at levels of intensity and density appropriate for the commercial and office center of the community. This Plan presents a flexible management concept for the downtown; the boundaries of the proposed areas make sense in light of today's opportunities, but must be regarded as indications of an intended future, not their literal representation.
- 3. This Plan will accommodate growth and change in two ways; by providing for the renovation and creative use of adaptable structures and properties which continue the community's heritage; and by providing for the redevelopment of properties unsuitable to further productive use and not providing a strong link to our heritage. It will concurrently balance downtown growth along both of these paths and proposes policies and programs which provide investment opportunities and returns to the community along both tracks.

- 4. The placement of public facilities, services and utilities described in Section VII will reflect this dual potential and future and provide a balance of incentives and management assistance.
- 5. Within each of the various areas shown in Exhibit F, growth management policies need to reflect the community's interests in sound property development. Sound principles of land planning need to be applied, and development concepts for district-wide areas need to be examined and reexamined.
- 6. The City and Authority, in accordance with Item A. 14. in Section VI of this Plan will acquire sites or key parcels appropriate for redevelopment projects. All purchasers of said sites or key parcels shall be obligated to develop the property in accordance with the provisions of this Plan and any design or development standards or criteria subsequently established by the City or Authority, to begin and complete the development of the property within a period of time which the Authority fixes as reasonable, and to comply with such other conditions as the City or Authority deem necessary to assure the achievement of the purposes of this Plan.

B. DESCRIPTIONS OF REDEVELOPMENT AREAS

- 1. Commercial Renovation District. The Shopping Park along Main Street is designated as a renovation district rather than redevelopment area, since the structures on Main Street provide strong opportunities for renovation rather than replacement. Historic district designation will be investigated, with the preservation of key structures a possibility in this area. Good building rehabilitation opportunities do exist. Restorations need to preserve architectural integrity, materials, sense of color, signage and the alignment of similar buildings elements.
- 2. Commercial Center Redevelopment Area. The Rood and Colorado corridors between Third and Seventh should be redeveloped with high intensity commercial emphasizing retail and service uses. Some properties will be appropriate for restoration or renovation work. This area is appropriate for the compatible integration of individual different uses.
- 3. Mixed-Use Redevelopment Area. Two Rivers Plaza provides an appropriate focus for a mixed-use development at the western terminus of the Shopping Park. This Plan calls for the combination of hotel, office and convention facilities

in a multi-block property, and proposes the use of parking lots for the staging and phasing of development and to insure flexibility in the trade and exchange of land. A multi-block project in this location could also provide for the performing arts or new state office facility. However, major projects in the mixed-use area will require an upgrading and replacement of current utility systems.

- 4. Primary Government and Professional Office Redevelopment Area. The existing City Hall, County Courthouse, Federal Building, Valley Federal building and Post Office, all north of Rood between Third and Sixth, offer the opportunities for significant massing of new government and professional office related buildings, the establishment of promenades and skyways connecting these buildings, and the location of a high-rise element for the skyline.
- 5. Secondary Government and Professional Office Redevelopment Area.

 The existing Police Station, Sheriff's Office, jail and Fire Station and available land offer the opportunity for new public safety, criminal justice, general government and associated professional office development.
- 6. Medium and Low Density Office Redevelopment Area. These areas should be developed at a smaller scale and intensity than the more central redevelopment areas with on-site parking and setbacks to provide a transition to existing older neighborhoods. Multi-family housing would be a compatible use in this area if the design is compatible.
- 7. Entrance Development District. The area west of First Street, south of State Highway 340 and north of Colorado is owned primarily in large parcels and would be appropriate for a large scale planned redevelopment project. This property is well enough located and large enough for development of a research or office park, high density housing, a regional transportation center, and a downtown food market. As an office or research park, it can provide a complement to the Two Rivers Plaza area immediately to the east. As a redevelopment parcel, it should be planned as a complete unit, with full mind given to the views it can provide of the downtown to those arriving from the west. Ultimate uses in this area will depend on the market analyses and site planning for the area.

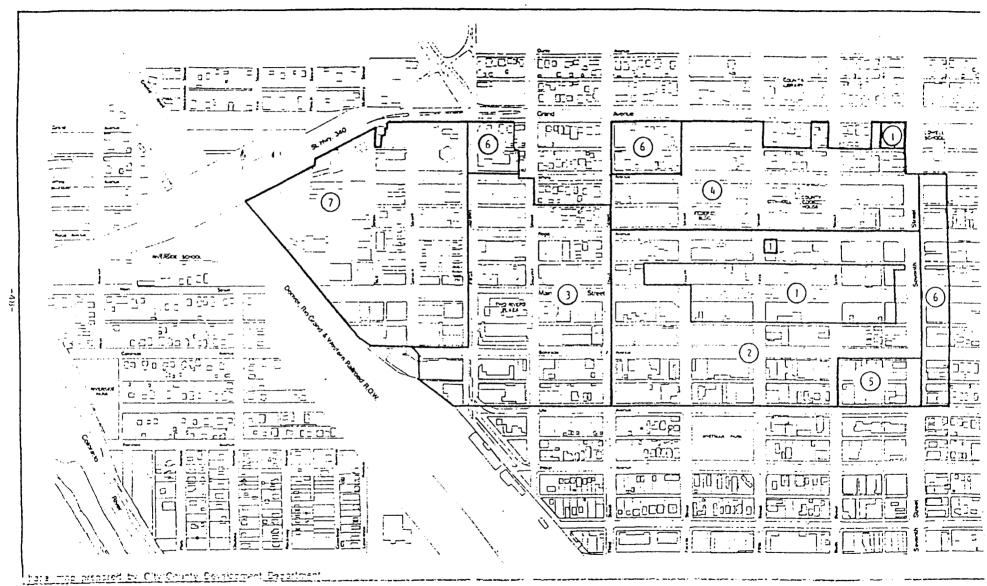
C. REDEVELOPMENT AREA BOUNDARIES

1. It should be reiterated that the boundaries and descriptions of the

renovation areas described in this section and shown in Exhibit F are general. Acutal redevelopment projects may not entirely conform to the uses or areas designated for each area. Redevelopment projects, however, will be compatible with adjacent and surrounding uses. Various development incentives described in this Plan will be used to encourage redevelopment projects in appropriate locations. Revised zoning regulations called for and discussed in the Plan to be undertaken subsequent to adoption of this Plan will reference and reflect the redevelopment area boundaries and descriptions contained in this Section VIII.

- 2. The Commercial Renovation District, designated by the Number 1 on Exhibit F, consists of both sides of Main Street in a majority of the Shopping Park and two sites separate from Main Street. The Main Street properties and the other two sites (the IOOF Building and the two large residences on the southwest corner of Seventh and Grand) have been designated for commercial renovation because:
- a. The structures therein comply with the criteria prescribed in S39-5-105 C.R.S. 1973 as amended, for the application of the five year deferral.
- b. The structures therein exemplify the history of the development of Grand Junction and contribute significantly to the physical and visual character of the downtown.
- c. Many of the structures therein, because of their age and lack of proper maintenance, contribute to life, health, and fire safety problems. The provision of the five year deferral on increases in assessed value resulting from renovation will provide an incentive to alleviate the safety problems and retain the visual character of the buildings.

- e



DDA PLAN OF DEVELOPMENT REDEVELOPMENT AREAS (NUMBERS REFER TO THE DESCRIPTIONS LISTED IN SECTION VIII.B.

DECEMBER 1981

SECTION IX

PROJECT FINANCING

A. FINANCING MECHANISMS

- 1. Any and all methods legally available to the City and/or Authority may be used to finance the public improvements described or anticipated in this Plan. Those methods include but are not limited to:
 - a. Property tax increment financing
 - b. Sales tax increment financing
 - c. General obligation bond financing
 - d. Municipal revenue bond financing
 - e. General improvement district financing
 - f. Local improvement district and special assessment financing
 - g. Mall improvement and maintenance district financing
 - h. Tax anticipation notes and warrants
 - i. Installment purchasing
 - j. Short term notes and loans
 - k. Tax exempt mortgage financing
 - 1. Industrial development revenue bond financing
 - m. Conventional financing
- 2. These methods can be combined to finance individual portions of projects or whole projects as the City and Authority deem appropriate at the time projects are undertaken. These methods can also be used insofar as legally allowable to pay the principal of and interest on and to establish reserves for indebtedness (whether funded, refunded, assumed or otherwise) incurred by the City or Authority to finance or refinance in whole or in part, the projects contained in this Plan.

B. TAX INCREMENT FINANCING

1. Colorado Statute in S31-25-807 C.R.S. 1973 as amended, provides for the Authority and City, through the adoption of a Plan of Development to create a Plan of Development area utilizing either or both property and municipal sales taxes for a period not to exceed twenty-five years. Both property and municipal sales tax increments derived from the Plan of Development area will be used to redeem bonds issued to finance all or a portion of the cost of

projects within the Plan of Development area as described in this Plan. The following information describes the division of funds necessary to implement the tax increment mechanism for the City of Grand Junction and Grand Junction Downtown Development Authority under this Plan. This description relates to all property and municipal sales taxes generated within the Plan of Development area.

- a. The effective date of this Plan shall be December 16, 1981, that date being subsequent to September 9, 1981, the last date of certification of valuation for assessment of taxable property within the boundaries of the Plan of Development area. The base year for property tax valuation shall be 1981.
- b. The City shall establish, in the first calendar quarter of 1982, a tax increment revenue fund for the deposit of all funds generated pursuant to the division of property and municipal sales tax revenue described in this Section IX.B., other funds generated by tax increment financed projects, and any other funds so designated by the City and the Authority.
- c. Municipal sales taxes collected in the Plan of Development area for the twelve month period ending on the last day of the month (November 30, 1981) prior to the effective date of this Plan (December 16, 1981) shall be calculated by the City Finance Director and certified to the City and Authority prior to April 1, 1982. The twelve month period base year for the division of sales taxes shall be December 1, 1980 through November 30, 1981.
- d. The property and municipal sales tax shall be divided according to S31-25-807, C.R.S. 1973 as amended, for a period of twenty-five years from the effective date of this Plan unless the City and Authority deem that all of the projects anticipated in this Plan have been accomplished and all debts incurred to finance those projects have been repaid or otherwise disposed of in which event the City and Authority may declare the Plan implemented. Thenceforward, all taxes upon taxable property and total municipal sales tax collections derived from the Plan of Development area shall be paid into the funds of the respective public bodies.
- e. The division of municipal sales taxes generated and collected from within the Plan of Development area after November 30, 1981, shall be:
- 1.) The base year amount shall be paid into the funds of the City annually commencing on December 1, of each year.

- 2.) Twenty percent (20%) of the incremental amount in excess of the base year amount shall be paid into the funds of the municipality.
- 3.) Eighty percent (80%) of the incremental amount in excess of the base year amount shall be paid into the tax increment revenue fund.
- 4.) Payment of incremental funds into the tax increment revenue fund shall commence only after the base year amount has been collected and paid into the funds of the muncipality. Thereafter and until November 30 of each year the percentages described in subsections 2. and 3. above shall be paid into the funds of the municipality and the tax increment revenue fund.
- 5.) All interest earned on the deposit or investment of funds allocated to the tax increment revenue fund shall be paid into the tax increment revenue fund.
- f. All tax increment revenues described in this Section IX.B. will be irrevocably pledged by the City for the payment of the principal of the interest on and any premiums due in connection with bonds, loans, advances and indebtedness of the City and Authority only after the question of issuing such bonds or otherwise providing for such loans, advances, or indebtedness and the question of any such intended pledge are first submitted for approval to the qualified electors of the Downtown Development Authority district at a special election to be held for that purpose. Any such election shall be called by resolution of the Board of the Authority adopted at a regular or special meeting thereof and approved by the City Council by a vote of a majority of the members thereof at least 30 days prior to such election. It is anticipated that such election shall be held in the second half of calendar year 1982, or the first half of calendar year 1983. Any and all funds paid into the tax increment revenue fund prior to the approval of the debt question at a special election shall be retained in the tax increment fund until such election has been held and debt authorized.
- g. Subsequent to authorization of debt and issuance of bonds, the City shall establish such other funds and accounts as may be necessary to:
 - 1.) Service the debt on bonds, loans, notes and advances
- 2.) Create a debt service reserve to cover a portion of the debt service on bonds, notes, loans or advances
 - 2. Pursuant to an election authorizing the issuance of tax increment bonds,

the City Council shall by ordinance authorize the issuance of bonds. Said ordinance shall adequately describe the flow of funds and priority of expenditures associated with each issue and relating to prior or subsequent issues.

C. COMMERCIAL RENOVATION DISTRICT DESIGNATION

- 1. Colorado Statute S39-5-105 C.R.S. 1973 as amended, provides for a five year deferral in the increase of assessed value of a property more than thirty years old as a result of any renovation done to the property. The commercial renovation districts called for in this Plan are described in Exhibit C and in Section VIII.C. The designation of the commercial renovation areas will result in property owners being able to save the amount their property tax liability would have increased due to the renovation for a period of five years. The amount saved could be used to amortize the cost of the renovation thereby acting as an incentive for commercial renovations within the designated areas.
- 2. With the adoption of this Plan, the areas described in Exhibit C shall be designated commercial renovation areas under S39-5-105 C.R.S. 1973 as amended. Any renovations undertaken to property within the commercial renovation districts after the effective date of this Plan shall not result in any increase in the assessed value of the properties so renovated for a period of five years from the date of completion of the renovation unless the property is sold.

SECTION X

AMENDMENTS TO THE PLAN OF DEVELOPMENT AND FUTURE INCLUSIONS TO THE DOMINTOWN

allows (uture decisions to ceal with this must, therefore, be flexible and allow for maker with amendments.

B. MODIFICATIONS TO AND VARIATION FROM THE APPROVED PLAN

- 1. This Plan may be modified pursuant to the provisions of the control Downtown Development Authority Law governing such modifications, including \$31-25-807 C.R.S. 1973 as amended.
- 2. Where a literal enforcement of the provisions contained in this Plan would constitute an unreasonable limitation beyond the intent and purpose of these provisions, the Authority and City may in specific cases allow minor variances from these provisions.

C. FUTURE INCLUSIONS OF PROPERTY TO THE AUTHORITY DISTRICT

- 1. Colorado law allows new property to be added to the Downtown Development Authority if such property is adjacent to existing property, and the property owner requests inclusion and provides proof of ownership. The Downtown Development Authority has already included several properties at owner request.
- 2. As Johnson, Johnson & Roy, Inc., indicated in their Downtown Development Strategy, the problems of the Grand Junction central business district are closely tied to the Grand Junction Downtown Development Strategy Plan area, described as the area within the City limits of Grand Junction, circumscribed by Ouray Avenue on the north, Twelfth Street on the east, the alley south of South Street on the south, and the railroad tracks on the west. Hopefully, the boundaries of the two may one day coincide so that management and planning can be facilitated.
- 3. However, until that time, guidelines need to be established to direct the growth of the Downtown Development Authority. Therefore, future inclusions should satisfy the following criteria as much as possible.

- a. Included property should be property that faces the same problems as that property already within the Downtown Development Authority.
- b. Included property should be adjacent to the Downtown Development Authority, but need not be adjacent at more than one point.
- c. A patchwork effect should be avoided, however, inclusions which tend to reach areas with a community of interest similar to that of property within the Downtown Development Authority will be encouraged.
- d. It is anticipated that inclusions may be more rapid along corridors into the Downtown Development Authority and these should be encouraged to facilitate management of the entry areas to downtown.
- e. Inclusions between corridors should be allowed when they tend to show a uniform pattern of filling the area between corridors already included.
- f. Areas outside the downtown area, as defined in the Downtown Development Strategy, should not be allowed.
- g. Inclusions which would strengthen the character and economic base of the central business district, even though not of commercial property, should be encouraged.
- h. Each inclusion, at the time a petition is considered by the Authority Board of Directors, should be designated for inclusion as:
 - 1.) A Commercial Renovation District
- 2.) An inclusion to the Plan of Development area within which tax increment financing is utilized under this Plan of Development.
- 3.) An inclusion without designation, which inclusion may become part of a future Plan of Development area.
- 4. Commercial renovation districts allowing the tax deferral and the Plan of Development area are mutually exclusive, and therefore, it is anticipated that no new renovation areas can be created within the perimeter of the initial tax increment district. However, commercial renovation areas may be created if new property is subsequently added to the Downtown Development Anthority in accordance with Section X.C.3. above, provided the building conditions prescribed in C.R.S. 39-5-105, 1973 as amended, exist at the time the property is included and a commercial renovation area designation will further the purposes of and assist in the implementation of this Plan as it exists at the time of the inclusion.

- 5. This Plan of Development designates areas in which tax increment financing will be used. Once the district boundaries are formed, additions may be made by complying with the necessary procedures to amend the Plan of Development. However, it is anticipated that once there is an election to pledge tax increment revenues, it could become burdensome to amend the boundaries of the tax increment district. Therefore, any subsequent inclusions to the Authority district which will also be included in the initial tax increment district should be accomplished according to the procedures in C.R.S. S31-25-807 and 822 and by this Section X of this Plan.
- 6. With these guidelines, the Downtown Development Authority can, hopefully, grow to a size necessary to assist in meeting the challenges of the future, but do so within a framework of controlled expansion.



GRAND JUNCTION DOWNTOWN DEVELOPMENT AUTHORITY INTERIM PLAN OF DEVELOPMENT RELATING TO STREET VENDORS

The Grand Junction Downtown Development Authority supports and encourages the permitting of street vendors, sidewalk cafes, and special entertainment events on the public right-of-way in the downtown Shopping Park. Vendors, sidewalk cafes, and special events assist in creating an atmosphere in the downtown that will draw people. Special street activities should appropriately be located in the Shopping Park where the public right-of-way of Main Street has been substantially altered in physical form so as to be condusive to allow for semi-permanent structures, kiosks, carts and the like, and because traffic on Main Street within the Shopping Park is controlled at low speeds with stops at intersections and at mid-block, allowing for street vendors and other activities on public property. activity of this nature will generate additional pedestrian and vehicular traffic into and within the downtown area. Additional traffic will enhance the image of the entire downtown area and will help to generate increased retail sales.

The Downtown Development Authority, as a separate part of the plan of development, is recommending a preferred mix of retail opportunities in the downtown area, so as to balance the city-wide and downtown retail market opportunities. The street vendors, special events, and special use permits described in this part will assist in establishing a preferred retail mix in the downtown. In the short term, street vendors will augment the availability of retail merchandis in the downtown. It is the express intent of the street vendor program to supplement and complement existing retail businesses, rather than to supplant them. The Shopping Park has been used by the City, downtown merchants, service clubs, and other organizations for parades, special fund raising events, etc. since it was contructed in 1963 for these same purposes.

I. Because of the wider sidewalks in many locations on the Shopping Park, restaurants are encouraged to expand their seating areas onto the sidewalk where space permits. Existing restaurants are encouraged to do this in order to integrate the interior of their establishments and the atmosphere of a restaurant with the Shopping Park. Because existing restaurants maintain the necessary Department of Health and Department of Revenue permits to undertake such an activity and because they maintain existing food and beverage preparation facilities, it will be relatively easy for existing establishments to expand. In no event will the width of the sidewalk be reduced beyond ten feet or will any sidewalk seating area be allowed to constrain or unnecessarily restrict pedestrian traffic. All requirements for sidewalk eating areas established by the Department of Health and the Department of Revenue shall be complied with.

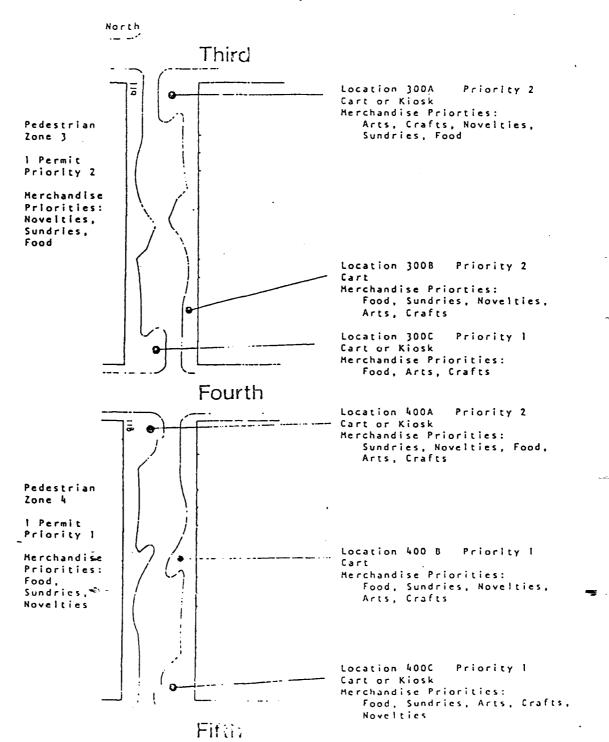
- 2. The street vendor program encourages street vending carts, semi-permanent kiosk structures, pedestrian vendors and roving entertainers. The mode the individual vendor determines is most suitable to him and for the sale of his merchandise within these categories is acceptable provided that the number of permits for carts, kiosks, and pedestrian vendors does not exceed the number of locations specified in this part.
- 3. Because it is the intent of the DDA to balance the retail mix of the downtown area, it is important that the location of and merchandise sold by street vendors complement rather than conflict with businesses located in permanent structures on private property. Therefore, it would be inappropriate for a street vendor to be selling the same merchandise lines on a public right-of-way as those being sold by a business immediately adjacent located in a private permanent structure. Prior to the issuance of a permit, a vendor applying for a kiosk, mobile vending cart or sidewalk restaurant permit will be required to receive the written concurrence of not less than 2/3 of the operating businesses within a 75 foot raduis of the location in which he would establish his vending operation.
- 4. Permits will be allowed to vendors based upon the line of merchandise a vendor proposed to sell. Any change in merchandise lines will void the permit. Types of goods sold by street vendors will be limited in accordance with the preferred retail mix. In general, because of the semi-permanent nature of street vendor operations, the lack of space for storing inventory and displaying merchandise and because the intent of the program is to complement existing retail opportunities, merchandise lines to be permitted for sale will be limited to perishable goods, foodstuffs, hand-crafted products, artworks, sundries (candy, cigarettes, newspapers, magazines, etc.), and novelty items.
- 5. All vendors shall sell from the specific location or zone permitted as shown on the map in this part. Merchandise lines shall be specified in the issuance of a permit. Plans and specifications, including the design, color, size, and position of carts and temporary kiosks, will be submitted and reviewed for compliance with design guidelines for the downtown prior to the issuance of a permit. Vendors will not be allowed to utilize audio inducements to advertise their merchandise or to encourage sales, because audio inducements and advertising will adversely affect the tranquility of the Shopping Park. Permitted street entertainers will be exepted from this provision.
- 6. Because the Downtown Development Authority is encouraging small business entrepreneurship in the downtown and a diversity in business ownership, any individual or organization may obtain only one vending permit (excluding special use permits) to be effective at the same point in time. Special use permits, because of their very short duration, will be excluded from limitation. Special use permits, however, shall be awarded in accordance with traditional special uses of the Shopping Park, i.e., Farm and Ranch Days, Pancake Breakfast,

Art Festival, etc. Conflicting special use permits will not be issued. Coterminus special permits that will complement each other and the downtown will be issued.

- 7. Special use permits and vendor permits will be available at no cost to non-profit and charitable organizations undertaking their efforts with volunteers, provided that the gross proceeds are contributed to a charitable purpose.
- 8. Individuals and/or organizations receiving permits may renew permits by reapplying and submitting the fee any number of times except: 1) when a permit has not been used for a majority of the time for which it was issued, 2) when a permit is not used in accordance with the terms of its issuance, 3) when reasonable complaints are received relating to the permittee or permitted operation, and, 4) for failure to comply with the ordained provisions relating to insurance, maintenance of the area, etc. If it is determined that a permitted vending operation creates congestion of sidewalks or streets or in any other way interferes with activity on Main Street through no fault of the vendor, a permit may be resissued for the remaining period of time authorized by the first permit at a different location at no cost.
- 9. Attachment 1A indicates the locations and zones for which kiosk, cart and pedestrian vendor permits will be used. The locations for kiosk and cart permits, three per block, are those that were determined would create the least pedestrian interference and cause the least amount of interference with existing street activities. These locations may need to be changed from time to time as street activities change and needs and demands are adjusted. As retail operations relocate on the Shopping Park, the potential for conflicts with street vendors will occur; therefore, changes in the locations of the vendors will be undertaken through the relocation of the vending permit rather than revocation.
- 10. The priority uses by merchandise line at each vendor location are also shown on Attachment IA. The uses listed were determined after considering the existing retail activities and pedestrian traffic generators in each area. The uses specified in each location will enhance pedestrian activities within the Shopping Park, but may need to be adjusted as the retail mix in the downtown thanges or as pedestrian traffic patterns change.

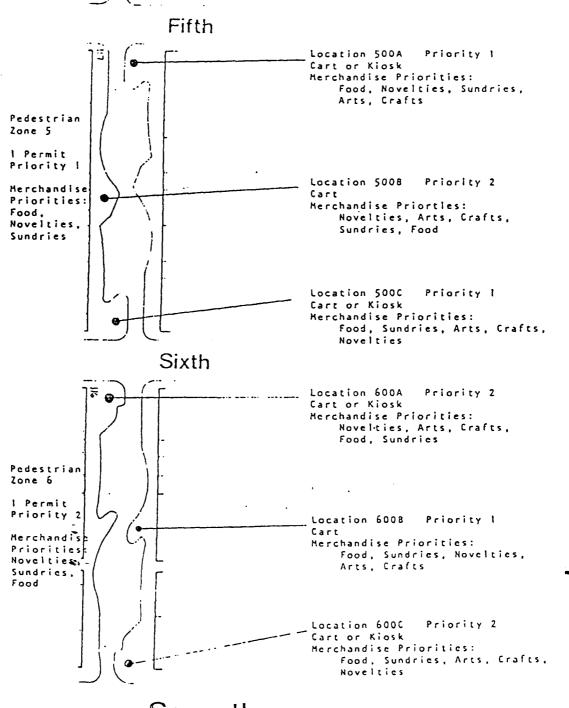
ATTACHMENT 1A

Zones 3 and 4



The second of the second secon

North



Grand Junction Downtown Development Authority

200 North Sixth Street, Suite 204 P.O. Box 296

Grand Junction, Colorado 81502 Phone (303) 245-2926

March 15, 1983

MEMO

TO:

Jim Wysocki

FROM:

Skip Grkovic Seut

SUBJECT:

1983 Amendments to the DDA Plan of

Development

At the time the DDA Plan of Development was adopted, it was anticipated that periodic amendments to the Plan would be necessary as new property was included in the DDA district boundary, state laws were changed, general conditions in the downtown changed, or as project priorities were adjusted. The first amendment was made last April and, because of the long drawn out process required to amend the Plan, it was decided to amend the Plan only once a year. The amendment should occur prior to May 1 of each year because that is the annual deadline for adding property to the district tax roll in the Assessor's office. Amendments to the Plan require both an ordinance to amend the DDA boundary and a Council Resolution adopting the Plan amendments.

We would like to schedule both the ordinance and the resolution in April. The schedule is proposed as follows:

Friday, March 25

DDA Board

- 1) Accepts additional Petitions for Inclusion and requests City Council to amend the DDA boundary.
- 2) Adopts amendments to the DDA Plan of Development.

Wednesday, April 6

City Council

- 1) Considers the ordinance amending the DDA boundary on first reading.
- 2) Accepts the submission of the Plan of Development amendments and refers them to the Planning Commission for review and comment.

Tuesday, April 12

Planning Commission

 Reviews and comments on DDA Plan of Development amendments.

Wednesday, April 20

City Council

- Considers the ordinance amending the DDA boundary on second reading.
- 2) After a public hearing, considers a resolution adopting the 1983 Amendments to the DDA Plan of Development.

Memo to Jim Wysocki March 15, 1983 Page 2

This year's amendments to the DDA Plan of Development include three major items,

- 1. Expansion of the Tax Increment District boundary to coincide with the expanded boundaries of the DDA due to new inclusions.
- 2. Elimination of the Commercial Renovation District designations (except for the Henry, Mayo, Berry property). The Legislature is repealing the statute which allows for Commercial Renovation Tax incentives because the constitutional amendment passed last October called for it. (Henry, Mayo and Berry are the only property owners to take advantage of the five-year renovation tax incentive and we are hoping they will be allowed to keep it.)
- 3. Inclusion of the property which was in the Commercial Renovation Districts into the Property and Sales Tax Increment Districts. This will probably require a modification in the base year for the Sales Tax Increment District - John Tasker is working with me on it.

If you have any questions, please give me a call.

GMG: lo

cc: DDA Board
Joe Skinner
Neva Lockhart
Jerry Ashby
John Tasker

المرابع

Grand Junction Downtown Development Authority

200 North Sixth Street, Suite 204 P.O. Box 296 Grand Junction, Colorado 81502 Phone (303) 245-2926

AMENDMENT

TO THE

DOWNTOWN DEVELOPMENT AUTHORITY

PLAN OF DEVELOPMENT

FOR GRAND JUNCTION, COLORADO

Including The Designation Of

Commercial Renovation Districts

And A Plan Of Development Area

Within Which

Tax Increment Financing Will Be Utilized

PREPARED BY:

Grand Junction

Downtown Development Authority



EFFECTIVE DATE OF PLAN: DECEMBER 16, 1981 EFFECTIVE DATE OF AMENDMENT: JUNE 2, 1982

RESOLUTION Lo. 35-8APPROVING AMENDMENTS TO THE PLAN OF DEVELOPMENT FOR THE GRAND JUNCTION, COLORADO, DOWNTOWN DEVELOPMENT AUTHORITY

WHEREAS, the Grand Junction, Colorado, Downtown Development Authority (the Authority) has adopted a Plan of Development for the central business district within the boundaries of the Authority and such plan of development was approved by the Grand Junction, Colorado, City Council (the Council) on December 16, 1981; and

WHEREAS, since the approval of such plan of development, several individuals, pursuant to C.R.S. 1973, §31-25-822, as amended, and Article X of the Authority's Plan of Development, have petitioned for inclusion within the boundaries of the Grand Junction, Colorado, Downtown Development Authority, and the boundaries of the Grand Junction, Colorado, Downtown Development Authority were expanded by the Council by Ordinance 2045; and

WHEREAS, on May 7, 1982, the Board of the Authority passed a Resolution amending the Plan of Development to show such boundary changes and to make other minor changes in the Plan of Development; and

WHEREAS, such amendments were submitted to the Council on May 19, 1982, at which time the Council referred the Plan of Development to the City Planning Commission for its review and recommendations; and

WHEREAS, the Planning Commission has made written its recommendations to the City Council concerning the Plan of Development, which recommendations are attached hereto as Exhibit F; and

WHEREAS, a Notice of Public Hearing before the City Council was given by publication once by one publication during the week immediately preceding the hearing in The Daily Sentinel, a newspaper having a general circulation in the City, on May 28, 1982; and

WHEREAS, a Public Hearing was held before the City Council on June 2, 1982, wherein comments were taken from those in attendance concerning the Plan of Development; and

WHEREAS, Mesa County Valley School District #51, within which the entire Plan of Development area designated in the amendments to the Plan of Development lies, was permitted to participate in an advisory capacity with respect to the amendments of the Plan of Development of the provision for the utilization of tax increment financing and, furthermore, has petitioned for the inclusion of its property within the boundaries of the authority; and

WHEREAS, the City Council has been adequately informed in this matter because of public input prior to the amendments of the Plan of Development, public hearing on the amendments to the Plan of Development, the evidence presented, and the Plan of Development previously adopted, a review of the previous Resolution passed, and personal knowledge of the members of the Council,

NOW, THEREFORE, BE IT RESOLVED by the City Council of the City of Grand Junction, Colorado, that:

- 1. The findings made by the Council in the Resolution adopting the Plan of Development on December 16, 1981, concerning the existence of blight within the authority within the meaning of §31-25-802(1.5), of Colorado Revised Statutes, 1973, as amended, still exist there being no substantial change within such area between December 16, 1981, and June 2, 1982.
- 2. The Council hereby finds and determines that the approval of the amendments to the Plan of Development will serve a public use; will promote the health, safety, prosperity, security, and general welfare of the inhabitants of the City and of its central business district; will halt or prevent the deterioration of property values or structures within said central business district; will halt or prevent the growth of blighted areas within said district; will assist the City and the Authority in the development and redevelopment of said district and in the overall planning to restore or provide for the continuance of the health thereof; and will be of specific benefit to the property to be included within the amended boundaries of the Authority.
- 3. The amendments to the Plan of Development are hereby approved by the Council, and the Authority is authorized to undertake development projects as described in the amended Plan of Development.
- 4. The Plan of Development is hereby amended in the following respects:
- A. The boundaries of the Grand Junction, Colorado, Downtown Development Authority, are amended to read as shown on the attached Exhibit "A", and Pages 8, 9 and 10 of the Plan of Development are amended by substituting Pages 8(a), 9(a), 10(a), 10(ab), 10(ac) and 10(ad) in the form of Exhibit "A".

- B. The boundaries of the Plan of Development area within which tax increment financing will be used are amended to read as shown on the attached Exhibit "B" and Pages 11, 12 and 13 of the Plan of Development are amended by substituting pages 11(a), 12(a), 13(a), 13(ab), 13(ac), 13(ad) and 13(ae) in the form of Exhibit "B".
- C. The boundaries of the Plan of Development area for commercial renovation districts are amended to read as shown on Exhibit "C" and Page 14 of the Plan of Development is amended by substituting Page 14(a) in the form of Exhibit "C".
- D. The map of the boundaries of the Grand Junction, Colorado, Downtown Development Authority is amended to read as shown on the attached Exhibit "D" and Page 15 of the Plan of Development is amended by substituting Page 15(a) in the form of Exhibit "D".
- E. Page 19 of the Plan of Development is amended as shown on the attached Exhibit "E" to show further statutory requirements and legal actions taken toward the implementation of the Downtown Development Authority Plan of Development and the planned events lending to the election for the authorization to pledge tax increment revenue, and Page 19 shown of the Plan of Development is amended by substituting Page 19(a) and Page 19(ab) in the form of Exhibit "E".
- F. Section VI, Plan Implementation Activities, (B) Implementation Tools, Paragraph 4, Page 20 is amended to read as follows:
- "4. Improvement (General Improvement) and special improvement districts offer an opportunity to fund public improvements. Such districts may be of importance here as an overlay to allow wider improvement throughout the downtown area. General improvement districts become a taxing unit with the power to construct or install public improvements including off street parking facilities."
- 5. The separate special fund of the City created by the Resolution by the Council of December 16, 1981, and designated as the "Tax Increment Fund" shall continue to receive the deposit of the ad valorem and municipal sales tax increment funds described in Section 31-25-807, Colorado Revised Statutes 1973, as amended, and derived from and attributable to development and redevelopment within the Plan of Development Area, as amended, in which tax increment financing is used. Said funds shall be held, invested, reinvested and applied as permitted by law. For the purpose of ascertaining the amount of funds to be deposited in the Tax

Increment Fund as provided by law, the County Assessor is hereby requested to certify to the City Council With Edition the valuation for assessment of such Plan of Development Area as of the date of the last certification. For the same purpose, the City Finance Director is hereby directed to certify to the City Council on or before September 1, 1982, the amount of municipal sales taxes collected within such Plan of Development Area for the period from June 1, 1981, to May 31, 1982.

- 6. Those parcels described on page 14a of the amended Plan of Development are a part of a development or redevelopment area designated by the City Council pursuant to Section 39-5-105, Colorado Revised Statutes 1973, as amended, and commercial buildings or structures on such parcels are therefore entitled to the benefits granted under said statute.
- 7. No public servant of the City who is authorized to take part in any manner in preparing, presenting, or approving the Plan of Development or any contract contemplated thereby has a potential interest in the Plan of Development or any such contract which has not been disclosed in accordance with the requirements of Section 18-8-308, Colorado Revised Statutes 1973, as amended, and no such public servant has received any pecuniary benefit from the Plan of Development or any such contract.
- 8. If any provision of this Resolution is judicially adjudged invalid or unenforceable, such judgment shall not affect the remaining provisions hereof, it being the intention of the City Council that the provisions hereof are severable.
- 9. This Resolution shall be effective immediately upon its adoption and approval.

ADOPTED AND APPROVED this _____, 1982.

CITY OF GRAND JUNCTION, COLORADO

By: Ruis 73 cml
President, City Council

(CITY) (SEAL)

ATTEST:

City Clerk

RESOLUTION
BY THE BOARD OF DIRECTORS OF THE
GRAND JUNCTION, COLORADO,
DOWNTOWN DEVELOPMENT AUTHORITY
AMENDING THE PLAN OF DEVELOPMENT

WHEREAS, the City Council of the City of Grand Junction, Colorado, on December 16, 1981, adopted and approved a resolution approving the Plan of Development of the Grand Junction, Colorado, Downtown Development Authority; and

WHEREAS, since that time, several individuals, pursuant to C.R.S. 1973, \$31-25-822, as amended, and Article X of the Downtown Development Authority Plan of Development, have petitioned for inclusion within the boundaries of the Grand Junction, Colorado, Downtown Development Authority; and

WHEREAS, such petitions have been approved by the Board of the Grand Junction Downtown Development Authority and the City Council of the City of Grand Junction, Colorado; and

WHEREAS, conditions within the Downtown Development Authority exist in substantially the same manner as described in Section IV of the Plan of Development; and

WHEREAS, it is appropriate and desirable to update the Plan of Development to show the inclusion of such property, to show further work done toward a bond election, and to show other minor changes in the Plan of Development; and

WHEREAS. Mesa County Valley School District #51, within which the entire area of development designated in the Plan of Development lies, has continued to participate in an advisory capacity with respect to the inclusion in the Plan of Development of the provision for utilization of tax increment financing;

IT IS, THEREFORE, RESOLVED THAT:

- 1. The Board finds all property included within the boundaries of the Downtown Development Authority since the adoption of the Plan of Development are subject to and exist in areas of blight within the meaning of C.R.S. 1973, $\S31-25-802(1.5)$ as amended, based upon the findings of this Board by that Resolution passed December 2, 1981, adopting a Plan of Development.
- 2. The boundaries of the Grand Junction, Colorado, Downtown Development Authority, are amended to read as shown on the attached

Exhibit "A", and Pages 8, 9 and 10 of the Plan of Development are amended by substituting Pages 8(a), 9(a), 10(a), 10(ab), 10(ac) and 10(ad) in the form of Exhibit "A".

- 3. The boundaries of the Plan of Development area within which tax increment financing will be used are amended to read as shown on the attached Exhibit "B" and Pages 11, 12 and 13 of the Plan of Development are amended by substituting pages 11(a), 12(a) 13(a), 13(ab), 13(ac), 13(ad) and 13(ae) in the form of Exhibit "B".
- 4. The boundaries of the Plan of Development area for commercial renovation districts are amended to read as shown on Exhibit "C" and Page 14 of the Plan of Development is amended by substituting Page 14(a) in the form of Exhibit "C".
- 5. The map of the boundaries of the Grand Junction, Colorado, Downtown Development Authority is amended to read as shown on the attached Exhibit "D" and Page 15 of the Plan of Development is amended by substituting Page 15(a) in the form of Exhibit "D".
- 6. Page 19 of the Plan of Development is amended as shown on the attached Exhibit "E" to show further statutory requirements and legal actions taken toward the implementation of the Downtown Development Authority Plan of Development and the planned events leading to the election for the authorization to pledge tax increment revenue, and Page 19 shown of the Plan of Development is amended by substituting Page 19(a) and Page 19(ab) in the form of Exhibit "E".
- 7. Section VI, Plan Implementation Activities, (B) Implementation Tools, Paragraph 4, Page 20 is amended to read as follows:
- "4. Improvement (General Improvement) and special improvement districts offer an opportunity to fund public improvements. Such districts may be of importance here as an overlay to allow wider improvement throughout the downtown area. General improvement districts become a taxing unit with the power to construct or install public improvements including off street parking facilities."
- 3. The Plan of Development for the Grand Junction, Colorado, Downtown Development Authority is amended as stated herein subject to the approval of the City Council of Grand Junction, Colorado.
- 9. Such Plan of Development amendments shall be submitted to the City Council of Grand Junction, Colorado, with a request that they immediately submit said Plan of Development amendments to the Planning Commission for their written recommendations; and that the City Council hold a public hearing on such Plan of Development amendments, after public notice, and that the City council be requested to approve such

Plan of Development amendments and incorporate said amendments into the Plan of Davelopment.

- The City Council is requested to ask the County Assessor to 10. certify to the City Council the valuation for assessement of the new property included within the Plan of Development area as of the date of the last certification, and the City Council is further requested to direct the City Finance Director to certify on or before September 1, 1982, the amount of municipal sales taxes collected within the new inclusions to the Plan of Development area for the period from June 1, 1981 to May 31, 1982.
- No Board member nor any employee of the Board with a specific financial interest, as defined in C.R.S. 1973, \$31-25-819, as amended, in the adoption of this Resolution has voted thereon or otherwise participated in its preparation or failed to make such interest known to the Board.
- If any part of this Resolution is judicially adjudged invalid or unenforceable, such judgment shall not effect the remaining provisions, it being the intention of the Board that the provisions hereof are severable.

INTRODUCED, READ, PASSED AND ADOPTED this 14th day of May, 1982.

Pat Gormley,

Chairman of the Board

Grand Junction, Colorado

Downtown Development Authority

ATTEST:

Sandra Gose, Secretary Grand Junction, Colorado

Downtown Development Authority

EXHIBIT "A"

BOUNDARIES OF THE GRAND JUNCTION, COLORADO DOWNTOWN DEVELOPMENT AUTHORITY

Beginning at the Northwest Corner of Wilson's Subdivision of Block 2 of Hobley's Subdivision; thence East along the South right-of-way line of Grand Avenue to the North corner point common to Lots 4 and 5 of Block 78, City of Grand Junction; thence North to a point on the North right-of-way line of Grand Avenue; which point is 15.835 feet West of the East boundary line of Lot 20, Block 77, City of Grand Junction; thence North to the North right-of-way line of the East-West alley in said Block 77; thence East to the Southernly point common to Lots 10 and 11, Block 77, City of Grand Junction; thence North along the Western boundary of said Lot 11 to the Southern right-of-way line of Ouray Avenue; thence East along the South right-of-way line of Ouray Avenue to the West right-of-way line of 3rd Street; thence South along the West right-of-way line of 3rd Street to the North right-of-way line of Grand Avenue; thence West along the North right-ofway line of Grand Avenue to the Southern point common to Lots 20 and 21, Block 76, City of Grand Junction; thence Southerly to the Northerly common corner of Lots 12 and 13 in Block 79, City of Grand Junction, thence South along the common lot line to a point on the South right-of-way line of the East-West alleywin Block 79, City of Grand Junction; thence West along such South right-of-way line to a point 12 feet West of the Eastern line of Lot 7, Block 79, City of Grand Junction; thence North to the South right-of-way line of Grand Avenue; thence West to the North corner point common to Lots 9 and 10 of Block 78, City of Grand Junction; thence South along the common line of Lots 9 and 10 and the common line of Lots 15

and 16, all in Block 78, to the South right-of-way line of White Avenue; thence East to the West right-of-way line of 2nd Street; thence South to the North right-of-way line of the East-West alley in Block 99, City of Grand Junction; thence East along the North line of the East-West alley Block 98, City of Grand Junction, to the West right-of-way line of 3rd Street; thence North along the West right-of-way line of 3rd Street to the South right-of-way line of Grand Avenue; thence East along the South right-of-way line of Grand Avenue to the Northwest corner of Lot 12, Block 80, City of Grand Junction; thence in a Northerly direction to the Southwest corner of Lot 21, Block 75, City of Grand Junction; thence North along the West line of Lot 21, Block 75, to the North right-of-way of the East-West alley in Block 75; thence West along the North right-of-way of the East-West alley in Block 75 to the Southwest corner of Lot 9, Block 75, City of Grand Junction; thence North along the West line of Lot 9, Block 75, to the South right-of-way line of Ouray Avenue; thence East along the South right-of-way line of Ouray Avenue to the Northeast point of Lot 11, Block 73, which borders the alley parallel to said Lot 11, Block 73; thence South along the West right-of-way of said alley bordering Lot 11, Block 73, to the South right-of-way line of the vacated East-West alley in Block 73; thence to the Northeast corner of Lot 21, 3lock 73, City of Grand Junction; thence along the East line of Lot 21, Block 73, to the North right-of-way line of Grand Avenue; thence along the North right-of-way line of Grand Avenue to the Southwest corner of Lot 28, Block 73, City of Grand Junction; thence North along the West line of Lot 28, Block 73, to the North right-of-way line of the vacated East-West alley in Block 73; thence West to the West right-of-way line of 5th Street; thence South along the West right-of-way line

of 5th Street to the North right-of-way line of the East-West allev in Block 81, City of Grand Junction, thence East along the North right-of-way line of the East-West alley in Blocks 81 and 82 to the Southwest corner of Lot 9, Block 82, City of Grand Junction; thence North along the West line of Lot 9, Block 82, City of Grand Junction, to the South right-of-way line of Grand Avenue, thence East along said South rightof-way line to the East line of Lot 10, Block 82, City of Grand Junction; thence South along the East line of Lot 10, to the North right-of-way line of the East-West alley in Block 82, City of Grand Junction; thence East to the Southwest corner of Lot 13 Block 82, City of Grand Junction, thence North along the West line of Lot 13, Block 82, City of Grand Junction to the South right-of-way line of Grand Avenue; thence East along the South right-of-way of Grand Avenue to the East line of Lot 16, Block 82, City of Grand Junction, thence South along the East line of said Lot 16 to the North right-of-way line of the East-West alley in Block 82; thence East along the North right-of-way line of the East-West alley in Block 83 to the West line of Lot 9, Block 83, City of Grand Junction; thence North along the West line of said Lot 9 to the South right-of-way line of Grand Avenue; thence East along the South right-of-way line of Grand Avenue to the West right-of-way line of 8th Street; thence South along the West right-of-way line of 8th Street to the South right-of-way line of White Avenue; thence West along the South rightof-way line of White Avenue to the West right-of-way line of the North-South alley in Block 93, City of Grand Junction; thence South along the West right-of-way line of the North-South alley in Block 93 to the South right-of-way line of the East-West alley in Block 93, City of Grand Junction; thence East to the North point common to Lots 23 and 24, Block 93,

City of Grand Junction; thence South along the common line of Lots 23 and 24 to the South right-of-way line of Rood Avenue; thence West to the North point common to Lots 14 and 15 in Block 106, City of Grand Junction; thence South along the common line of Lots 14 and 15 to the North boundary of the East-West alley in Block 106, City of Grand Junction; thence West to the South point common to Lots 12 and 13, Block 196, City of Grand Junction; thence North to the South right-ofwav line of Rood Avenue; thence West to the West right-of-way line of the North-South alley in Block 106, City of Grand Junction; thence South along the West right-of-way line of the North-South alleys in Block 106, 115 and 128, City of Grand Junction, to the North right-of-way line of Ute Avenue; thence East along the North right-of-way line of Ute Avenue to the South point common to Lots 25 and 26, Block 128, City of Grand Junction; thence South on the common line between Lots 13 and 14, Block 137, City of Grand Junction, to the North right-of-way line of the East-West alley in Block 137, City of Grand Junction; thence West to the West right-of-way line of the North-South alley in Block 137, City of Grand Junction; thence North along the West right-of-way line of the North-South alley in Block 137, City of Grand Junction, to the South right-of-way line of Ute Avenue; thence West to the West right-of-way line of 7th Street; thence South to the North right-of-way line of Pitkin Avenue; thence West to the West right of-way line of 6th Street; thence North to the South right-of-way line of Ute Avenue; thence West to the North point common to Lots 12 and 13, Block 139, City of Grand Junction; thence South to the North right-of-way line of the East-West alley in Block 139, City of Grand Junction; thence West to the South point common to Lots 8 and 9, Block 139, City of Grand Junction; thence North along the West line

of Lot 9, Block 139, City of Grand Junction, to the South right-of-way line of Ute Avenue; thence West to the West right-of-wav line of 5th Street; thence South to the North right-of-way line of Pitkin Avenue; thence West to the East right-of-way line of 4th Street; thence North to the South right-of-way line of Ute Avenue; thence West along the South right-of-way line of Ute Avenue to the North point separating the East one-half of Lot 9 from the West one-half of Lot 9, Block 141, City of Grand Junction; thence South to a point on the North right-of-way line of the East-West alley in Block 141; thence West along the North right-of-way line of the East-West alleys in Blocks 141 and 142 to the East rightof-way line of 2nd Street; thence North to the North rightof-way line of Ute Avenue; thence West along the North rightof-way line of Ute Avenue to the Southwest Corner Block 10 Mobley Subdivision; thence Northwest along the Southwest line of Block 10 Mobley Subdivision to the intersection with the Southerly projection of the East right-of-way line of Spruce Street; thence North along said East line to the Northwest corner Block 10, Mobley Subdivision, thence Northwesterly to a point which lies 415.8 feet West and South 41°03' East 68.97 feet from the Northeast Corner of the Southeast 1/4 Southeast 1/4 of Section 15, Township 1 South, Range 1 West of the Ute Meridian; thence North 89°57' West for 271.8 feet along a line parallel to the North line of the Southeast 1/4 of the Southeast 1/4 of Section 15, Township 1 South, Range 1 West of the Ute Meridian; thence North 53°03' West 16.66 feet; thence North 53°03' West 70 feet to the East rightof-way line of the County Road to the East of the rightof-way of the Denver and Rio Grande Western right-of-way; thence Northwesterly along the East right-of-way of said County Road to the South right-of-way of State Highway 340;

thence Northeasterly along the South right-of-way of State Highway 340 to the Northwest Corner of Lot 9, Block 1, Richard D. Mobley's First Subdivision; thence South along the West line of said Lot 9 to the Southwest corner; thence South to the center line of vacated alley; thence 25 feet East; thence North to a point 78 feet South of the North line of said Block 1, thence East to a point 7½ feet West of the East line of Lot 11, Block 1, Richard D. Mobley's First Subdivision, thence North to the South right-of-way line of State Highway 340; thence along the South right-of-way line of State Highway 340 and Grand Avenue to the Point of Beginning.

However, excluding from the Grand Junction, Colorado, Downtown Development Authority all of Block 5 of Richard D. Mobley's First Subdivision, and Lots 1 to 5, inclusive, of Block 4, Richard D. Mobley's First Subdivision, and Lots 12 to 16, inclusive, of Block 4, Richard D. Mobley's First Subdivision except the North 50 feet of Lots 12 to 16.

And also excluding from the boundaries of the Grand Junction, Colorado, Downtown Development Authority, that part of Tract 3 and Tract 9 of the AMENDED SURVEY OF THE LITTLE BOOKCLIFF RAILROAD YARDS described as beginning at a point which is South 44°11' West 901.66 feet and South 0°01' East 197.50 feet from East 1/4 corner of Section 15, Township 1 South, Range 1 West of the Ute Meridian; thence North 89°58' West 126.00 feet; thence South 0°01' East 150.00 feet; thence South 89°58' East 126.00 feet; thence North 0°01' West 150.00 feet to the point of beginning. AND ALSO excluding 14 feet adjoining said tract 9 on the East thereof.

EXHIBIT "B"

DESCRIPTION OF THE PLAN OF DEVELOPMENT AREA WITHIN WHICH TAX INCREMENT FINANCING WILL BE USED

Beginning at the Northwest Corner of Wilson's Subdivision of Block 2 of Mobley's Subdivision; thence East along the South right-of-way line of Grand Avenue to the North corner point common to Lots 4 and 5 of Block 78, City of Grand Junction; thence North to a point on the North right-of-way line of Grand Avenue; which point is 15.835 feet West of the East boundary line of Lot 20, Block 77, City of Grand Junction; thence North to the North right-of-way line of the East-West alley in said Block 77; thence East to the Southernly point common to Lots 10 and 11, Block 77, City of Grand Junction; thence North along the Western boundary of said Lot 11 to the Southern right-of-way line of Ouray Avenue; thence East along the South right-of-way line of Ouray Avenue to the West rightof-way line of 3rd Street; thence South along the West rightof-way line of 3rd Street to the North right-of-way line of Grand Avenue; thence West along the North right-ofway line of Grand Avenue to the Southern point common to Lots 20 and 21, Block 76, City of Grand Junction; thence Southerly to the Northerly-common corner of Lots 12 and 13 in Block 79, City of Grand Junction, thence South along the common lot line to a point on the South right-of-way line of the EastWest alley in Block 79, City of Grand Junction; thence West along such South right-of-way line to a point 12 feet West of the Eastern line of Lot 7, Block 79, City of Grand Junction; thence North to the South right-of-way line of Grand Avenue; thence West to the Morth corner point common to Lots 9 and 10 of Block 78, City of Grand Junction; thence South along the common line of Lots 9 and 10 and the common line of Lots 15 and 16, all in Block 78, to the South right-of-way line of White Avenue; thence East to the West right-of-way line of 2nd Street;

_ _ _

thence South to the North right-of-way line of the East-West allev in Block 99, City of Grand Junction; thence East along the North line of the East-West alley Block 98, City of Grand Junction, to the West right-of-way line of 3rd Street; thence North along the West right-of-way line of 3rd Street to the South right-of-way line of Grand Avenue; thence East along the South right-of-way line of Grand Avenue to the Northwest corner of Lot 12, Block 80, City of Grand Junction; thence in a Northerly direction to the Southwest corner of Lot 21, Block 75, City of Grand Junction; thence North along the West line of Lot 21, Block 75, to the North right-of-way of the East-West alley in Block 75; thence West along the North rightof-way of the East-West alley in Block 75 to the Southwest corner of Lot 9, Block 75, City of Grand Junction; thence North along the West line of Lot 9, Block 75, to the South right-of-way line of Ouray Avenue; thence East along the South right-of-way line of Ouray Avenue to the Northeast point of Lot 11, Block 73, which borders the alley parallel to said Lot 11, Block 73; thence South along the West right-of-way of said alley bordering Lot 11, Block 73, to the South right-of-way line of the vacated East-West allev in Block 73; thence to the Northeast corner of Lot 21, Block 73, City of Grand Junction; thence along the East line of Lot 21, Block 73, to the North right-of-way line of Grand Avenue; thence along the North right-of-way line of Grand Avenue to the Southwest corner of Lot 28, Block 73, City of Grand Junction; thence North along the West line of Lot 28, Block 73, to the North right-of-way line of the vacated East-West alley in Block 73; thence West to the West right-of-way line of 5th Street; thence South along the West right-of-way line of 5th Street to the North right-of-way line of the East-West alley in Block 81, City of Grand Junction, thence East along the North right-of-way line of the East-West alley in Blocks 81 and 82 to the Southwest corner of Lot 9, Block 82, City of Grand Junction; thence

North along the West line of Lot 9, Block 82, City of Grand Junction, to the South right-of-way line of Grand Avenue, thence East along said South right-of-way line to the East line of Lot 10, Block 82, City of Grand Junction; thence South along the East line of Lot 10, to the North right-of-way line of the East-West alley in Block 82, City of Grand Junction; thence East to the Southwest corner of Lot 13 Block 82, City of Grand Junction, thence North along the West line of Lot 13, Block 82, City of Grand Junction to the South right-of-way line of Grand Avenue; thence East along the South right-of-way of Grand Avenue to the East line of Lot 16, Block 82, City of Grand Junction, thence South along the East line of said Lot 16 to the North right-of-way line of the East-West alley in Block 82; thence East along the North right-of-way line of the East-West alley in Block 83 to the West line of Lot 9, Block 83, City of Grand Junction; thence North along the West line of said Lot 9 to the South right-of-way line of Grand Avenue; thence East along the South right-of-way line of Grand Avenue to the West right-of-way line of 8th Street; thence South along the West right-of-way line of 8th Street to the South right-of-way line of White Avenue; thence West along the South right-of-way line of White Avenue to the West right-of-way line of the North-South alley in Block 93, City of Grand Junction; thence South along the West right-of-way line of the North-South alley in Block 93 to the South right-of-way line of the East-West alley in Block 93, City of Grand Junction; thence East to the North point common to Lots 23 and 24. Block 93, City of Grand Junction; thence South along the common line of Lots 23 and 24 to the South right-of-way line of Rood Avenue; thence West to the North point common to Lots 14 and 15 in Block 106, City of Grand Junction; thence South along the common line of Lots 14 and 15 to the North boundary of the East-West allev in Block 106, City of Grand Junction: thence West to the South point common to Lots 12 and 13, Block 106,

City of Grand Junction; thence North to the South right-of-way line of Rood Avenue; thence West to the West right-of-way line of the North-South alley in Block 105, City of Grand Junction; thence South along the West right-of-way line of the North-South allevs in Block 106, 115 and 128, City of Grand Junction, to the North right-of-way line of Ute Avenue; thence East along the North right-of-way line of Ute Avenue to the South point common to Lots 25 and 26, Block 128, City of Grand Junction; thence South on the common line between Lots 13 and 14, Block 137, City of Grand Junction, to the North rightof-way line of the East-West alley in Block 137, City of Grand Junction; thence West to the West right-of-way line of the North-South alley in Block 137, City of Grand Junction; thence North along the West right-of-way line of the North-South alley in Block 137, City of Grand Junction, to the South right-of-way line of Ute Avenue; thence West to the West right-of-way line of 7th Street; thence South to the North right-of-way line of Pitkin Avenue; thence West to the West right-of-way line of 6th Street; thence North to the South right-of-way line of Ute Avenue; thence West to the North point common to Lots 12 and 13, Block 139, City of Grand Junction; thence South to the North right-of-way line of the East-West alley in Block 139, City of Grand Junction; thence West to the South point common to Lots 8 and 9, Block 139, City of Grand Junction; thence North along the West line of Lot 9, Block 139, City of Grand Junction, to the South rightof-way line of Ute Avenue; thence West to the West rightof-way line of 5th Street; thence South to the North rightof-way line of Pitkin Avenue; thence West to the East rightof-way line of 4th Street; thence North to the South rightof-way line of Ute Avenue; thence West along the South rightof-way line of Ute Avenue to the North point separating the East one-half of Lot 9 from the West one-half of Lot 9, Block 141, City of Grand Junction; thence South to a point on the

North right-of-way line of the East-West alley in Block 141; thence West along the North right-of-way line of the East-West alleys in Blocks 141 and 142 to the East right-of-wav line of 2nd Street; thence North to the North right-of-way line of Ute Avenue; thence West along the North right-of-way line of Ute Avenue to the Southwest Corner Block 10 Mobley Subdivision; thence Northwest along the Southwest line of Block 10 Mobley Subdivision to the intersection with the Southerly projection of the East right-of-way line of Spruce Street; thence North along said East line to the Northwest corner Block 10, Mobley Subdivision, thence Northwesterly to a point which lies 415.8 feet West and South 41°03' East 68.97 feet from the Northeast Corner of the Southeast 1/4 Southeast 1/4 of Section 15, Township I South, Range I West of the Ute Meridian; thence North 89°57' West for 271.8 feet along a line parallel to the North line of the Southeast 1/4 of the Southeast 1/4 of Section 15, Township I South, Range 1 West of the Ute Meridian; thence North 53°03' West 16.66 feet; thence North 53°03' West 70 feet to the East right-of-way line of the County Road to the East of the right-of-way of the Denver and Rio Grande Western right-of-way; thence Northwesterly along the East right-of-way of said County Road to the South right-of-way of State Highway 340; thence Northeasterly along the South right-of-way of State Highway 340 to the Northwest Corner of Lot 9, Block 1, Richard D. Mobley's First Subdivision; thence South along the West line of said Lot 9 to the Southwest corner; thence South to the center line of vacated alley; thence 25 feet East; thence North to a point 78 feet South of the North line of said Block 1, thence East to a point $7\frac{1}{2}$ feet West of the East line of Lot 11, Block 1, Richard D. Mobley's First Subdivision, thence North to the South right-of-way line of State Highway 340; thence along the South right-of-way line of State Highway 340 and Grand Avenue to the Point of Beginning.

However, excluding from the Grand Junction, Colorado, Downtown Development Authority all of Block 5 of Richard D. Mobley's First Subdivision, and Lots 1 to 5, inclusive, of Block 4, Richard D. Mobley's First Subdivision, and Lots 12 to 16, inclusive, of Block 4, Richard D. Mobley's First Subdivision except the North 50 feet of Lots 12 to 16.

And also excluding from the boundaries of the Grand Junction, Colorado, Downtown Development Authority, that part of Tract 8 and Tract 9 of the AMENDED SURVEY OF THE LITTLE BOOKCLIFF RAILROAD YARDS described as beginning at a point which is South 44°11' West 901.66 feet and South 0°01' East 197.50 feet from East 1/4 corner of Section 15, Township 1 South, Range 1 West of the Ute Meridian; thence North 89°58' West 126.00 feet; thence South 0°01' East 150.00 feet; thence South 89°58' East 126.00 feet; thence North 0°01' West 150.00 feet to the point of beginning. AND ALSO excluding 14 feet adjoining said tract 9 on the East thereof.

And except the following parcels:

Lots 11 to 16, inclusive, in Block 83, City of Grand Junction, Mesa County, Colorado; and

The North 75 feet of Lots 1, 2, and 3 of Block 104, City of Grand Junction, Mesa County, Colorado; and

Lots 17 to 25, inclusive, in Block 102; Lots 17 to 32, inclusive, in Block 103, Lots 17 to 32, inclusive, in Block 104; Lots 16 to 30, inclusive, except all the East 71.95 feet of Lots 16 to 20, inclusive, except the North 30 feet of the East 71.95 feet of Lots 16 to 20 inclusive, in Block 105; Lots 1 to 15, inclusive, in Block 117; and Lots 1 to 16, inclusive, in

Block 118, and Lots 1 to 11 in Block 84, all in the City of Grand Junction, Mesa County, Colorado.

<u>EXHIBIT "C"</u> DESCRIPTION OF THE COMMERCIAL RENOVATION DISTRICTS

Lots 11 to 16, inclusive, in Block 83, City of Grand Junction, Mesa County, Colorado; and

The North 75 feet of Lots 1, 2, and 3 of Block 104, City of Grand Junction, Mesa County, Colorado; and

Lots 17 to 25, inclusive, in Block 102; Lots 17 to 32, inclusive, in Block 103, Lots 17 to 32, inclusive, in Block 104; Lots 16 to 30, inclusive, except all the East 71.95 feet of Lots 16 to 20, inclusive, except the North 30 feet of the East 71.95 feet of Lots 16 to 20 inclusive, in Block 105; Lots 1 to 15, inclusive, in Block 117; and Lots 1 to 16, inclusive, in Block 118, and Lots 1 to 11 in Block 84, all in the City of Grand Junction, Mesa County, Colorado.

EXHIBIT "E"

В.	DATE OF ACTION	C. STATUTORY REQUIREMENTS D. OPTIONAL ACTIVITIES
(Co	ntinued)	
22.	12-31-31	Frezzing of Ad Valorem tax base and sales tax base as of effective date of Plan 31-25-807(3)
23.	5-7-82	Resolution of DDA Board to amend Plan of Development to show recent approved inclusions of property and make other minor changes and referral to City Council for approval
		SCHEDULED FUTURE ACTIONS
24.	5-19-82	City Council review of Plan of Development amendments and re- ferral to Planning Commission
25.	5-25-82	Planning Commission review and comment on Plan of Development amendments
26.	5-26-82	Publish notice of public meeting before City Council on Plan of Development amendments
27.	6-2-82	City Council public hearing on Plan of Development and adoption of resolution adopting Plan of Development amendments
28.	6-4-82	Resolution of DDA Board to have election for pledging of tax increment funds 35-25-807(3)(b)
29.	6-16-82	Approval by City Council of election at least 30 days prior to election 35-25-807(3)(b)
30.	7-23-82	Publication of Public Notice of Election

31. 8-3-82

Election - qualified electors of district 35-25-807(3)(b)

32. 8-4-82

Canvass of votes

City Council adoption of ordinance authorizing the issuance of bonds

34. To be determined during and bonds

Bonds issued for project mined during 1982

EXHIBIT "F"

CITY - COUNTY PLANNING

grand junction-mesa county 559 white ave. rm. 60 grand jct.,colo. 81501 (303) 244-1628

MEMORANDUM

TO:

GRAND JUNCTION CITY COUNCIL

FROM:

GRAND JUNCTION PLANNING COMMISSION

DATE:

MAY 25 , 1982

RE:

AMENDMENTS TO THE PLAN OF DEVELOPMENT OF THE GRAND JUNCTION,

COLORADO, DOWNTOWN DEVELOPMENT AUTHORITY

On May 19, 1982, the Grand Junction City Council, pursuant to C.R.S. 1973, S31-25-807(4)(b) submitted amendments to the Plan of Development of the Grand Junction, Colorado, Downtown Development Authority to the Planning Commission for review and recommendations.

We have reviewed the proposed amendments in light of the Plan of Development as adopted by the City and the Downtown Development Authority and we have considered these amendments in light of the comments of the employees of the Planning Department, and in light of past policies for development and renovation and considered the questions and comments of the members of the Commission. After this review, we offer the following comments and recommendations:

- 1. The proposed amendments to the Plan of Development are consistent with the Downtown Development Strategy which has been adopted as an element of the Master Plan for Grand Junction, as well as consistent with other current policies.
- 2. The proposed amendments to include other areas within the boundary of the Downtown Development Authority are largely technical in nature, and the properties sought to be included are within the limits of the ultimate DDA boundary as defined in the Downtown Development Strategy and the DDA Plan of Development.

On the basis of this review, we find the proposed amendments to the Plan of Development to be consistent with existing City policies and not in conflict with development patterns on a City-wide basis.

We, therefore, endorse the proposed amendments to the Plan of Development as being consistent with existing City policies and recommend that the City Council hold a Public Hearing on these amendments to the Plan of Development.

RESPECTFULLY SUBMITTED,

Tana Out minus