

## ADDENDUM NO. 1

DATE: February 10, 2015

OWNER: City of Grand Junction

FROM:

Jerod Timothy, Project Manager

PROJECT: Las Colonias Park Phase I

This addendum shall be a part of the Contract Documents for the above project and is hereby made effective on the date shown above. All other terms and conditions of the contract documents not addressed in this addendum shall remain unchanged.

The bidder shall acknowledge receipt of this addendum in the space provided in the Bid Form. Failure to do so may subject the bidder to disqualification.

- 1. **Pre-bid Meeting Agenda and Attendance List** Add the Pre-bid meeting agenda and attendance list. See attached agenda, item 10 for Questions and Answers.
- 2. **Bid Schedule** Bid Schedule items 4, 26, 39, 41, 46 and 47 were revised. See attached revised Bid Schedule noted Addendum No. 1.
- Plan Set Revisions were made on the Plan Set in regards to the location of the water quality control pond. See attached revised Plan Set noted Addendum No. 1 February, 2015.
- 4. **Cut & Fill** Approximate Cut vs Fill (to the bottom of Class 6 Base Course) Quantities for the parking lots and driveway are as follows:
  - Cut (Cu. Yd.) 760
  - Fill (Cu. Yd.) 430
  - Net (Cu Yd.) 340 (Cut)

-- End Addendum No. 1 --



## **Pre-Bid Meeting Agenda**

Date:	February 4, 2015
Project:	Las Colonias Park Phase I
Location:	City Hall Auditorium
Conducted by	/: Jerod Timothy, Project Manager

- 1. Introduction, attendance list.
- 2. Pre-Bid Meeting Attendance at this pre-bid meeting is mandatory for contractor's submitting bids to become the general contractor.
- 3. Project description The Project generally consists of, but may not be limited to 4,015 square yards of asphalt pavement, 2,400 lineal feet of concrete curb & gutter; 2,050 square yards of concrete sidewalk, curb ramp, intersection corner, drainage pan and fillet, 400 lineal feet of 8" PVC sewer pipe, 54 lineal feet of 4" PVC sewer pipe, three sanitary sewer manholes, 65 lineal feet of 12" storm drain pipe, 260 lineal feet of 6" water pipe (C-900), 120 lineal feet of 1 1/2 " water service line; one fire hydrant and storm outlet structure.
- 4. Project documents
  - City of Grand Junction Standard Contract Documents
  - Project Bid Documents
  - Construction plans
  - CDOT Standard Specifications for Road and Bridge Construction
  - CDOT M and S Standards
  - Prequalification

Plans and Bid Documents are available for review or download on the City's Public Works Engineering web page.

- 5. Bid submittal procedures -
  - Complete Bid Form in ink, sign and attach Bid Bond
  - Deliver to City Clerk's office prior to bid time



- Attendance at bid opening is optional
- 6. Insurance and bonding requirements -
  - 5% bid bond
  - Performance and payment bonds (100%)
  - Insurance in General Conditions
- 7. Addenda Addendum No. 1 will be issued following the Prebid Meeting. It will include all notes and questions that are addressed at the Pre-Bid meeting as well as the attendance list. It will also include the following revisions to the Bid Schedule and Plan Set:
  - Delete Bid Items 26, 39 and 40. The Parks Department will be sodding the pond area following construction.
- 8. Project specific issues -
  - <u>Discrepancy between Plans Set and Bid Documents</u> The Bid Documents and the Standard Contract Documents for Capital Improvements shall take precedence.
  - <u>Hours of Operations</u> The hours of operations for this Project are as follows: Monday – Friday, 7:00 AM thru 5:00 PM
  - <u>Traffic Control</u> The Contractor shall provide and maintain traffic control in accordance with the approved Traffic Control Plan and the *Manual on Uniform Traffic Control Devices*. A Traffic Control Plan shall be prepared by the Contractor and reviewed by the City two days prior to the pre-construction meeting.

The City will supply notice/signage at the existing parking lot prior to construction to give instructions for temporary parking for the Botanical Gardens and Riverfront Trail access.

 <u>Las Colonias Park Restroom/Shelter</u> - The restroom and shelter project will be constructed simultaneously with Phase I. The City requests that a representative of each company attend both preconstruction meetings to discuss scheduling. It shall



be the responsibility of the Contractor of Phase I to make the water and sewer connection at the shelter.

- <u>Electrical Utility Installation</u>– Per the Project Specifications and Plans the Contractor shall perform the trenching and backfilling for Xcel Energy. Coordination between the Contractor, Xcel Energy and the Project Manager will be necessary and shall be discussed in detail at the preconstruction meeting.
- **<u>Construction Staging</u>** Storage of equipment and materials shall be contained within the construction site unless otherwise approved by the project manager.
- <u>Construction Surveying</u> The City will provide construction staking. The Contractor shall give the City survey crew a minimum of 48 hours notice for all requested survey.
- <u>Permits</u> The Contractor shall secure and pay for the **5-2-1** Storm Water Construction Permit. The City has applied for the Colorado Discharge Permit and will pay for associated costs.
- <u>Project Retainage</u> The amount to be retained from partial payments shall be five
   (5) percent of the total value of the work completed as determined from the cumulative requests for payment.
- **<u>Project Start Date</u>** –Construction is scheduled to begin on Monday, March 16<sup>th</sup>.
- 9. Site visit Following Pre-bid if necessary.
- 10. Questions and Answers -
  - <u>What type of material is the existing 24" water line?</u> The existing water line is 24" C-905, Class 100 PVC.
  - Where is the curb and gutter to be doweled? The curb and gutter shall be doweled where sidewalk meets back of curb. The contractor may choose to pour these sections monolithically as opposed to setting dowels.



- <u>The two shed buildings on the site. Will they be removed under this contract?</u> <u>The City Parks Department are to have the sheds removed prior to the start of the project.</u>
- <u>Will the metal sculpture on the North West corner remain in place? As of now</u> yes, the sculpture is outside of the footprint of the parking lot and shouldn't interfere with the construction. If so the City Parks department will move.
- Will all of the trees need to be removed from the site? All tree removal will be done by the City's Parks Department. All trees that were in conflict with the proposed improvements have been removed. The Contractor shall take precaution tto not damage any trees that are to remain in place.

## Bid Schedule: Las Colonias Park Phase I

Contractor:

### Addendum No. 1

ltem No.	CDOT, City Ref.	Description	Quantity	Units	Unit Price	Total Price
* *						
1	108.2	4" Sewer Service Pipe (SDR 35 PVC) Includes type A bedding, haunching, intitial backfill and trench backfill.	54.	LF	۶ ۶	
2	108.2	8" Sewer Service Pipe (SDR 35 PVC) Includes type A bedding, haunching,	400.	LF	ββ	
3	108.2	intitial backfill and trench backfill. 6" Water Pipe (C-900 PVC) Includes	260.	LF	۶۶_	
		type A bedding, haunching, intitial backfill and trench backfill.				
4	108.2	12" Storm Drain Pipe (SDR 35 PVC)	30.	LF	δδ	
5	108.2	12" Culvert End Section (Flared)(Concrete)	1.	EA		1
6	108.2	Import Trench Backfill	414.	TON	۶ ۶	
7	108.3	8" X 4" Sewer Service Tap ( Full Body Wye)	1.	EA	۶ ۶	
8	108.3	6" Gate Valve	1.	EA	ββ	
9	108.3	6", 90-Degree Elbow	2.	EA	ßß	
10	108.3	24" x 6" Tapping Sleeve and Valve	1.	EA	۶۶	
11	108.3	Fire Hydrant	1.	EA	ββ	
12	108.3	6" x 6" Tee	1.	EA	۶۶_	
13	108.3	6" x 2" Tapped Plug	1.	EA	۶ <u> </u> ۶            ۶	7
14	108.3	2" x 1 1/2" (Bushing) Tapped Plug to Corporation Stop	1.	EA	۶۶_	
15	108.3	1 1/2" x 1 1/2" Tee	1.	EA	۶ <u></u> ۶	
16	108.3	1 1/2" x 12" Brass Nipple	2.	EA	۶ <u> </u> ۶	W
17	108.3	Compression Fitting (1 1/2" Brass to 1 1/2" Pure Core)	1.	EA	₿₿	
18	108.4	1 1/2" Corporation Stop	1.	EA	۶ <u> </u> ۶	
19	108.4	1 1/2" Curb Stop	1.	EA	§§	
20	108.4	Meter Pit (Install Only)	1.	EA		<u>_</u> _
21	108.4	1.5" Natural Virgin Core with Blue Virgin Exterior	120.	LF	₿ ₿	
22	108.5	Sanitary Sewer Basic Manhole (48" I.D.)	2.	EA	ββ	· · · · · ·
23	108.5	I.D.)		VLF	₿₿	
24	108.5	Sanitary Sewer Basic Manhole (60" I.D.) (Cast In Place Base) See Standard Contract Documents SS- 02.	1.	EA	Б Б	ï
25	108.5	Manhole Barrel Section (D>5') (60" I.D.)	5.2	VLF	ββ	
26		DELETE				
27	108.6	Water Quality Outfall Structure - Refer to Plan Sheet 6 for Detail.	1.	EA	۶ ۶	<u></u>
28	108.7	Granular Stabilization Material (Type B)(Crushed Rock) (Includes Haul and Disposal of Unsuitable Excavated Material)	110.	TON	۶ ۶	
29	202	Removal of Structures and Obstructions - Abandon Water	2.	EA	ββ	<u></u>
			F-2 (1 of	3)		

## Bid Schedule: Las Colonias Park Phase I

Contractor:

### Addendum No. 1

ltem No.	CDOT, City Ref.	Description	Quantity	Units	Unit Price	Total Price
30	203	Excavation and Embankment-	200.	CY	5 5	
		Disposal of Radioactive Materials			ββ	
31	203	Excavation and Embankment- Earthwork for Water Quality Conrol	1.	LUMP	۶ <u> </u> ۶ <u> </u>	
		Pond - Refer to Plan Sheet 6 for Detail. (See SP - 3)				
32	304	Aggregate Base Course (Class 3)	3,800.	TON	۶۶_	
33	207	Topsoil (Clean Fill) (Thickness	740.	TON	۶۶	
34	207	Varies) (See SP-4) Topsoil (6" Thick) - Native Material Generated Onsite. Refer to Plan	600.	SY	۶ ۶	2
35	208	Sheet 11 for Detail (See Sp - 4). Erosion Control (Complete in Place)	1.	LUMP	δδ	
36	210	(See SP -5). Reset Structures - Adjust Sanitary Manhole to Finish Grade	1.	EA	۶ ۶	·
37	210	Remove/Reset 6' Chain Link Fence	20.	LF	ββ	
38	304/401		4,015.	SY	ββ	
39		SX, Binder Grade PG 64-22) to Include Class 6 Aggregate Base Course (6" Thick) DELETE				
40	306	Reconditioning -Scarify and	5,828.	SY	δδ	
41	000	Recompact 12" of Material DELETE			_ 2	h.
42	608	Concrete Intersection Corner (8" Thick) to Include Class 6 Aggregate Base Course (6" Thick)	106.	SY	ββ	
43	608	Concrete Curb and Gutter (1.5' Wide) to Include Class 6 Aggregate Base	478.	LF	ßß	
44	608	Course (6" Thick) Concrete Curb and Gutter (2' Wide) with Dowels to Include Class 6	593.	LF	\$\$	
45	608	Aggregate Base Course (6" Thick) Concrete Curb and Gutter (2' Wide) to Include Class 6 Aggregate Base	1,362.	LF	ββ	
46	608	Course (6" Thick) Concrete Drainage Pan (6' Wide) to	50.	SY	۶۶	
		Include Class 6 Aggregate Base Course (6" Thick)				
47	608	Concrete Sidewalk (4" Thick) to Include Class 6 Aggregate Base	1,792.	SY	ßß	
48	608	Course (6" Thick) Concrete Coner Fillet to Include Class 6 Aggregate Base Course (6" Thick)	52.	SY	۶ ۶	
49	608	Concrete Curb Ramp to Include Class 6 Aggregate Base Course (6" Thick)	91.	SY	ßß	······································
50	608	Detectable Warning (Wet Set)(City Supplied)	10.	EA	۶ ۶	
51	620	Portable Sanitary Facility	1. BF-2 (2 of	LUMP	۶ ۶	
			51-2 (2 01	5)		

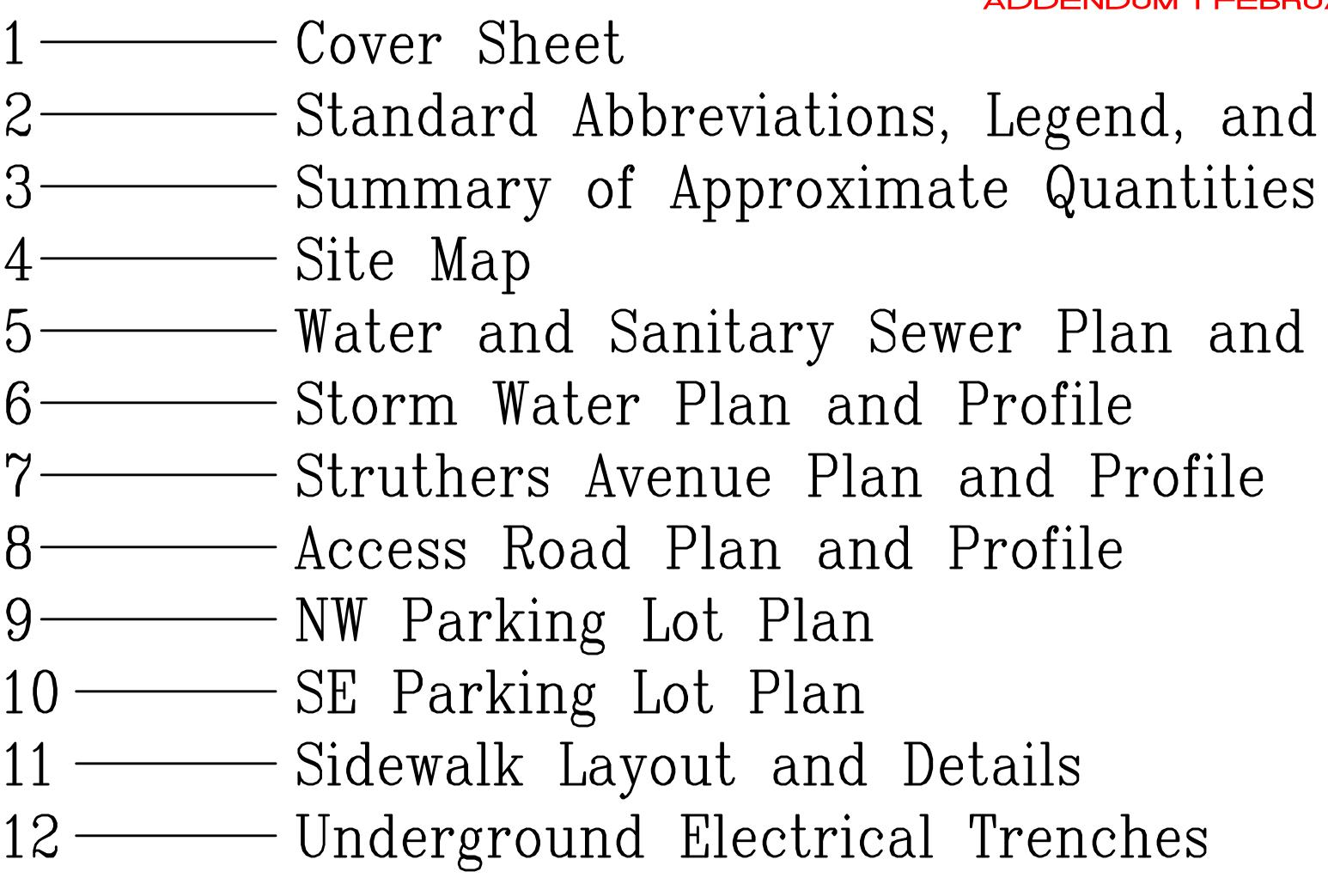
## Bid Schedule: Las Colonias Park Phase I

Contractor:

### Addendum No. 1

Item	CDOT,						
No.	City Ref.	Description	Quantity	Units	Unit	Price	Total Price
		<u>у</u> я					
52	626	Mobilization	1.	LUMP	۶	\$	
53	630	Construction Zone Traffic Control	1.	LUMP	۶	\$	
54	630	Traffic Control Plan	1.	LUMP	β	۶	
55	SP-1	Quality Control Testing (Geotechnical Testing)(SP-8). Part Time Inspection Frequencies Shall Apply. See City of Grand Junction Standard Contract Documents R&B 3 for Frequencies.	1.	LUMP	\$	ß	n. V
56	SP-2	4" Conduit (PVC) Per Plan for Future Irrigation	100.	LF	\$	\$	
57	SP-3	Bollard (City Supplied)	1.	EA	5	§	
58	SP-4	Trenching and Backfill for Electrical Utilities Per Plan (18"w x 36"d)	304.	LF	\$	§	
59	SP-5	Trenching and Backfill for Electrical Utilities Per Plan (18"w x 48"d)	418.	LF	ß	§	
MCR		Minor Contract Revisions				\$	30,000.00
		<b>4</b> -	Bio	d Amou	nt:	\$	
	Bid Am	ount:		*		do	llars

## LAS COLONIAS PARK PHASE I **JANUARY**, 2015 ADDENDUM 1 FEBRUARY, 2015



UTILITIES AND AGENCIES									
AGENCY	NAME	POSITION	ROLE	MAILING ADDRESS	STREET ADDRESS	CITY, STATE	VOICE-WK	FAX	
GRAND JUNCTION, CITY OF	JEROD TIMOTHY	PROJECT ENGINEER	PROJECT ENGINEER	250 N. 5th STREET	250 N. 5th STREET	GRAND JCT., CO 81501	(970) 244-1565 (9	70) 256-4022	
GRAND JUNCTION, CITY OF	BRET GUILLORY	UTILITY ENGINEER	SANITARY SEWER	250 N. 5th STREET	250 N. 5th STREET	GRAND JCT., CO 81501	(970) 244-1590 (9	70) 256-4022	
CHARTER	CHUCK WEIDMAN	MANAGER	CABLE TV	2502 FORESIGHT CIRCLE	2502 FORESIGHT CIRCLE	GRAND JCT., CO 81504	(970) 245-8750 (9	70) 245-6803	
CENTURY LINK	CHRIS JOHNSON	ENGINEER	TELEPHONE	2524 BLICHMANN AVE	2524 BLICHMANN AVE	GRAND JCT., CO 81504	(970) 244-4311 (9	70) 240-4349	
XCEL	JON PRICE	ENGINEER	ELECTRICAL	2538 BLICHMANN AVE	2538 BLICHMANN AVE	GRAND JCT., CO 81506	(970) 244-2693 (9	70) 244–2661	

NOTE: NOTIFY AFFECTED UTILITY VENDOR 48 HOURS PRIOR TO EXCAVATIONS THAT WILL EXPOSE UTILITY LINES. THE COVER SHEET WILL HAVE A LISTING OF UTILITY VENDORS AND TELEPHONE NUMBERS.

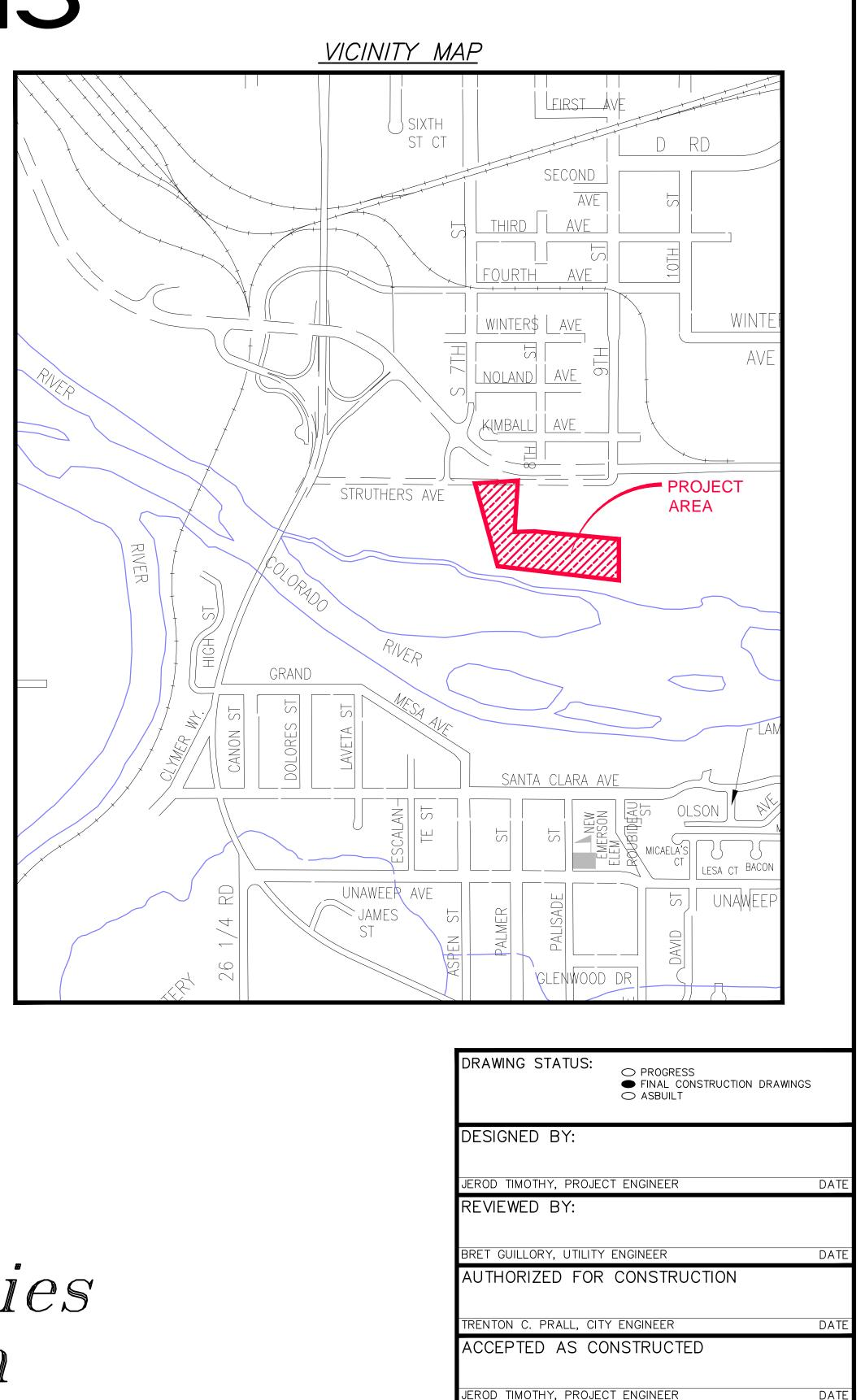
DESCRIPTION		DATE
REVISION A STORM POND REVISION	_	02-2015
REVISION $\triangle$	— .	
	—	

Standard Abbreviations, Legend, and Symbols

Water and Sanitary Sewer Plan and Profile

N.T.S

## Public Works & Utilities Engineering Division





AASHTO	VIATIONS AMERICAN ASSOCIATION OF STATE HIGHWAY & TRANSPORTATION OFFICIALS	BSWMP DRAINAGE BASIN BOUNDARY
ABC AC AP	AGGREGATE BASE COURSE ASBESTOS CEMENT ANGLE POINT	BSWMP ANCHORED STRAW BALES · asb asb asb asb asb a
ASB ASP	ANGLE FOINT ANCHORED STRAW BALES ALUMINIZED STEEL PIPE	BSWMP
ASTM AWWA	AMERICAN SOCIETY FOR TESTING MATERIALS AMERICAN WATER WORKS ASSOCIATION	SILT FENCE · sf sf sf sf sf
BC BF BOW	BACK OF CURB BUTTERFLY VALVE BACK OF WALK	BUILDING
BCR BOT	BEGIN CURB RETURN BOTTOM	2' CURB AND GUTTER
BSWMP CH CAP	BETTER STORM WATER MANAGEMENT PRACTICES CHORD CORRUGATED ALUMINUM PIPE	CONCRETE CURB AND GUTTER
CDOT CI	COLORADO DEPARTMENT OF TRANSPORTATION CAST IRON	CONCRETE CURB,GUTTER, & SIDEWALK
C,G,& SW Q CL	CURB, GUTTER & SIDEWALK CENTER LINE CLEAR	CONCRETE DITCH
CMP CO	CORRUGATED METAL PIPE CLEAN OUT	
COMB CONC	COMBINATION (AS IN STORM SEWER AND SANITARY SEWER) CONCRETE	CONCRETE SIDEWALK 4' SW
CSM CSP CU	CITY SURVEY MONUMENT CORRUGATED STEEL PIPE COPPER	CULVERT
DI DWY	DUCTILE IRON DRIVEWAY	EADTH DITCH EARTH EARTH EARTH
E ECR	ELECTRIC END CURB RETURN	EARTH DITCH
EG EL EP	EDGE OF GUTTER ELEVATION EDGE OF PAVEMENT	EDGE OF GRAVEL
EX B	EXISTING FULL BODY	EDGE OF PAVEMENT
FC FG	FACE OF CURB FINISHED GRADE	
L -L -M	FLOW LINE FLANGE FORCE MAIN	FENCE (BARBED WIRE)
-0 -S	FIBER OPTICS FAR SIDE	FENCE (CHAIN LINK)
FTG G GB	FOOTING GAS GRADE BREAK	FENCE (IRON)
GM GV	GADE BREAK GAS METER GATE VALVE	
HBP HDPE	HOT BITUMINOUS PAVEMENT HIGH DENSITY POLYETHYLENE	FENCE (PLASTIC)
NV RR	INVERT IRRIGATION LENGTH OF ARC	
C F	LONG CHORD LINEAR FEET	(TEMPORARY CONSTRUCTION)
_L _S LT	LONG ARC SHORT ARC LEFT	FENCE (WOOD)
_⊤ MB MCSM	MAILBOX MESA COUNTY SURVEY MONUMENT	FENCE (WOVEN WIRE)
ИН ИЈ	MANHOLE MECHANICAL JOINT	
MW N/A NIC	MILL WRAP NOT APPLICABLE NOT IN CONTRACT	GUARD RAIL
NOP NRCP	NOT IN CONTRACT NO ONE PERSON NON-REINFORCED CONCRETE PIPE	
NS NTS	NEAR SIDE NOT TO SCALE	HATCHING: INDICATES ASPHALT REMOVAL
OHP OHT PC	OVERHEAD POWER OVERHEAD TELEPHONE POINT OF CURVATURE	
PCC PE	POINT OF COMPOUND CURVATURE POLYETHYLENE	HATCHING:
PERF PI	PERFORATED POINT OF INTERSECTION	INDICATES CONCRETE REMOVAL
PIP POC POT	PLASTIC IRRIGATION PIPE POINT ON CURVE POINT ON TANGENT	
PR PRC	PROPOSED POINT OF REVERSE CURVATURE	HATCHING: INDICATES STAGING AREA HATCHING:
PT PVC	POINT OF TANGENCY POLYVINYL CHLORIDE	
R RCP REQ'D	RADIUS REINFORCED CONCRETE PIPE REQUIRED	LINE (CENTER OF
RG RL	RESTRAINED GLANDS LONG RADIUS	IMPROVEMENTS
ROW RP RR	RIGHT OF WAY RADIUS POINT RAIL ROAD	LINE (CITY LIMITS)
RS RT	SHORT RADIUS RIGHT	LINE (CONTROL)
S SAN	SLOPE SANITARY	LINE (EASEMENT)
SC SCD SCH	SHORT CHORD STANDARD CONTRACT DOCUMENTS SCHEDULE	
SF SL	SILT FENCE SECTION LINE	LINE
SSRB SSUU	STANDARD SPECIFICATIONS FOR ROAD & BRIDGE CONSTRUCTION STANDARD SPECIFICATIONS FOR CONSTRUCTION OF UNDERGROUND UTILITIES	LINE (PROPERTY)
STA STL STM	STATION STEEL STORM	
- TAN	TELEPHONE LENGTH OF TANGENT	LINE (RIGHT OF WAY)
ГС ГН	TOP OF CURB TEST HOLE	MATCH LINE MATCH LINE SEE SHEET NO
IV (TYP) JU	TELEVISION TYPICAL UNDERGROUND UTILITIES	PIPE (IRRIGATION)
VC VCP	VERTICAL CURVE VITRIFIED CLAY PIPE	
VPC VPCC	VERTICAL POINT OF CURVATURE VERTICAL POINT OF COMPOUND CURVATURE	PIPE (SIPHON)
VPRC VPI VPT	VERTICAL POINT OF REVERSE CURVATURE VERTICAL POINT OF INTERSECTION VERTICAL POINT OF TANGENCY	
vрт W Д	VERTICAL POINT OF TANGENCY WATER DELTA ANGLE	

APPROVED BY \_\_\_\_\_ DATE \_\_\_\_

PROPOSED CONCRETE CURB AND GUTTER	
PROPOSED CONCRETE CURB,GUTTER,& SIDEWALK	
PROPOSED CONCRETE SIDEWALK	
PROPOSED "WET" UTILITIES (CONSTRUCTION NOTE WILL INDICATE TYPE, SIZE, AND MATERIAL OF NEW MAIN)	-0 8" PVC SANITARY SEWER
	IOT SHOWN IN LEGEND WILL BE EXISTING COUNTERPART, BUT TYPE
RAIL ROAD	
RETAINING WALL	1' RETAINING WALL
STRIPING (CONTINUOUS WHITE)	WHITE
STRIPING (DASHED WHITE)	WHITE
STRIPING (CONTINUOUS YELLOW	)YELLOW
STRIPING (DASHED YELLOW)	YELLOW
TOP OF SLOPE	4580
CONTOUR LINES (SHOWN BETWEEN TOP & TOE)	
TOE OF SLOPE	4570
TRAFFIC DETECTOR LOOP	
UTILITY LINE (ABANDON) (THIS CASE A WATER LINE)	
UTILITY LINE (CABLE TV)	TV TV
UTILITY LINE (ELECTRIC)	Е Е
UTILITY LINE (FIBER OPTIC)	FOFOFO
UTILITY LINE (GAS)	G 1 1/4" MW_ G
UTILITY LINE (HIGH VOLTAGE OVERHEAD POWER)	HVOHP
UTILITY LINE (OVERHEAD POWER)	OHP
UTILITY LINE (OVERHEAD TELEPHONE)	OHT
UTILITY LINE (SANITARY SEWER)	8" SAN
UTILITY LINE (SANITARY SEWER FORCE MAIN)	8" FM
UTILITY LINE	SS
UTILITY LINE (STORM SEWER)	8" STM
UTILITY LINE (STORM SEWER, PERFORATED)	6" PERF
	<u>18" COMB</u>
	T T
UTILITY LINE (WATER)	w w

PUBLIC WORKS

AND PLANNING

ENGINEERING DIVISION

Grand Junction

\_\_\_ VERT. \_\_

## CITY OF GRAND JUNCTION STANDARD ABBREVIATIONS, LEGEND, AND SYMBOLS SHEET

( IN FEET ) 1 inch = 20 ft.

BAR SCALE:

GRAPHIC SCALE

NORTH ARROW:

SYMBOLS PROJECT N	0
BENCH MARK	Â
CATCH BASIN	
CLEAN OUT	ssco o
CURB STOP	4
FIRE HYDRANT	ф
GUY WIRE ANCHOR	)
HEADGATE	
IRRIGATION PUMP	q
MAILBOX	MB
MANHOLE (ELECTRIC)	E
MANHOLE (GAS)	6
MANHOLE (SANITARY/STORM)	0
MANHOLE (TELEPHONE)	$\overline{\mathbb{T}}$
MANHOLE (TV)	(tv)
MANHOLE (WATER)	W
METER (GAS)	GM
METER (WATER)	0
PEDESTAL (TELEPHONE)	$\bigtriangleup$
PEDESTAL (TV)	$\triangle^{TV}$
PROPERTY PIN	•
PULL BOX	
REDUCER FITTING	•
SIGN OR POST (SIGN TYPE NOTED)	+ STOP
SPRINKLER HEAD	$\otimes$
STREET LIGHT	00
SURVEY MONUMENT (CITY)	€ <sub>CSM</sub>
SURVEY MONUMENT (TYPE NOTED)	• MCSM
TEST HOLE	TH #1
TRAFFIC PAINT MARKING	
TRAFFIC SIGNAL POLE AND MAST ARM	0
UTILITY POLE	-0-
VALVE (GAS)	GV M
VALVE (IRRIGATION)	
VALVE (WATER)	$\bowtie$
VEGETATION (HEDGE OR BUSH)	
VEGETATION (TREE STUMP)	<b>八</b>
VEGETATION (TREE) (CALIPER SIZE NOTED)	6" 6
WATER HYDRANT	WH-
WEIR	$\bowtie$
YARD LIGHT	ф

		Bid Schedule: Las	Colonia	as Parl	k Phas	e I		32 33	304 207	Aggregate Base Course (Class 3) Topsoil (Clean Fill) (Thickness Varies)	3,800. 740.	TON TON	Ψ \$	\$
		Contractor:	dum No.	1				34	207	(See SP-4)	600.	SY	¢	•
		Adden	uum No.	·				34	207	Topsoil (6" Thick) - Native Material Generated Onsite. Refer to Plan Sheet	600.	51	Φ	Φ
tem No.	CDOT, City Ref.	Description	Quantity	Units		Unit Price	Total Price	35	208	11 for Detail (See Sp - 4). Erosion Control (Complete in Place)	1.	LUMP	\$	\$
1	108.2	4" Sewer Service Pipe (SDR 35 PVC)	54.	LF	\$	\$		36	210	(See SP -5). Reset Structures - Adjust Sanitary Manhole to Finish Grade	1.	EA	\$	\$
		Includes type A bedding, haunching, intitial backfill and trench backfill.						37	210	Remove/Reset 6' Chain Link Fence	20.	LF	\$	\$
2	108.2	8" Sewer Service Pipe (SDR 35 PVC) Includes type A bedding, haunching, intitial backfill and trench backfill.	400.	LF	\$	\$		38	304/401	SX, Binder Grade PG 64-22) to Include Class 6 Aggregate Base Course (6"	4,015.	SY	\$	\$
3	108.2	6" Water Pipe (C-900 PVC) Includes type A bedding, haunching, intitial	260.	LF	\$	\$		39		Thick) DELETE				
4	108.2	backfill and trench backfill. 12" Storm Drain Pipe (SDR 35 PVC)	30.	LF	\$	\$		40	306	Reconditioning -Scarify and Recompact 12" of Material	5,828.	SY	\$	\$
5	108.2	12" Culvert End Section	1.	EA	\$	\$		41		DELETE				
6	108.2	(Flared)(Concrete) Import Trench Backfill	414.	TON	\$	\$		42	608	Concrete Intersection Corner (8" Thick) to Include Class 6 Aggregate Base	106.	SY	\$	\$
7	108.3	8" X 4" Sewer Service Tap ( Full Body	1.	EA	\$	\$		40	000	Course (6" Thick)	170		<b>^</b>	•
8	108.3	Wye) 6" Gate Valve	1.	EA	\$	\$		43	608	Concrete Curb and Gutter (1.5' Wide) to Include Class 6 Aggregate Base	478.	LF	\$	\$
9	108.3	6", 90-Degree Elbow	2.	EA	\$	\$		44	608	Course (6" Thick) Concrete Curb and Gutter (2' Wide)	593.	LF	¢	2
10	108.3	24" x 6" Tapping Sleeve and Valve	1.	EA	\$	\$		44	000	with Dowels to Include Class 6 Aggregate Base Course (6" Thick)	595.	LF	Φ	\$
11		Fire Hydrant	1.	EA	\$	۶		45	608	Concrete Curb and Gutter (2' Wide) to	1,362.	LF	\$	\$
12 13		6" x 6" Tee 6" x 2" Tapped Plug	1. 1.	EA EA	\$ \$	\$ \$		-0	000	Include Class 6 Aggregate Base Course (6" Thick)	1,002.		Ψ	Ψ
14	108.3	2" x 1 1/2" (Bushing) Tapped Plug to Corporation Stop	1.	EA	\$	\$		46	608	Concrete Drainage Pan (6' Wide) to Include Class 6 Aggregate Base	50.	SY	\$	\$
15	108.3	1 1/2" x 1 1/2" Tee	1.	EA	\$	\$		47	608	Course (6" Thick)	1 700	<u>CV</u>	¢	¢
16 17	108.3 108.3	1 1/2" x 12" Brass Nipple Compression Fitting (1 1/2" Brass to 1	2. 1.	EA EA	\$ \$	\$ \$		47	608	Concrete Sidewalk (4" Thick) to Include Class 6 Aggregate Base Course (6" Thick)	1,792.	SY	۵	
18	108.4	1/2" Pure Core) 1 1/2" Corporation Stop	1.	EA	\$	¢		48	608	Concrete Coner Fillet to Include Class	52.	SY	\$	\$
19	108.4	1 1/2" Curb Stop	1.	EA	Ψ \$	ΨΨ				6 Aggregate Base Course (6" Thick)				
20	108.4	Meter Pit (Install Only)	1	EA	\$	• • • • • • • • • • • • • • • • • • •								
21	108.4	1.5" Natural Virgin Core with Blue Virgin Exterior	120.	LF	\$	\$		49	608	Concrete Curb Ramp to Include Class 6 Aggregate Base Course (6" Thick)	91.	SY	\$	\$
22	108.5	Sanitary Sewer Basic Manhole (48" I.D.)	2.	EA	\$	\$		50	608	Detectable Warning (Wet Set)(City	10.	EA	\$	\$
23	108.5	Manhole Barrel Section (D>5') (48"	2.5	VLF	\$	\$		51	620	Supplied) Portable Sanitary Facility	1	LUMP	\$\$	
24	108.5	I.D.) Sanitary Sewer Basic Manhole (60"	1.	EA	\$	\$		52	626	Mobilization	1.	LUMP	\$	\$
27	100.0	I.D.) (Cast In Place Base) See	1.		Ψ	Ψ		53	630	Construction Zone Traffic Control	1.	LUMP	\$	\$
		Standard Contract Documents SS-02.						54	630	Traffic Control Plan	1	LUMP	\$	\$
25	108.5	Manhole Barrel Section (D>5') (60"	5.2	VLF	\$	\$		55	SP-1	Quality Control Testing (Geotechnical Testing)(SP-8). Part Time Inspection	1.	LUMP	\$	\$
		I.D.)								Frequencies Shall Apply. See City of				
26 27	108.6	DELETE Water Quality Outfall Structure - Refer	1.	EA	\$	\$				Grand Junction Standard Contract Documents R&B 3 for Frequencies.				
28	108.7	to Plan Sheet 6 for Detail. Granular Stabilization Material (Type	110.	TON	\$	\$		56	SP-2	4" Conduit (PVC) Per Plan for Future Irrigation	100.	LF	\$	\$
		B)(Crushed Rock) (Includes Haul and Disposal of Unsuitable Excavated						57 58	SP-3 SP-4	Bollard (City Supplied) Trenching and Backfill for Electrical	1. 304.	EA LF	\$ \$	\$
29	202	Material) Removal of Structures and	2.	EA	\$	\$		59	SP-5	Utilities Per Plan (18"w x 36"d) Trenching and Backfill for Electrical	418.	LF	\$	\$
		Obstructions - Abandon Water Service (See SP - 2)						MCR	•	Utilities Per Plan (18"w x 48"d) Minor Contract Revisions			·	• .\$
30	203	Excavation and Embankment-Disposal of Radioactive Materials	200.	CY	\$	\$						d America	<b>4</b> .	<u>٭</u>
31	203	Excavation and Embankment- Earthwork for Water Quality Conrol	1.	LUMP	\$	\$					Ы	d Amoun	C.	Φ
		Pond - Refer to Plan Sheet 6 for Detail. (See SP - 3)							Bid Am	nount:				dolla

DESCRIPTION DATE	DRAWN BY	SCALE
REVISION <u>A</u> STORM POND REVISION02–201 REVISION <u>A</u>	DESIGNED BY JKT DATE 01-2015	
REVISION 🖄 =	– CHECKED_BY DATE	N.T.S.
REVISION \land	- APPROVED BY DATE	

AΜ

Grand Junction

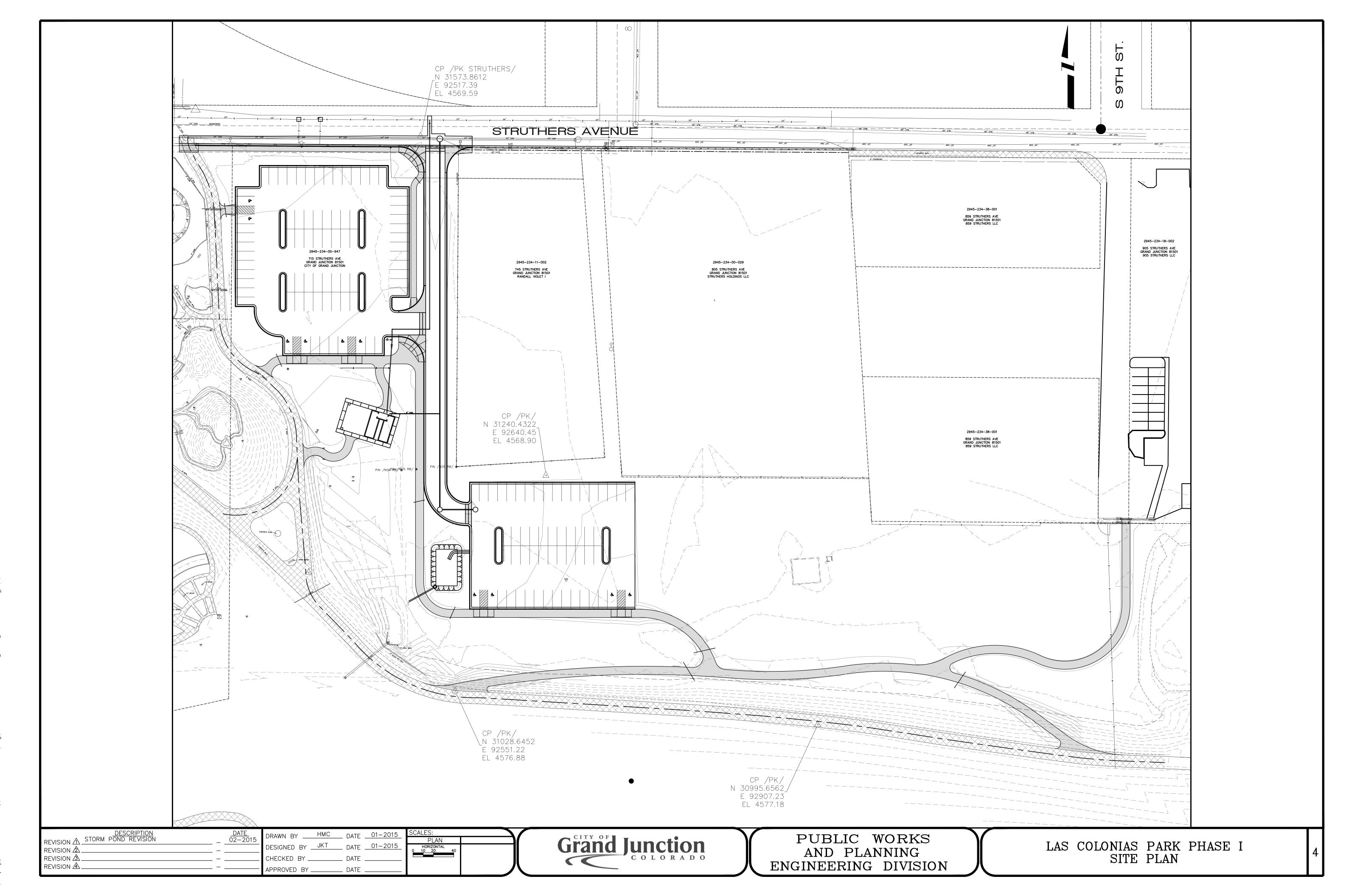
llars

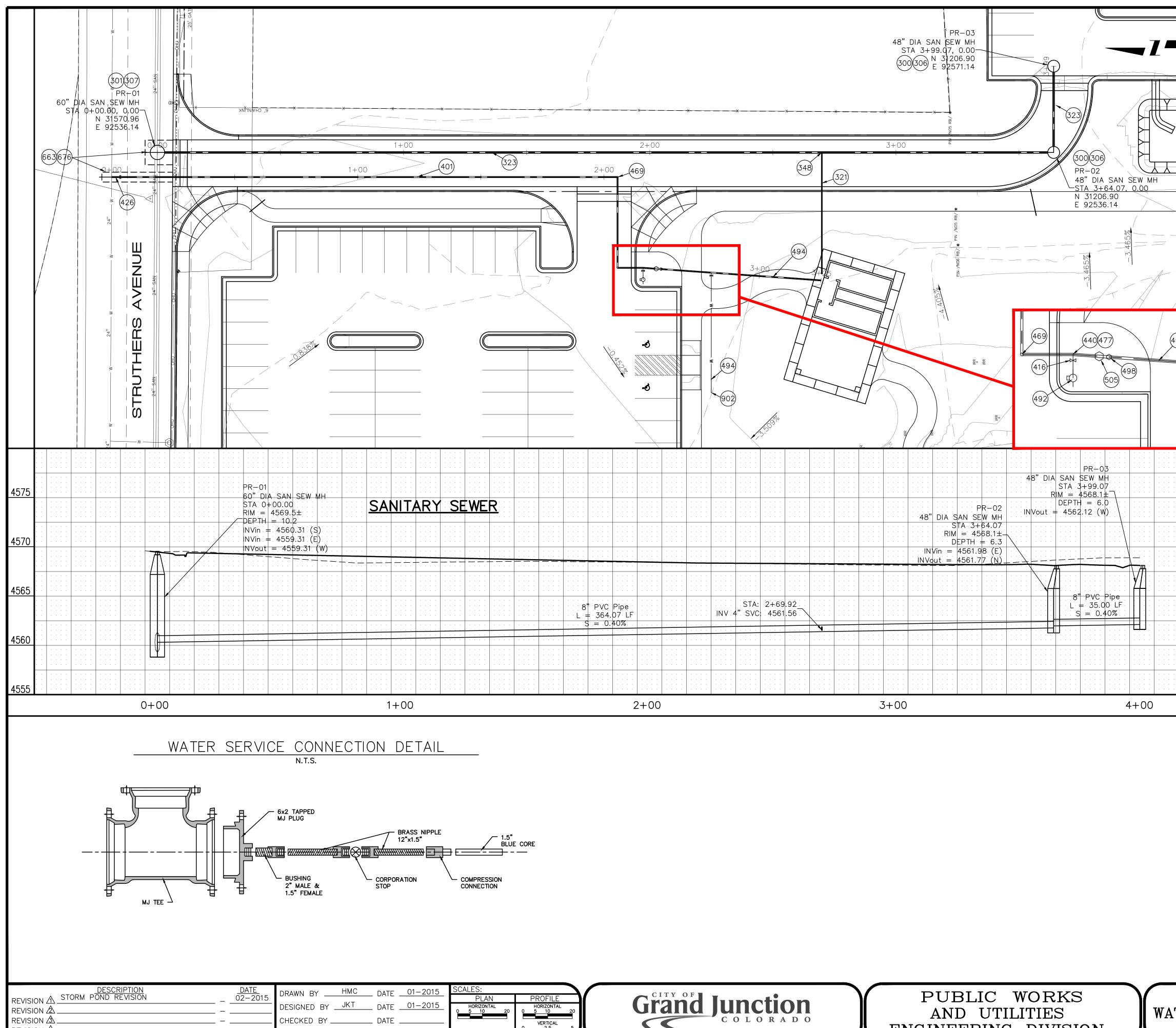
## LAS COLONIAS PARK PHASE I SUMMARY OF APPROXIMATE QUANTITIES

PROJECT NO.

\_\_\_\_\_

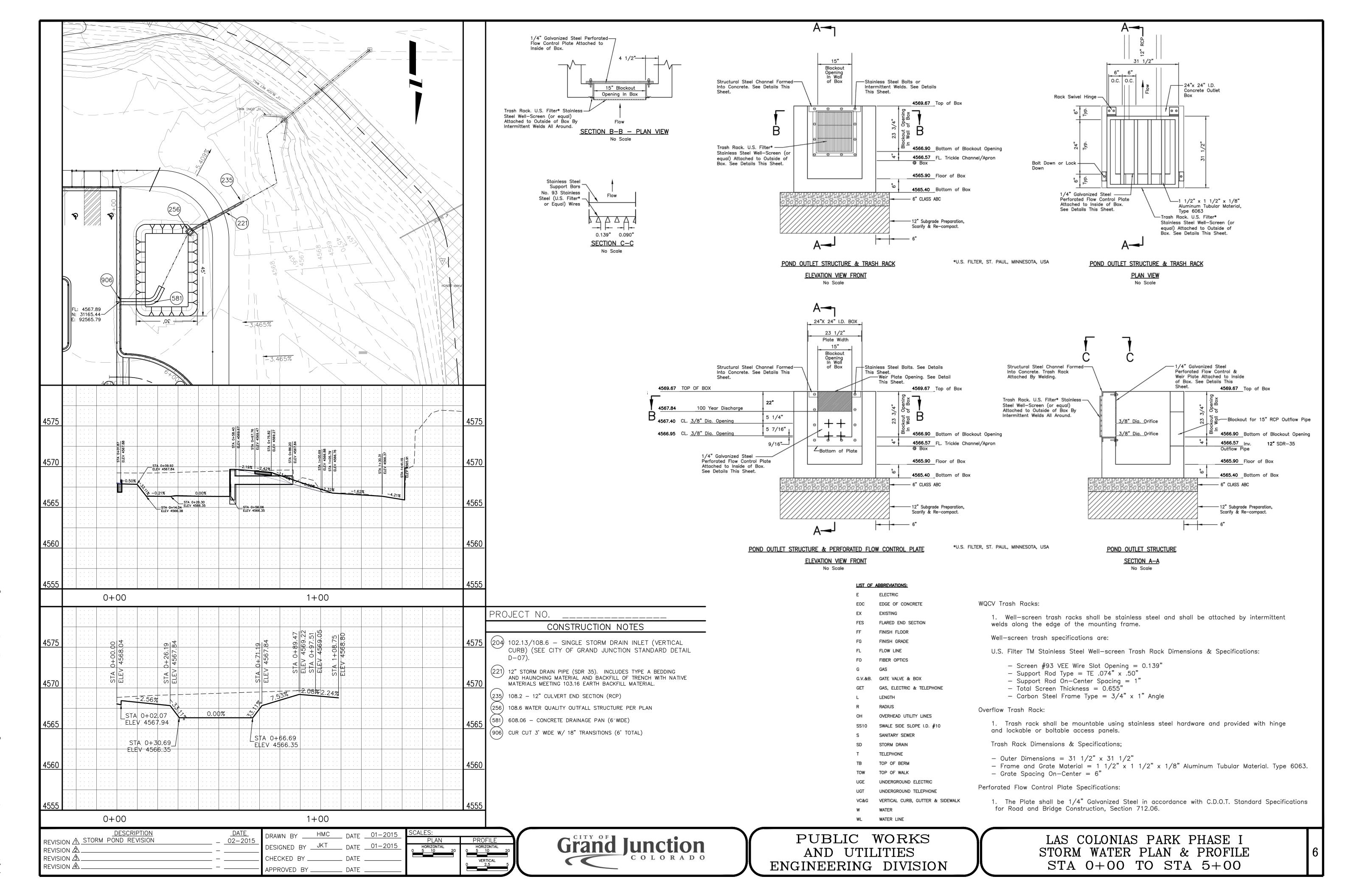
30,000.00

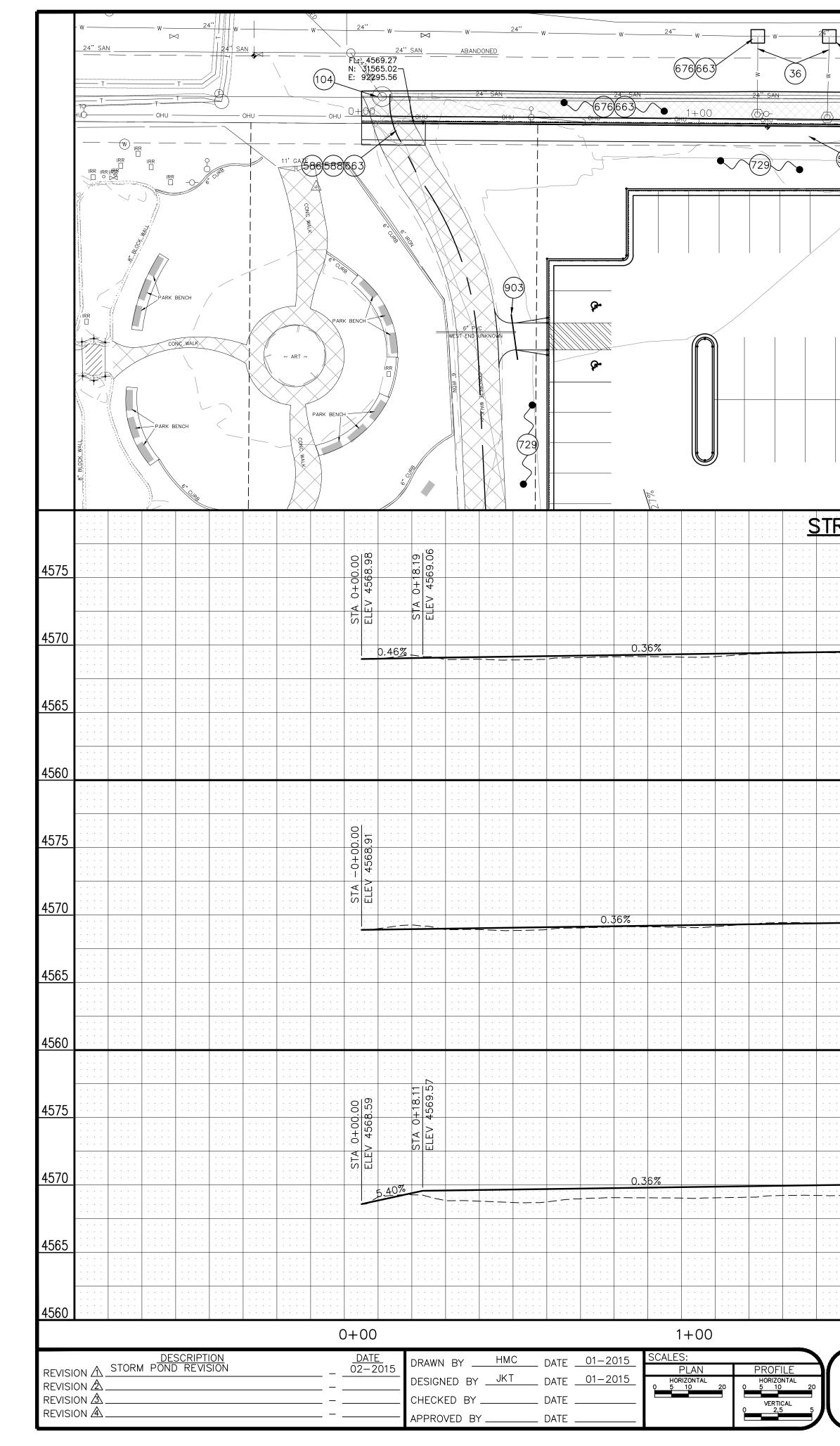




DESCRIPTION	_DATE_	DRAWN BY	НМС	_ DATE .	01-2015	SCALES:	
REVISION A STORM POND REVISION	_ 02-2015					PLAN	PROFILE
		DESIGNED BY .	JK I	_ DATE .	01-2015	HORIZONTAL 0 5 10 20	HORIZONTAL 0 5 10 2
		CHECKED BY _		DATE			
							VERTICAL 0 2,5 5
		APPROVED BY .		_ DATE .			

<i>)</i> )) — — –			
<b>4</b>	PROJECT NO CONSTRUCTION NOTES		
	(300) 102.11/108.5 – SANITARY SEWER BASIC MANHOLE (48" I.D.). INCLUDES CONNECTION OF ADJACENT SEWER LINE, FORMING INVERTS AND ADJUSTING TO FINAL GRADE. (SEE CITY OF GRAND JUNCTION STANDARD DETAIL SS-02).		
YYYYY Y	<ul> <li>(301) 102.11/108.5 - SANITARY SEWER BASIC MANHOLE (60"</li> <li>I.D.). CAST IN PLACE BASE, FORMING INVERTS AND ADJUSTING TO FINAL GRADE. (SEE CITY OF GRAND JUNCTION STANDARD DETAIL SS-02).</li> </ul>		
	(306) 102.11/108.5 - MANHOLE BARREL SECTION (D>5') (48" I.D.).		
	(307) 102.11/108.5 – MANHOLE BARREL SECTION (D>5') (60" I.D.).		
	(321) 102.9/108.2 – 4" GRAVITY SEWER PIPE (SDR 35 PVC). INCLUDES TYPE A BEDDING AND HAUNCHING MATERIAL AND BACKFILL OF TRENCH WITH NATIVE MATERIALS MEETING 103.16 EARTH BACKFILL MATERIAL.		
4568, 1 1	(323) 102.9/108.2 – 8" GRAVITY SEWER PIPE (SDR 35 PVC). INCLUDES TYPE A BEDDING AND HAUNCHING MATERIAL AND BACKFILL OF TRENCH WITH NATIVE MATERIALS MEETING 103.16 EARTH BACKFILL MATERIAL.		
	(348) 102.9/108.3 - 6" x 4" SEWER SERVICE TAP. FULL BODY WYE (SEE STD. DETAIL SS-06).		
494	(401) 102.7/108.2 – 6" WATER MAIN PIPE (C-900 PVC). INCLUDES TYPE A BEDDING AND HAUNCHING MATERIAL AND BACKFILL OF TRENCH WITH NATIVE MATERIALS MEETING 103.16 EARTH BACKFILL MATERIAL.		
	(416) 102.8b/108.3 – 6" GATE VALVE. (426) 102.8d/108.3 – 24" x6" TAPPING SLEEVE AND VALVE		
	(440) 102.8/108.3 - 6" X 6" TEE		
	(442) 102.8/108.3 - 1 1/2" X 1 1/2" TEE (469) 102.8/108.3 - 6", 90° ELBOW		
	(477) 102.8/108.3 – 6" TAPPED PLUG (2" OPENING)		
· · · · · · · · · · · · · · · · · · ·	(492) 102.8a/108.3 – FIRE HYDRANT (494) 102.7c/108.4 – $1\frac{1}{2}$ " water service line (natural virgin		
4575	CORE WITH BLUE VIRGIN EXTERIOR)		
· · · · · · · · · · · · · · · · · · ·	(498) 102.8/108.4 - CURB STOP		
4570	$\sim$		
· · · · · · · · · · · · · · · · · · ·	663 304 – AGGREGATE BASE COURSE (CLASS 6) (6" THICK) 676 401.08 – HOT BITUMINOUS PAVEMENT (3" THICK)		
4565	(GRADING SX, BINDER GRADE PG 64-22) (TWO 1 1/2" LIFTS)		
	(902) BACKFLOW PREVENTION DEVICE (BY OTHERS)		
4560			
4555			
LAS COLONIAS PARK PHASE I TER AND SANITARY SEWER PLAN & PROFILE 5 STA 0+00 TO STA 5+00			

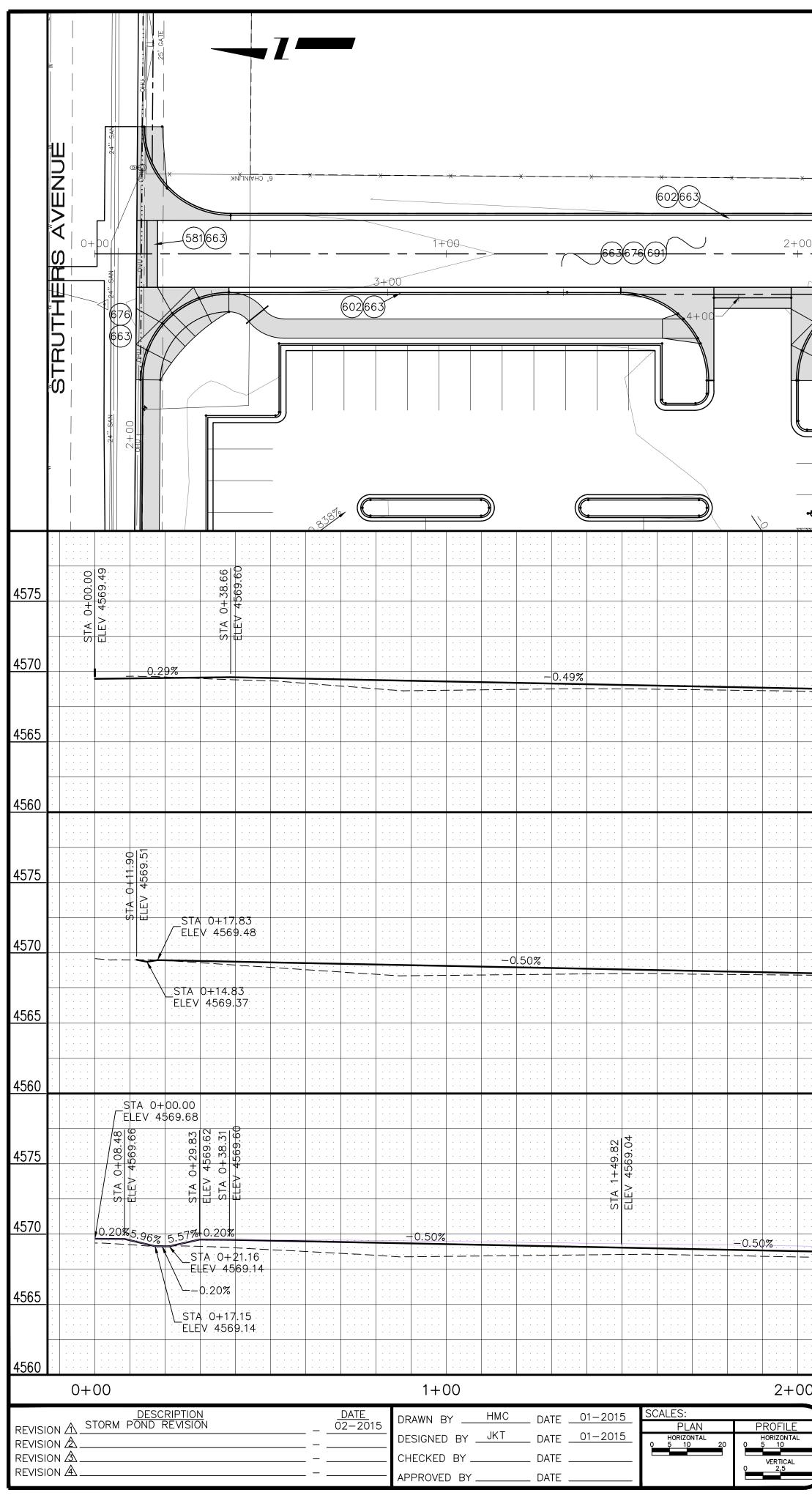




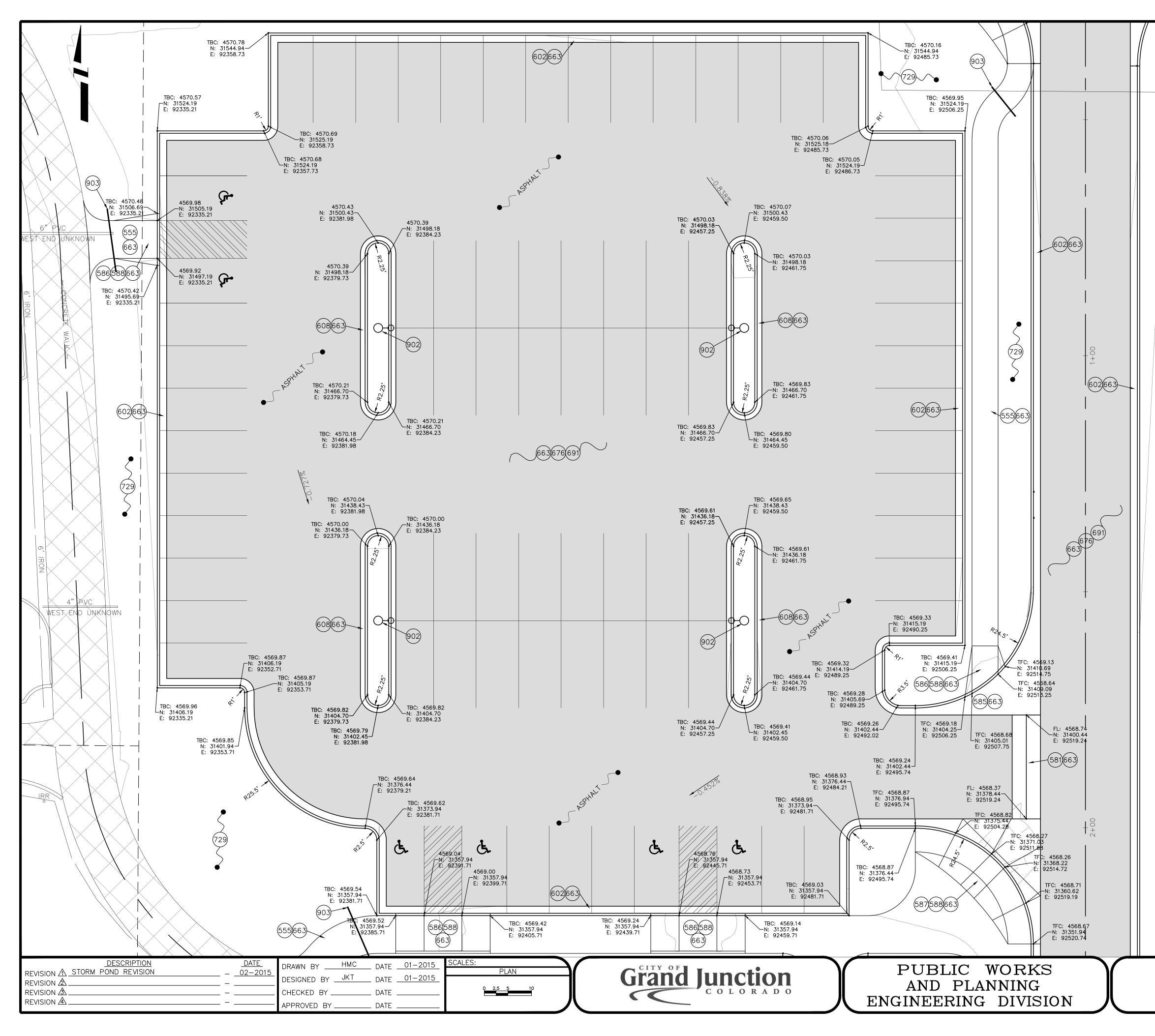
AM

$\begin{array}{c ccccccccccccccccccccccccccccccccccc$	w       24"       w       24"       w       24"       w         STRUTHERS AVENUE	W       241×1         W       241×1         CONSTRUCTION NOTES         36       202 – ABANDON WATER METER AND SERVICE AT MAIN. CLOSE CORPORATION STOP AND CRIMP SERVICE LINE. REMOVE METER PIT AND APPURTENANCES AND DELIVER TO CITY SHOPS.
555663 BOW: 4569.78 N: 31557.95 E: 92495.88 663588587 FF N: E: BOW: 4569.70 N: 31538.45	25 GATE 4569.14 31554.59 32514.84 14569.00 14569.00 1545.99 9250.37 1556.03 1538.45 92520.83 E: 92542.66 1 0 1 0 1 0 1 0 1 1 0 1 1 1 1 1 1 1 1 1 1 1 1 1	<ul> <li>102) 210 - RESET FENCE (6' CHAIN LINK)</li> <li>104) 210 - ADJUST MANHOLE RIM TO GRADE.</li> <li>104) 210 - ADJUST MANHOLE RIM TO GRADE.</li> <li>104) 210 - ADJUST MANHOLE RIM TO GRADE.</li> <li>1056) 608.06 - CONCRETE SIDEWALK (4" THICK)</li> <li>106) 608.06 - CONCRETE DRAINAGE PAN (6'WIDE)</li> <li>106) 608.06 - CONCRETE CORNER FILLET</li> <li>106) 608.06 - CONCRETE CURB RAMP</li> <li>107) 608.06 - CONCRETE INTERSECTION CORNER</li> <li>108) 608.06 - DETECTABLE WARNING</li> <li>109) 603 304 - AGGREGATE BASE COURSE (CLASS 6) (6" THICK)</li> <li>106) 670 401.08 - HOT BITUMINOUS PAVEMENT (3" THICK) (GRADING SX, BINDER GRADE PG 64-22) (TWO 1 1/2" LIFTS)</li> <li>109) 4" CONDUIT (PVC) FUTURE IRRIGATION</li> </ul>
STRUTHERS AVE EOG		·       ·       ·       ·       ·       ·       ·       ·       ·       ·       ·       ·       ·       ·       ·       ·       ·       ·       ·       ·       ·       ·       ·       ·       ·       ·       ·       ·       ·       ·       ·       ·       ·       ·       ·       ·       ·       ·       ·       ·       ·       ·       ·       ·       ·       ·       ·       ·       ·       ·       ·       ·       ·       ·       ·       ·       ·       ·       ·       ·       ·       ·       ·       ·       ·       ·       ·       ·       ·       ·       ·       ·       ·       ·       ·       ·       ·       ·       ·       ·       ·       ·       ·       ·       ·       ·       ·       ·       ·       ·       ·       ·       ·       ·       ·       ·       ·       ·       ·       ·       ·       ·       ·       ·       ·       ·       ·       ·       ·       ·       ·       ·       ·       ·       ·       ·       ·       ·       ·
A 2+41.		· · · · ·       · · · · · <b>4575</b> · · · · ·       · · · · ·       · · · · ·         · · · · ·       · · · · ·       · · · · ·
		4570
·····       ·····       ·····       ·····       ·····       ·····       ·····       ·····       ·····       ·····       ·····       ·····       ·····       ·····       ·····       ·····       ·····       ·····       ·····       ·····       ·····       ·····       ·····       ·····       ·····       ·····       ·····       ·····       ·····       ·····       ·····       ·····       ·····       ·····       ·····       ·····       ·····       ·····       ·····       ·····       ·····       ·····       ·····       ·····       ·····       ·····       ·····       ······       ·····       ·····       ·····       ·····       ·····       ·····       ·····       ·····       ·····       ·····       ·····       ·····       ·····       ·····       ·····       ·····       ·····       ·····       ·····       ·····       ·····       ·····       ·····       ·····       ·····       ·····       ·····       ·····       ·····       ·····       ·····       ·····       ·····       ·····       ·····       ·····       ·····       ·····       ·····       ·····       ·····       ·····       ·····       ·····       ·····       ·····       ·····       ····· <t< td=""><td></td><td>4565</td></t<>		4565
		4560
<u>FLOW LINE</u>		
$\begin{array}{c ccccccccccccccccccccccccccccccccccc$	$ \begin{array}{c} \cdot \cdot$	·····       ····· <b>4575</b> ·····       ·····       ·····         ·····       ·····       ·····
		4570
		·       ·       ·       ·       ·       ·       ·       ·       ·       ·       ·       ·       ·       ·       ·       ·       ·       ·       ·       ·       ·       ·       ·       ·       ·       ·       ·       ·       ·       ·       ·       ·       ·       ·       ·       ·       ·       ·       ·       ·       ·       ·       ·       ·       ·       ·       ·       ·       ·       ·       ·       ·       ·       ·       ·       ·       ·       ·       ·       ·       ·       ·       ·       ·       ·       ·       ·       ·       ·       ·       ·       ·       ·       ·       ·       ·       ·       ·       ·       ·       ·       ·       ·       ·       ·       ·       ·       ·       ·       ·       ·       ·       ·       ·       ·       ·       ·       ·       ·       ·       ·       ·       ·       ·       ·       ·       ·       ·       ·       ·       ·       ·       ·       ·       ·       ·       ·       ·       ·
·····       ·····       ·····       ·····       ·····       ·····       ·····       ·····       ·····       ·····       ·····       ·····       ·····       ·····       ·····       ·····       ·····       ·····       ·····       ·····       ·····       ·····       ·····       ·····       ·····       ·····       ·····       ·····       ·····       ·····       ·····       ·····       ·····       ·····       ·····       ·····       ·····       ·····       ·····       ·····       ·····       ·····       ·····       ·····       ·····       ·····       ·····       ······       ·····       ·····       ·····       ·····       ·····       ·····       ·····       ·····       ·····       ·····       ·····       ·····       ·····       ·····       ·····       ·····       ·····       ·····       ·····       ·····       ·····       ·····       ·····       ·····       ·····       ·····       ·····       ·····       ·····       ·····       ·····       ·····       ·····       ·····       ·····       ·····       ·····       ·····       ·····       ·····       ·····       ·····       ·····       ·····       ·····       ·····       ·····       ····· <t< td=""><td></td><td>· · · · · · · · · · · · · · · · · · ·</td></t<>		· · · · · · · · · · · · · · · · · · ·
		<u>4560</u>
		· · · · · · · · · · · · · · · · · · ·
STA       2+15.59		
		·····       ····· <b>4570</b> ·····       ·····       ·····         ·····       ·····       ·····
		4565
·····       ·····       ·····       ·····       ·····       ·····       ·····       ·····       ·····       ·····       ·····       ·····       ·····       ·····       ·····       ·····       ·····       ·····       ·····       ·····       ·····       ·····       ·····       ·····       ·····       ·····       ·····       ·····       ·····       ·····       ·····       ·····       ·····       ·····       ·····       ·····       ·····       ·····       ·····       ·····       ·····       ·····       ·····       ·····       ·····       ·····       ·····       ······       ·····       ·····       ·····       ·····       ·····       ·····       ·····       ·····       ·····       ·····       ·····       ·····       ·····       ·····       ·····       ·····       ·····       ·····       ·····       ·····       ·····       ·····       ·····       ·····       ·····       ······       ·····       ·····       ·····       ·····       ·····       ·····       ·····       ·····       ·····       ·····       ·····       ·····       ·····       ·····       ·····       ·····       ·····       ·····       ·····       ·······       ·····       ·····		
2+00	3+00	4+00 4+00
E TAL 20 L 5 C 0 L 0 R A D 0	PUBLIC WORKS AND PLANNING ENGINEERING DIVISION	LAS COLONIAS PARK PHASE I STRUTHERS AVE SIDEWALK & RAMPS STA 0+00 TO STA 5+00

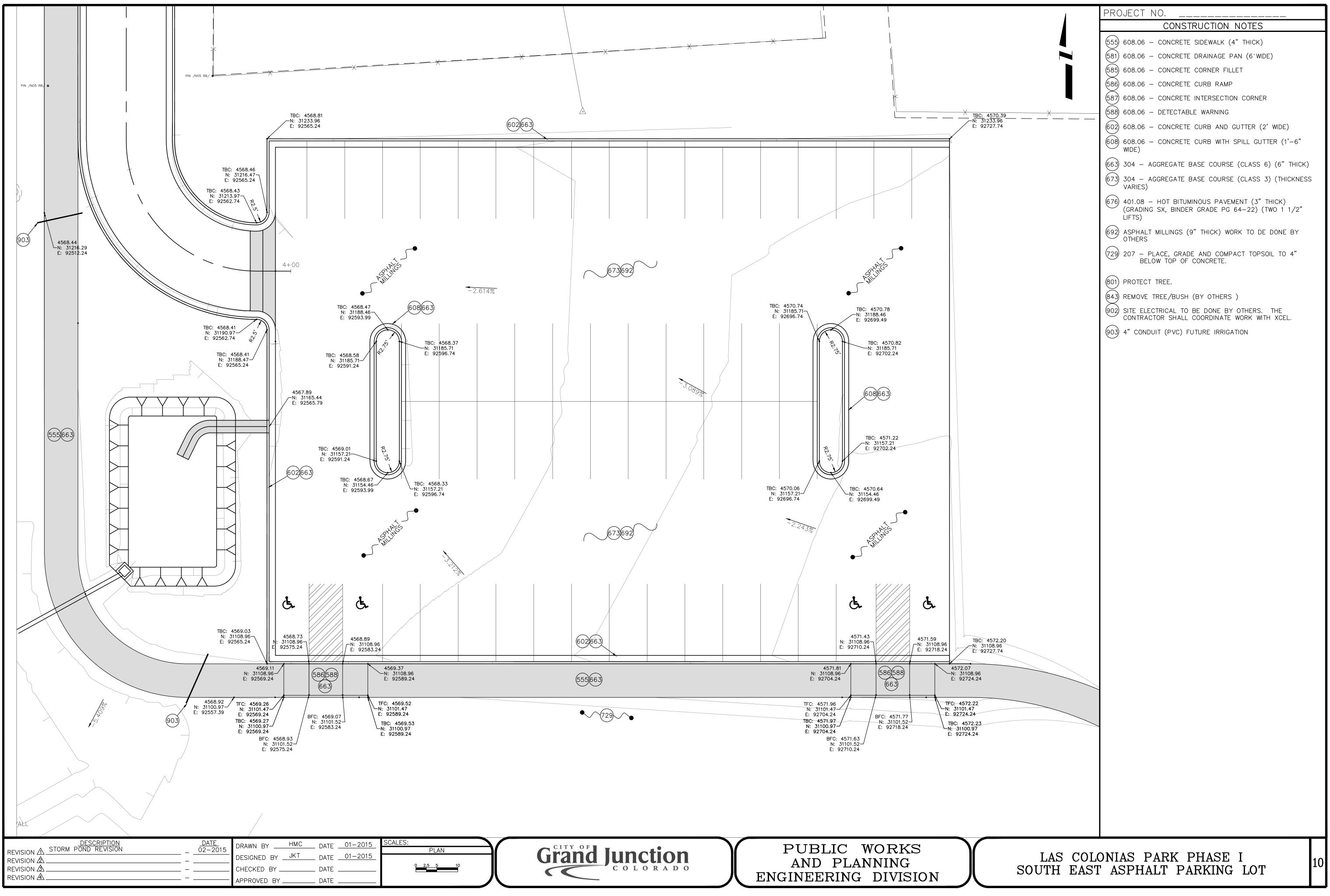
# STA 0+00 TO STA 5+00

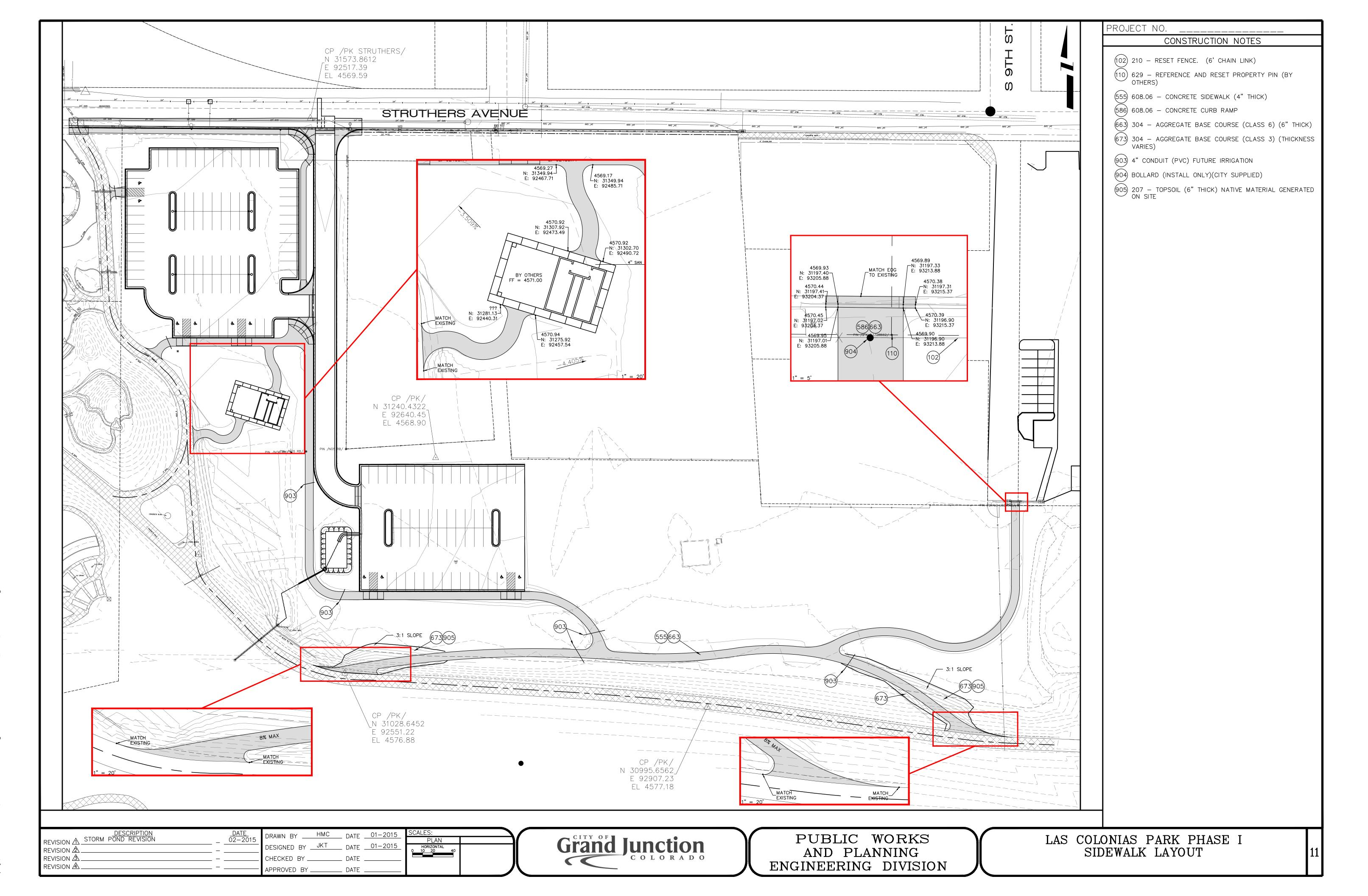


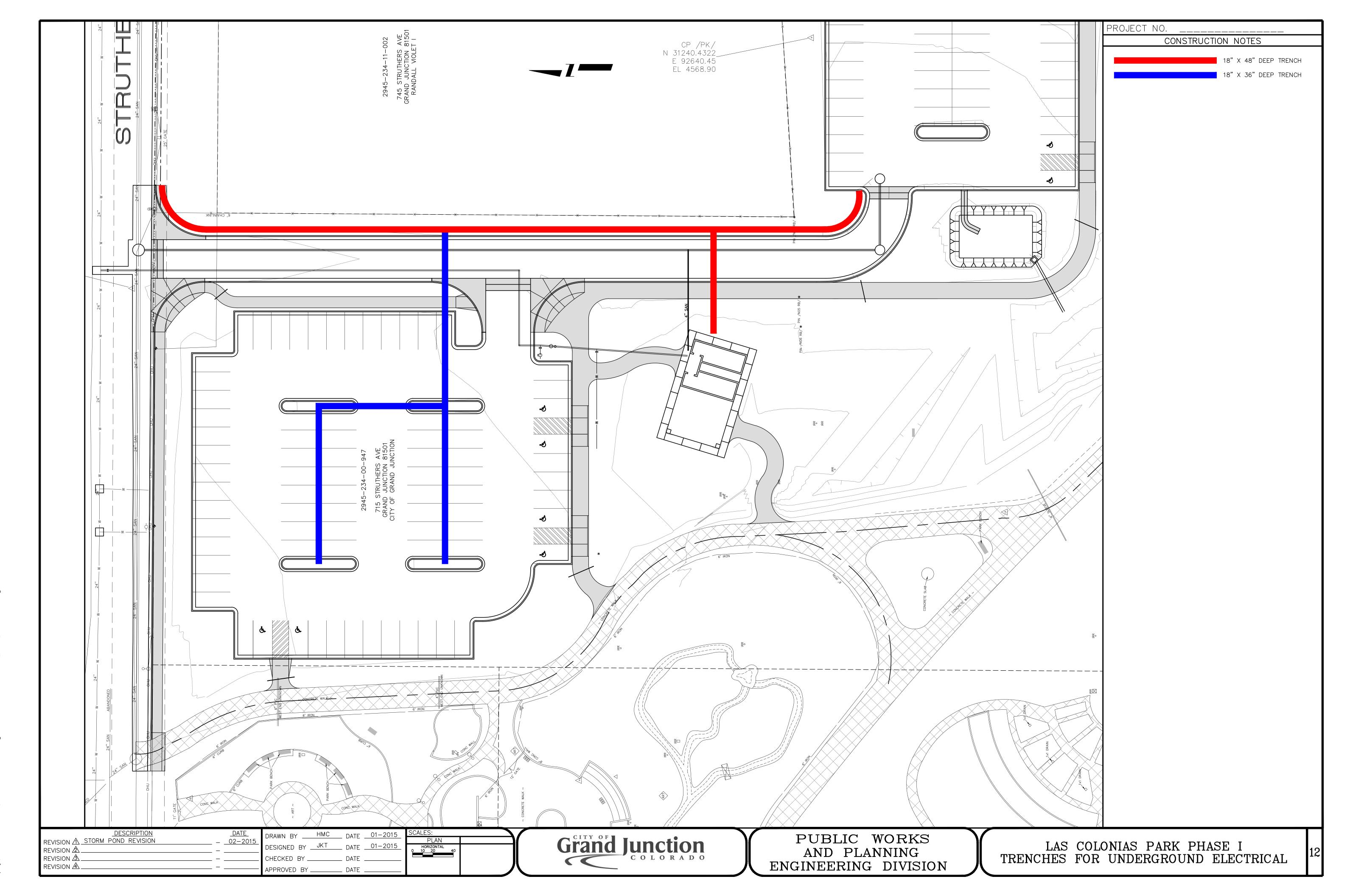
	Contraction of the second seco	-3 -3 -3 -3 -3 -3 -3 -3 -3 -3 -3 -3 -3 -	CURB UTTER
ELEC 4568.66 214 2+28.00 214	80 80 1 1 1 1 1 1 1 1 1 1 1 1 1		4575
			4565
CENTERLINE 55757 5975 5975 5975 5975 5975 5975 5975 5975 5975 5975 5975 5975 5975 5975 5975 5975 5975 5975 5975 5975 5975 5975 5975 5975 5975 5975 5975 5975 5975 5975 5975 5975 5975 5975 5975 5975 5975 5975 5975 5975 5975 5975 5975 5975 5975 5975 5975 5975 5975 5975 5975 5975 5975 5975 5975 5975 5975 5975 5975 5975 5975 5975 5975 5975 5975 5975 5975 5975 5975 5975 5975 5975 5975 5975 5975 5975 5975 5975 5975 5975 5975 5975 5975 5975 5975 5975 5975 5975 5975 5975 5975 5975 5975 5975 5975 5975 5975 5975 5975 5975 5975 5975 5975 5975 5975 5975 5975 5975 5975 5975 5975 5975 5975 5975 5975 5975 5975 5975 5975 5975 5975 5975 5975 5975 5975 5975 5975 5975 5975 5975 5975 5975 5975 5975 5975 5975 5975 5975 5975 5975 5975 5975 5975 5975 5975 5975 5975 5975 5975 5975 5975 5975 5975 5975 5975 5975 5975 5975 5975 5975 5975 5975 5975 5975 5975 5975 5975 5975 5975 5975 5975 5975 5975 5975 5975 5975 5975 5975 5975 5975 5975 5975 5975 5975 5975 5975 5975 5975 5975 5975 5975 5975 5975 5975 5975 5975 5975 5975 5975 5975 5975 5975 5975 5975 5975 5975 5975 5975 5975 5975 5975 5975 5975 5975 5975 5975 5975 5975 5975 5975 5975 5975 5975 5975 5975 5975 5975 5975 5975 5975 5975 5975 5975 5975 5975 5975 5975 5975 5975 5975 5975 5975 5975 5975 5975 5975 5975 5975 5975 5975 5975 5975 5975 5975 5975 5975 5975 5975 5975 5975 5975 5975 5975 5975 5975 5975 5975 5975 5975 5975 5975 5975 5975 5975 5975 5975 5975 5975 5975 5975 5975 5975 5975 5975 5975 5975 5975 5975 5975 5975 5975 5975 5975 5975 5975 5975 5975 5975 5975 5975 5975 5975 5975 5975 5975 5975 5975 5975 5975 5975 5975 5975 5975 5975 5975 5975 5975 5975 5975 5975 5975 5975 5975 5975 5975 5975 5975 5975 5975 5975 5975 5975 5975 5975 5975 5975 5975 5975	<ul> <li></li></ul>		<ul> <li>4560</li> <li>4560</li> <li>4575</li> <li>4575</li> <li>4575</li> </ul>
	STA 3+90.32 ELEV 4568.20 STA 3+93.32 ELEV 4568.07		4570 4570 4565
RIGHT       TBC         8,75       9,89         8,75       9,89		$\begin{array}{cccccccccccccccccccccccccccccccccccc$	4560 4575
	).14% 		4570 4565
00 3+00 The second seco	· · · · · · · · · · · · · · · · · · ·		



	PROJECT NO.		
		CONSTRUCTION NOTES	
	× ×	(581) $608.06 - CONCRETE DRAINAGE PAN (6' WIDE)$	
		608.06 - CONCRETE CORNER FILLET	
		586 608.06 - CONCRETE CURB RAMP	
		(587) 608.06 - CONCRETE INTERSECTION CORNER	
		(588) 608.06 – DETECTABLE WARNING (602) 608.06 – CONCRETE CURB AND GUTTER (2' WIDE)	
	*	608 $608.06 - CONCRETE CURB WITH SPILL GUTTER (1'-6" WIDE)$	
		663 304 – AGGREGATE BASE COURSE (CLASS 6) (6" THICK)	
		676 401.08 – HOT BITUMINOUS PAVEMENT (3" THICK) (GRADING SX, BINDER GRADE PG 64–22) (TWO 1 1/2" LIFTS)	
Ν		(691) SCARIFY AND RECOMPACT 12" OF MATERIAL	
	×	729 207 – PLACE, GRADE AND COMPACT TOPSOIL TO 4" BELOW TOP OF CONCRETE.	
		801) PROTECT TREE.	
		(902) SITE ELECTRICAL TO BE DONE BY OTHERS. THE CONTRACTOR SHALL COORDINATE WORK WITH XCEL.	
		903 4" CONDUIT (PVC) FUTURE IRRIGATION	
	*		
	*		
	*		
	*		
	*		
;	*		
2	*		
		ONIAS PARK PHASE I S ASPHALT PARKING LOT	9
_	_		







Solicitation Name:	Las Colonias Park Phase 1		SIGN-IN SHEET
Solicitation #:	IFB-3997-15-DH		
Date:	2/4/2015		Grand Junction
Time:	2:00pm		
Company Name	Representative Name	Phone	Email
1 GJ Pipe	STEVE ABEYTA	243-4604	Steve, aberta @ gjpipe. com
2 Hudspeth & Associete In	Torge Ochog	970 314 - 6028	Jochoa & hudspethbiz.net
3 MA CONCRETE CONST	JEFF Nima	7.43-3221	MACOURTE PER NIMON CBRESNAN, NOT
4 DIRTWORKS	HAYLEY	256-1691	disturres anstruction @gmail.com
5 A.C.S	Publo Retes	424-5146	ACS 846 Daynay, com
6 MAYSCONCRETE	KEVIN COMBS	970/243-5669	KCOMBSC MAYS CONCEETE. COM
Vostatek Construction	Carl Vostatet	970-434-5660	evostateke anadian. Net
BARNES ELECTRIC	SCOTT SNOW	970-242 6473	bameselectreicdon OfAHUD.com
9 France Connin FCI	have lonin	970-462-2645	
O Skyline Contractorly	JOHN ChUTKA	970 434-9121	SCHUTKA @ SKYCONINC. Com
1 FCI Constinutors	Jon Fleuniven	970 434 9093	
2 JAKTRUCK MG	Christie Harris	970 278 42215	Che Harris @ outlook.con
3 Alcock Concrete	Billy Faster	242-8517	into @ adcock concrete.con
Vista paving corp	Leo Gutierrez	970 245-14 07	Gabriel @ Vistapaving. Com

Solicitation Name:	Las Colonias Park Phase 1		SIGN-IN SHEET
Solicitation #:	IFB-3997-15-DH		
Date:	2/4/2015		Grand Junction
Time:	2:00pm		
Company Name	Representative Name	Phone	Email
PNC: Construction	AUDY Bosch	242-3548	ANDY & Aver Construction . Com
2 Sonterlowstarow	Serer BAUMBALDAR	242-1436	Scotte Sorter digs. com
BUCI Construction .	Tode Schmitt	242.3548	Toolopaciconstruction.com
Tally Ho Construction	Jeff Parrington	970-379-2832	Jeffi Parrington @ AOL Com
5 Tuez 2 Inc	Dary L Becker	970-640-5280	
6		×	
7			
3			
3			
D			
1			
2			
3			
4			