### Parks and Recreation Advisory Board Minutes Regular Meeting – February 5, 2015

### Item 1: Meeting Called to Order by Dr. Scott McBrayer at 12:03 p.m.

Meeting Location: Parks and Recreation Administration Conference Room

Roll Call

Board Members Present: Scott Coleman

Bob Wiig Gary Schroen Dr. Scott McBrayer Kristy Emerson Kyle Emert Marc Litzen

Jim Doody (Ex-Officio)

Parks & Recreation Staff Present: Rob Schoeber, Director

Tressa Fisher, Administrative Specialist Traci Wieland, Recreation Superintendent Mike Vendegna, Parks Superintendent

Guests: Libby Collins, Mesa Land Trust

Rob Bleiberg, Mesa Land Trust

### **Item 2: Approval of Minutes**

Scott Coleman moved to approve the January 5, 2015 Parks and Recreation Advisory Board minutes with the discussed amendments. Marc Litzen seconded. The minutes were approved unanimously.

Motion adopted by the Parks and Recreation Advisory Board: Yes 7 No 0

### **Item 3: Three Sister's Park Plan**

Libby Collins and Rob Bleiberg with Mesa Land Trust presented the proposed Three Sisters Park plan for the Board's approval (See attached). The property, which was deeded to the City in 2012 as a turn-key park, has consisted of three acquisitions totaling over 200 acres and costing over \$2 million, with Great Outdoors Colorado (GOCO) being a primary funder. As part of the agreement with the City to purchase the property, a park plan has been established for the public and is available on the Mesa Land Trust website.

Gary Schroen moved to approve the Three Sisters Park Plan as presented. Marc Litzen seconded. The motion was approved unanimously.

Motion adopted by the Parks and Recreation Advisory Board: Yes 7 No 0

### **Item 4: Whitman Park Survey**

Rob Schoeber distributed the Whitman Park survey results, which included 119 responses (See attached). The stakeholder's group will be meeting later this afternoon to discuss the results and to attempt to move forward with some conceptual designs based on the results (similar to the development process of the

Matchett Park master plan). There currently are not any funds budgeted for changes to the park at this time; the committee is simply working to provide City Council with some options for a future decision.

### **Item 5: Canyon View Playground Update**

Traci Wieland reported the Play to Dream Foundation has worked intensively with John Leane's family to come up with design for the new playground at Canyon View Park. The entire playground is proposed to be handicap accessible with a pour-n-place surface. The project is scheduled for a mid-May opening date that will include a large grand opening celebration.

### **Item 6: For the Good of the Community**


Rob Schoeber briefly discussed the recent acid bottles found on playgrounds in the Denver area. In response, the City of Grand Junction has increased patrols in the parks and are on the lookout for similar situations.

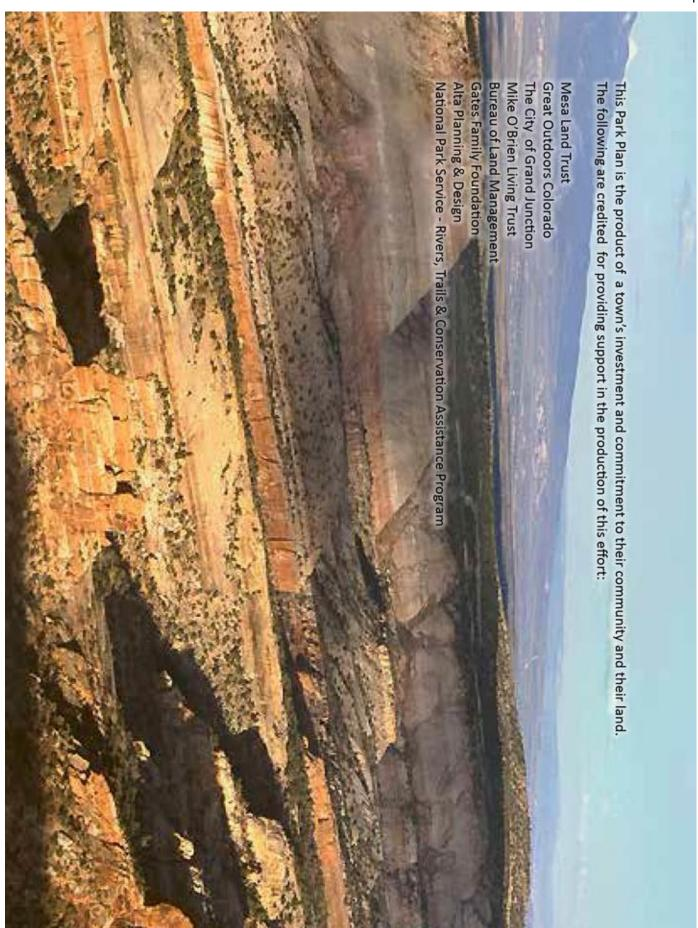
### Item 7: Adjourn


Meeting adjourned at 1:00 p.m.

Respectfully submitted,

Tressa Fisher Administration Specialist







## Goals of the Park Plan

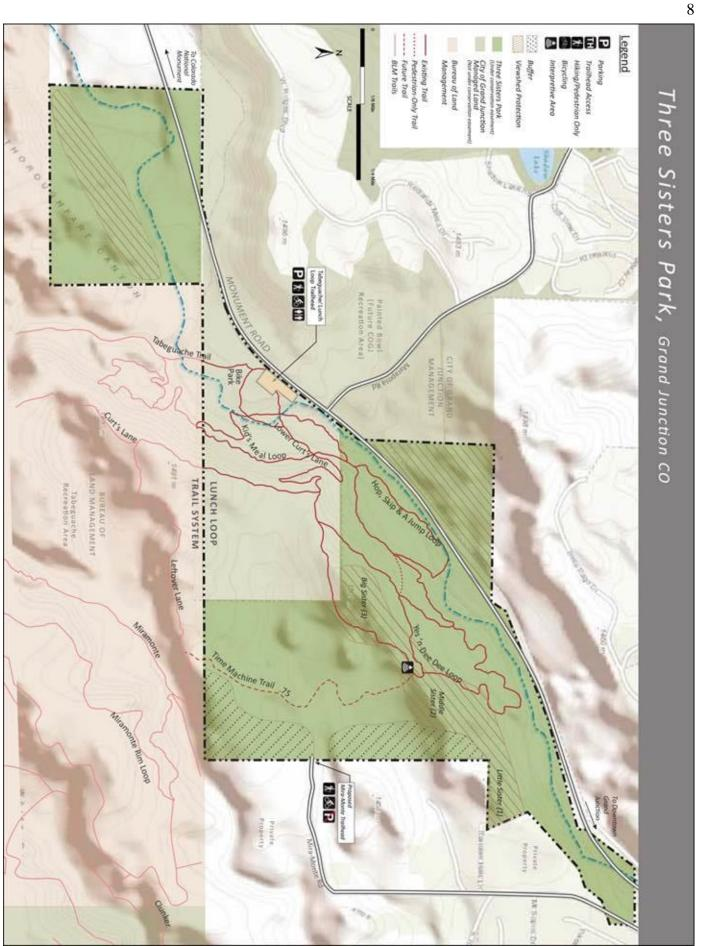
- Enhance the visitor experience
- Trail users, runners, walkers, mountain bikers, dog walkers
- Preserving views
- Develop trails appealing to multiple trail users Trail use, restoration, research, volunteer opportunities
- Sustain sound management of Park by City, BLM, and Mesa Land
- Ensure conservation values through conservation easement



### Trends in Community Use and Support

- Over 120,000 visits per year
- A 5 fold increase in 5 years
- Entrance over half of those drive along Monument Road through the East Gate 775,000 vehicles a year visit Colorado National Monument – well
- Extensive community participation in projects
- Mesa Land Trust was able to raise \$2.3 million, through over 1000 donations to protect landscapes along Monument Road

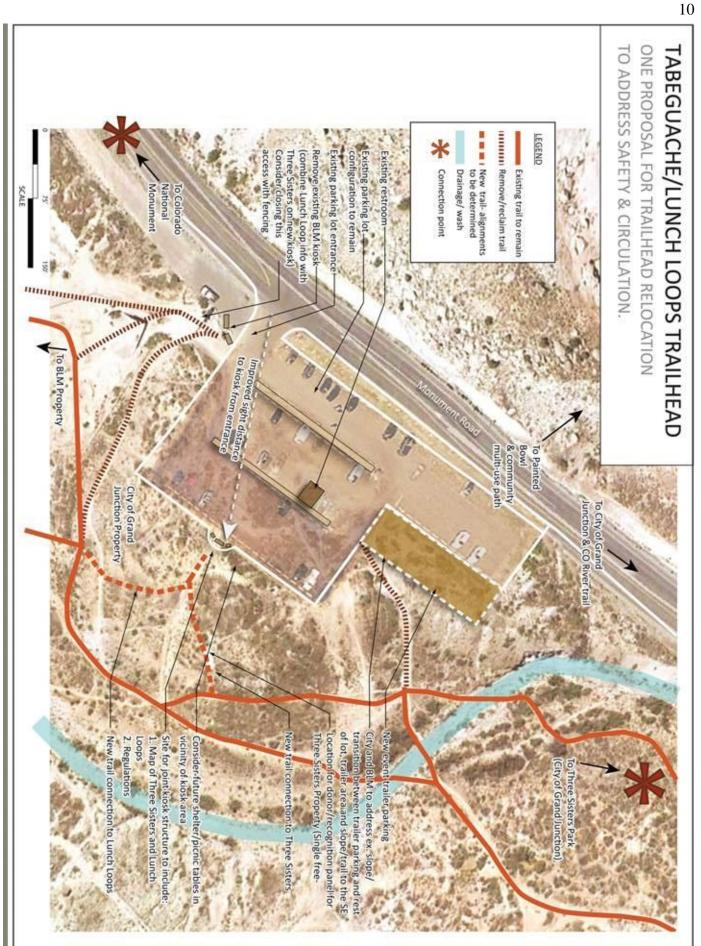


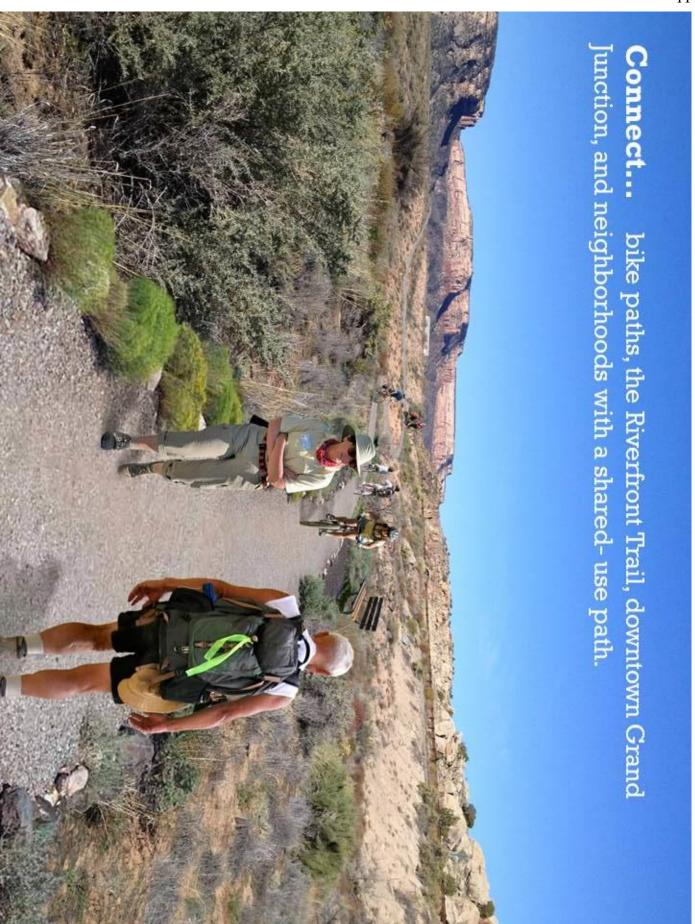


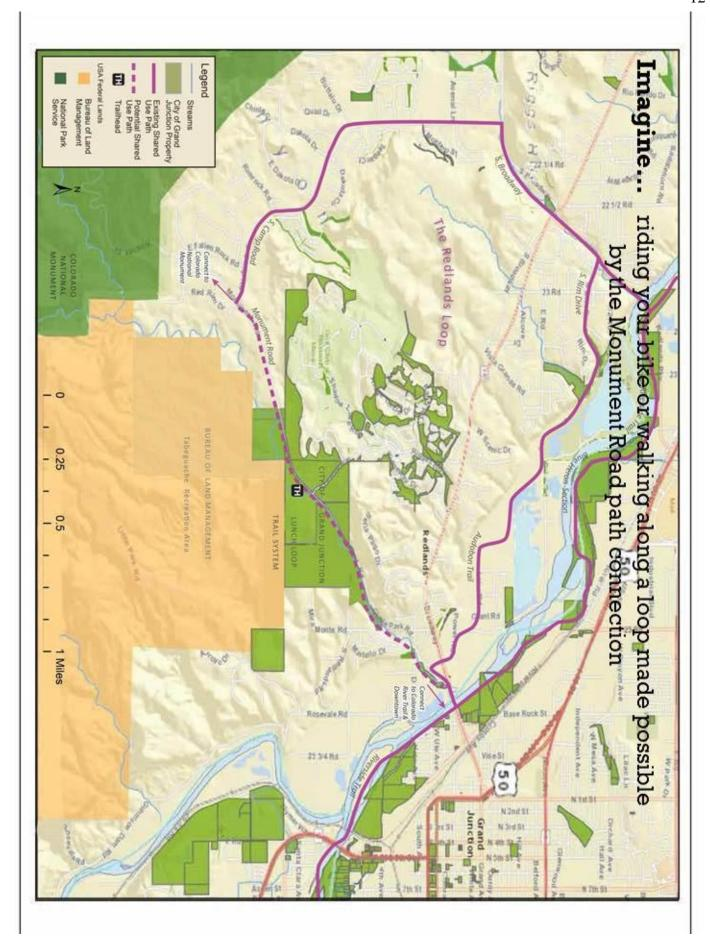
# Community Use & Participation

CMU Faculty, Students Tamarisk Coalition Striders and Westslope Kunners Grand Valley Trails Alliance Aridlands Natural Resource Partners COPMOBA Endoholics and Single Track Sisters Hilltop's Youth Crew Westwater Engineering Volunteers for Outdoor Colorado unior Service League Great Old Broads of the Wilderness local Chapters of the Boy Scouts Colorado Division of Reclamation and Mining Safety









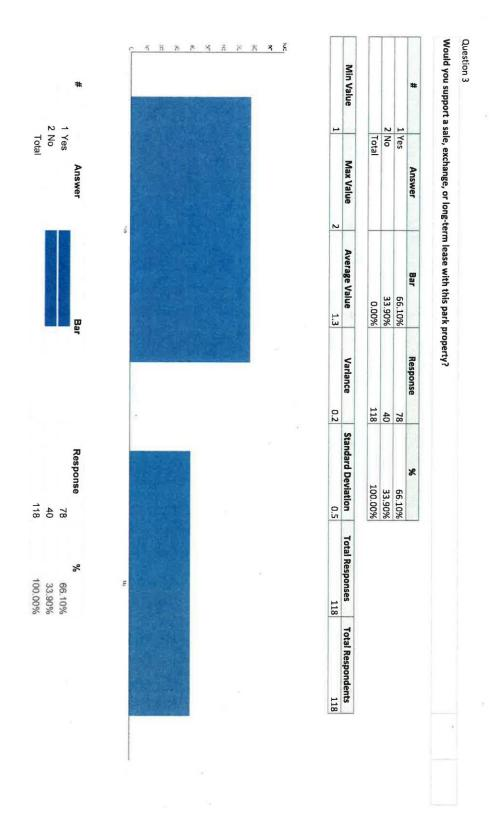
Question 1

Please rank the following options by dragging and dropping in order of your priorities. (#1 being the highest priority and #13 being the lowest priority)

Total		13 Skate Park		12 As is (do nothing)		11 Private		10 Disc Golf Course		9 Dog Park		8 Food Tr		7 Public E		6 Outdoo		5 Low Int		4 Arboret		3 Fitness		2 Commu		1 Addition	*
		ork .		nothing)		11 Private Concessionaires (long-term leases with outdoor recreation operators i.e., miniature golf)		Course		×		8 Food Truck Park (seasonal)		Public Event Plaza (fence entire space and utilize for special events and public gatherings)		Outdoor Exhibits (park could be leased to museum)		S Low Intensity Recreation (outdoor chess, table tennis, bocce ball, etc.)		Arboretum (educational trail highlighting species of trees, flowers, shrubs, etc.)		Fitness Trail / Walking Track		Community Recreation Space (gymnasiums, meeting rooms, senior facilities, etc.)		Additional Park Features (playground, picnic tables, shelter, etc.)	Answer
119	1%	1	11%	13	5%	6	0%	0	3%	4	3%	3	3%	11	8%	9	3%	4	4%	L/s	8%	10	17%	20	1%	1	-
119	1%	ы	4%	i.s	5%	on	2%	2	8%	9	5%	6	6%	7	10%	12	11%	13	20%	24	8%	10	8%	10	12%	14	2
119	5%	6	4%	5	5%	6	5%	6	1%	1	5%	6	8%	9	9%	11	5%	6	13%	15	11%	13	13%	15	17%	20	3
119	1%	1	3%	4	4%	S	3%	4	5%	6	7%	8	7%	00	9%	11	7%	00	13%	16	16%	19	13%	16	11%	13	4
119	5%	6	7%	00	5%	6	13%	15	7%	00	7%	00	5%	6	3%	u	15%	18	11%	13	8%	10	10%	12	5%	6	s
119	4%	5	3%	4	5%	6	14%	17	10%	12	4%	5	8%	9	7%	00	15%	18	6%	7	14%	17	5%	6	4%	S	6
119	1%	1	6%	7	8%	10	6%	7	11%	13	10%	12	2%	2	15%	18	11%	13	3%	4	12%	14	9%	11	6%	7	7
119	3%	4	3%	4	4%	5	13%	15	6%	7	18%	22	7%	00	12%	14	9%	11	7%	00	9%	11	6%	7	3%	3	8
119	3%	4	3%	3	13%	15	6%	7	13%	16	14%	17	8%	9	11%	13	12%	14	5%	6	6%	7	5%	6	2%	2	9
119	7%	00	3%	4	16%	19	17%	20	8%	10	7%	00	13%	15	8%	10	5%	6	4%	5	4%	5	5%	6	3%	w	10
119	20%	24	3%	4	16%	19	7%	00	13%	15	6%	7	9%	11	7%	00	4%	5	6%	7	1%	1	4%	ıs	4%	ú	F
119	26%	31	5%	6	10%	12	12%	14	10%	12	8%	10	13%	16	0%	0	3%	3	4%	S	1%	1	4%	5	3%	4	12
119	2356	27	44%	52	3%	4	3%	4	5%	6	6%	7	7%	00	2%	2	0%	0	3%	4	1%	1	0%	0	3%	4	13
		119		119		119		119		119		119		119		119		119		119		119		119		119	Responses
		10.3		8,9		8.1		8,0		7,9		7.7		7.5		6.2		6,2		5,5		5,3		5.1		4.3	Mean

There are a number of options a	Question 2
avallable to increase parking in the downtown	
area. Please rank the following options b	

*	Answer	4	2	w	4	u	Responses	Mean
1	On-Street Parking (diagonal parking located on 4th Street and / or Ute Avenue)	27	40	17	16	00	108	2.4
		25%	37%	16%	15%	7%		
2	Museum Parking (relocating current museum parking to Whitman Park space allowing expansion for museum)	28	21	28	24	7	108	2.6
		26%	3661	26%	22%	6%		
u	Flow-Through Parking Lot on the East and West Sides of the Park Similar to Sherwood Park	28	19	25	23	13	108	2,76
		26%	18%	23%	21%	%21		
4	Reduce Park Size for Parking Spaces	11	19	29	33	16	108	3,2
		2001	18%	27.5	323	1681		
5	Parking Garage	14	9	9	12	64	108	4.0
		13%	358	268	255	3465		
	Total	100	100 100 100 100	100	200	100		



Question 4

The City is moving forward with Las Colonias Park and Matchett Park developments. Please rank the Whitman Park renovation in terms of importance related to the other park developments.

100.00%	119	0.00%	Total	
36.97%	44	36.97%	7 Much Lower	
15.13%	18	15.13%	6 Slightly Lower	
21.01%	25	21.01%	3 About the Same	
17.65%	21	17.65%	2 Higher	
9.24%	11	9.24%	1 Much Higher	
*	Response	Bar	Answer	#

Min Value

Max Value

Average Value

Variance

Standard Deviation

**Total Responses** 

119

Total Respondents

2.3

5.4

4.6

Answer  1 Much Higher  1 Higher  2 Higher  3 About the Same 6 Slightly Lower  7 Much Lower  Total  Response  11  21  24  44  119						#
Bar Response 11 21 25 18 44	7 Much Lower Total	6 Slightly Lower	3 About the Same	2 Higher	1 Much Higher	Answer
Response 11 21 25 18 44 119				1000年の日本の日本の日本の日本の日本の日本の日本の日本の日本の日本の日本の日本の日本の		Bar
Response 11 21 25 18 44 119						
	119	18	25	21	11	Response
% 9.24% 17.65% 21.01% 15.13% 36.97% 100.00%				_		%

## Please use this space to include any general comments or suggestions you have.

- 1 Improvements to Whitman Park must include provisions to reduce/eliminate transient/homeless loitering, which in my opinion has reduced the general public's use of the park
- Without parking close by, the only folks who will use the park will be the same ones using it now. At age 70, it will have to be a lot more friendly to users other than those folks, for me to go
- Sale or lease to the museum or multiple use with the museum would be the best option
- 4 Please clean this park up.....it looks terrible
- 5 Proximity to bus terminal will always be a problem due to nature of many bus users. Parking is a big problem. Park is relatively "downtown" and I don't think people are ready to come downtown
- 6 if the museum doesn't see any potential for the park I think the city should use the park for future development. Either the city build on it or sell it to be developed. make sure it doesn't go idle
- 7 Using the park for parking would help to get the transients out of the area where people coming to the city could have a better first impression of the city
- 8 Where will the homeless move if the park becomes unavailable to them? They are already at 9th and Ute and at Hawthorne Park. Probably at others too. If the homeless problem can be
- 9 Results of this study should not be used because none of the options included estimated cost.
- 11 Traffic patterns are the worst problem for the park 10 Until the problem of vagrants in the park is solved, nothing the city does will make the park a viable option for the community. If the city decided to build a community recreation center, this it's just in the wrong place now. Parking for G.J.P.D. and the Museum makes the most sense to me. But again, there would be a
- 12 Why don't you run a survey of how well Charter customers feel about the service they are getting since you contracted them? Ask how many people would prefer a 1 year contract renewal. etc
- 14 In order for the park to be a success, the first order of business is to move the existing people out of the area. You cannot expect anyone to want to use a park when it is filled with vagrants. I 13 Perhaps, I am reading too much into this effort. Nevertheless, it seems as if this is the response to the inability/unwillingness to control the vagrant problem in the park. At sometime, the City

16 The issue of transients / homeless people needs to seriously addressed. Otherwise, the city will just be investing time and money to make a nicer park for them. I do not feel comfortable or safe

- 15 Clean it up. Try to move the transients
- 18 Bigger issue is public safety of current park that deters use by general public 17 Would love to see this park reclaimed as a place to picnic, Holiday Gatherings, Strolling. A true urban park for everyone not for the homeless. We own property downtown and I would never walk
- 19 Afraid to use Whitman Park.....we do not go there ever. Turning it into a parking lot might be a good thing
- 20 A safe place for food truck Fridays would be awesome and this would be a great park for it!
- 21 Parks are usually a benefit to the surrounding neigbhorhood but Whitman is a detriment. Whitman park neighbors do not benefit from the park setting as they are all commercial, civic, or
- 22 The situation with the traffic makes this a not very usable space. It's green and it's pretty.
- 24 Ms. Sam; You will notice, I did not answer a couple of the pages simply, because there wasn't a choice there, that I could make. First of all, IMO, nothing good will come of this until the problem 23 The main objective should be to eliminate the loitering in this park. When I think of a park, I think of family friendly and a great place to take your kids to play. I would never dream of taking my
- 26 Put the kid-friendly, interactive fountain (like the one you shut down on Main Street) in Whitman park! Purchase a big sculpture from local "found art" artist Lyle Nichols in Palisade for display in 25 This park is developed but nobody wants to use it because it is always full of vagrants. Not the place you want to take the family to for an outing. On the sale of the property I put no. That is not
- 27 Can't have too much park space.
- 29 Due to location and size, I think this park is low priority 28 The biggest improvement that was made to the park was when the bushes and trees were trimmed back so that the park could be visually monitored
- 31 Matchette park is just fine the way it is. I use it on a regular basis, and I use it because I like it the way it is. If Matchette park gets developed I will use it less
- 32 If parking isn't provided, it's hard to see how anything else works.
- 33 The historical significance of the park should be considered in making decisions.

- 34 Traffic circles should be eliminated. They are dangerous!
- 35 We need our open spaces and parks BUT that park has limited use by tax-paying individuals. It is historical and adjacent to our Museum of Western Colorado. It is a shame that tourists and tax-
- 36 This city park has been neglected for years.
- 37 If you could sell the property to a private business then there would be more tax revenue for the downtown
- 38 Whitman Park has become a home for vagrants and its an eye sore. The City should not allow it to be.
- 39 I believe a healthy downtown atmosphere that is family friendly as currently exists on main street is key to keeping this area attractive and safe for residents. South of main it feels less safe at
- 41 Whitman park is worthless in its present state, going so far as to add to the crime and drug problems. The park should be razed along with the entire block west of Whitman to Pitkin Ave in front 40 With the high volume of traffic on all four sides of the park and lack of parking, it is foolish to think of any improvement that would significantly increase the number of users. All this is an effort
- 42 Where will the "loiterers" go? It seems to me that's the part of the issue not addressed.
- 43 Some of the listed ideas for the park are great, but I can't envision them working until the homeless people loitering situation is resolved. The loitering and panhandling in Grand Junction gives a
- 44 The location of Whitman, being flanked on all sides by busy streets makes it impractical for any actual park activity ... too dangerous for children or dog play, or adults running after balls, etc. It
- 46 Which park will they relocate to? In my opinion, by redesignating Whitman to other uses, you are just setting up another park to become the future favorite loitering location. Do you have a 45 The city should use the park space instead of allowing the homeless to use it as the center for their begging business. Make sure that whatever is done doesn't result in the homeless moving to

48 Up grading Whitman park will not address the homeless problem. I feel resources should be used elsewhere, as Whitman park is not in a very desirable or easily accessed area of town

- 47 Put your resources on Machett Park and make it mostly trails and trees for walking.
- 50 anxious to see Matchett park started. 49 I would go for a trade of property if a better location or better possibilities would be in the trade.
- 51 Is it possible to make this survey more confusing and complicated? Probably the worst format I have ever seen.
- 52 First let me clarify that I have a problem with the premise of this questionnaire. I see loitering as a main purpose of a park. If you want to complain that bums hang out there then you need to
- 53 We need to have some sort of a resolution to the homeless problem. My family is not comfortable using the park as it is now occupied by large numbers of homeless
- 55 This park is located between really busy streets. Some of the proposed uses may pose safety concerns. This is somewhat of a gateway spot for downtown. Changing the use to some of the 54 | think it would be a good idea to partner as much as possible with the existing museum. It seems that there are some common interests, and with the close proximity of the two entities it would
- As an armateur local historian I would be unforgiving if the city chose to sale, reduce or lease this historic property. The fact that none of the four corner parks (Emerson, Washington, Hawthorne
- 58 I think the one way system on Ute and Pitkin should move one street south and connect Whitman Park with Museum Property, close Ute between 5th and 4th streets and adding parking there 57 The two references to privatizing/long-term leases are a little confusing. I would support long-term leasing to a private recreation operator for PART of the park, because it could privatize
- 60 Something needs to be done to re-invigorate that area and making the park an safer, healthier area would do just that. What ever is done, we need to recognize that there is a situation there While I would love to see the backside of the burns, I think that, in this day and age of correctness, we are stuck with them. I do wish that you would repaint the little blue room a different color
- 61 Most importantly is to get rid of the panhandlers and improve the overall looks of the park. For people passing through the city and seeing this is just downright wrong and sends the wrong The park is unusable by the rest of the population because of the vagrants. The vagrants have to go somewhere and tend to be in that area because of the services near by. We need to be
- 64 Just getting the vagrants out of this park will help it tremendously. No one will use this park while a bunch of bums and alcoholics are sitting around there. It is such a beautiful park with shade 63 GJ is currently struggling to maintain and upkeep their existing parks. Expansion of new facilities should happen ONLY when we are able to keep or improve existing amenities and facilities in
- 66 This is a highly visible area in the city. I think it reflects badly for visitors to our city when they pass through and see the park as it is currently. I have heard numerous poor comments about 65 every possible use/improvements has to consider, initially, if improvements will be used by residents other than homeless. If not, I opt for no changes to Whitman; spend time and resources on