CITY OF GRAND JUNCTION, COLORADO

RECEPTION #: 2723777, 9K 5723 PG 657 05/13/2015 at 12:48:39 PM, 1 OF 4, R \$25.00 S 51.00 Shella Reiner, Mesa County, CO CLERK AND RECORDER

ORDINANCE NO. 4661

AN ORDINANCE ANNEXING TERRITORY TO THE CITY OF GRAND JUNCTION, COLORADO

SKUNK HOLLOW ANNEXATION

APPROXIMATELY 0.760 ACRES OF PUBLIC RIGHT-OF-WAY FOR 26 ROAD

LOCATED NORTH OF KELLEY DRIVE AND SOUTH OF H ROAD

WHEREAS, on the 1st day of April, 2015, the City Council of the City of Grand Junction considered a petition for the annexation of the following described territory to the City of Grand Junction; and

WHEREAS, a hearing on the petition was duly held after proper notice on the 6th day of May, 2015; and

WHEREAS, the City Council determined that said territory was eligible for annexation and that no election was necessary to determine whether such territory should be annexed;

NOW, THEREFORE, BE IT ORDAINED BY THE CITY COUNCIL OF THE CITY OF GRAND JUNCTION, COLORADO:

That the property situate in Mesa County, Colorado, and described to wit:

SKUNK HOLLOW ANNEXATION

A certain parcel of land lying in the Northwest Quarter of the Northwest Quarter (NW 1/4 NW 1/4) of Section 35, Township 1 North, Range 1 West of the Ute Principal Meridian, County of Mesa, State of Colorado and being more particularly described as follows:

BEGINNING at the Northwest corner of the NW 1/4 NW 1/4 of Section 35, Township 1 North, Range 1 West of the Ute Principal Meridian and assuming the North line of the NW 1/4 NW 1/4 of said Section 35 bears N 89°55'47" E with all other bearings contained herein being relative thereto; thence from said Point of Beginning, N 89°55'47" E along the North line of the NW 1/4 NW 1/4 of said Section 35, a distance of 30.00 feet; thence S 00°10'31" E, along the West line of Skunk Hollow Minor Subdivision, as same is recorded in Plat Book 15, Page 22, Public Records of Mesa County, Colorado, said line being 30.00 feet East of and parallel with, the West line of the NW 1/4 NW 1/4 of said Section 35, a distance of 1104.12 feet; thence S 89°49'29" W, a distance of 30.00 feet to a point on the West line of the NW 1/4 NW 1/4 of said Section 35; thence N 00°10'31" W, along the West line of the NW 1/4 NW 1/4 of said Section 35, a distance of 1104.18 feet, more or less, to the Point of Beginning.

CONTAINING 33,124 Sq. Ft. or 0.760 Acres, more or less, as described.

be and is hereby annexed to the City of Grand Junction, Colorado.

INTRODUCED on first reading on the 1st day of April, 2015 and ordered published in pamphlet form.

ADOPTED on second reading the 6th day of May, 2015 and ordered published in pamphlet form.



President of the Council

STATE OF COLORADO County of MESA I hereby certify that this instrument was filed for record

MAY 1 3 2015

at 12:48 P M and recorded in Book 5723 Page 657 Mesa County Clerk & Recorder By Rose Tologia Deput



| STATE OF COLORADO, COUNTY OF MESA | |
|-----------------------------------|----------------|
| PECORGEDAT 12:48 OCLOCK P | u . |
| RECORCEDAT TAY TO COCOOL | COUNTY RECORDE |
| RECEPTION NO. 2723777 | COOMITIES |

I HEREBY CERTIFY THAT the foregoing Ordinance.

being Ordinance No. 4661 was introduced by the City Council of the

City of Grand Junction, Colorado at a regular meeting of said body

held on the 1st day of April, 2015 and that the same was published in

The Daily Sentinel, a newspaper published and in general circulation

in said City, in pamphlet form, at least ten days before its final

passage.

I FURTHER CERTIFY THAT a Public Hearing was held on the

6th day of May, 2015, at which Ordinance No. 4661 was read,

considered, adopted and ordered published in pamphlet form by the

Grand Junction City Council.

IN WITNESS WHEREOF, I have hereunto set my hand and

affixed the official seal of said City this $\frac{\sqrt{2^m}}{2^m}$ day of May, 2015.

Stephanie Tuin.

City Clerk

Published: May 8, 2015

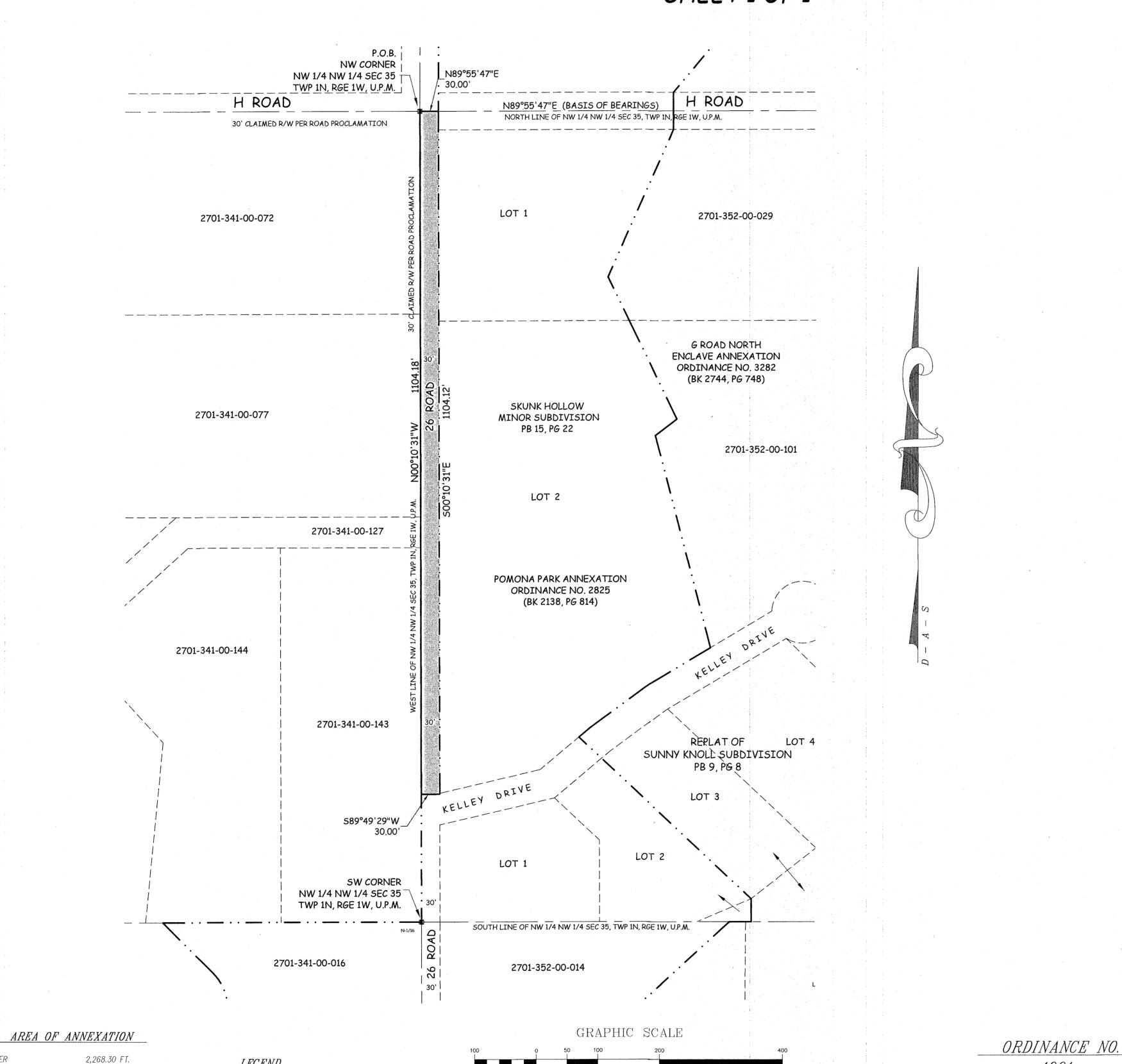
Published: April 3, 2015

Effective: June 7, 2015

SKUNK HOLLOW ANNEXATION

SITUATE IN THE NW 1/4 NW 1/4 OF SECTION 35, TOWNSHIP 1 NORTH, RANGE 1 WEST UTE PRINCIPAL MERIDIAN

COUNTY OF MESA, STATE OF COLORADO SHEET 1 OF 1

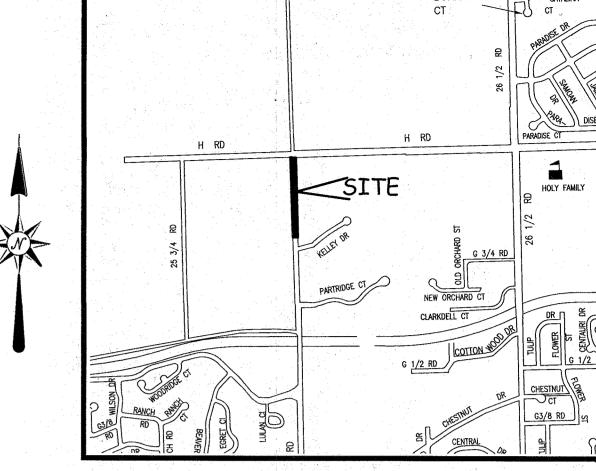


1 inch = 100 ft.

LINEAL UNITS USED HEREIN = U.S. SURVEY FOOT, AS ESTABLISHED

SCALE

1" = 100'



LOCATION MAP: NOT-TO-SCALE

DESCRIPTION

A certain parcel of land lying in the Northwest Quarter of the Northwest Quarter (NW 1/4 NW 1/4) of Section 35, Township 1 North, Range 1 West of the Ute Principal Meridian, County of Mesa, State of Colorado and being more particularly described as follows:

BEGINNING at the Northwest corner of the NW 1/4 NW 1/4 of Section 35. Township 1 North, Range 1 West of the Ute Principal Meridian and assuming the North line of the NW 1/4 NW 1/4 of said Section 35 bears N 89°55'47" E with all other bearings contained herein being relative thereto; thence from said Point of Beginning, N 89°55'47" E along the North line of the NW 1/4 NW 1/4 of said Section 35, a distance of 30.00 feet; thence 5 00°10'31" E, along the West line of Skunk Hollow Minor Subdivision, as same is recorded in Plat Book 15, Page 22, Public Records of Mesa County, Colorado, said line being 30.00 feet East of and parallel with, the West line of the NW 1/4 NW 1/4 of said Section 35, a distance of 1104.12 feet; thence 5 89°49'29" W, a distance of 30.00 feet to a point on the West line of the NW 1/4 NW 1/4 of said Section 35; thence N 00°10'31" W, along the West line of the NW 1/4 NW 1/4 of said Section 35, a distance of 1104.18 feet, more or less, to the Point of Beginning.

RIGHT OF WAY

TOWNSHIP RANGE UTE PRINCIPAL MERIDIAN NO.

SQ. FT. SQUARE FEET CENTRAL ANGLE RADIUS

ARC LENGTH CHORD LENGTH CHORD BEARING BLOCK PLAT BOOK BK BOOK

PAGE

The Description(s) contained herein have been derived from subdivision plats and deed descriptions as they appear in the office of the Mesa County Clerk and Recorder. This plat does not constitute a legal survey, and is not intended to be used as a means for establishing or verifying property boundary lines.

PETER T. KRICK, PLS No. 32824 Professional Land Surveyor for the City of Grand Junction

EFFECTIVE DATE June 7th, 2015

THIS IS NOT A BOUNDARY SURVEY

DATE: May 7th, 2015

Notice: According to Colorado law you must commence any legal action based upon any defect in this survey wihin three years after you first discover such defect. In no event may any action based upon any defect in this survey be commenced more than ten years from the date of the certification shown hereon.

***(ENTIRE ANNEXATION LIES WITHIN PUBLIC RIGHT OF WAY)

1,134.12 FT.

33,124***

0.760

ANNEXATION PERIMETER

CONTIGUOUS PERIMETER

AREA IN SQUARE FEET

AREA IN ACRES

DRAWN BY P.T.K. DATE 08-29-2014 _____ DATE DESIGNED BY CHECKED BY P.T.K. DATE




PUBLIC WORKS AND UTILITIES ENGINEERING DIVISION SURVEY DEPARTMENT

SKUNK HOLLOW ANNEXATION

SKUNK HOLLOW ANNEXATION

SITUATE IN THE NW 1/4 NW 1/4 OF SECTION 35, TOWNSHIP 1 NORTH, RANGE 1 WEST UTE PRINCIPAL MERIDIAN

COUNTY OF MESA, STATE OF COLORADO SHEET 1 OF 1




1 inch = 100 ft.

LINEAL UNITS USED HEREIN = U.S. SURVEY FOOT, AS ESTABLISHED

SCALE

1" = 100'



LOCATION MAP: NOT-TO-SCALE

DESCRIPTION

A certain parcel of land lying in the Northwest Quarter of the Northwest Quarter (NW 1/4 NW 1/4) of Section 35, Township 1 North, Range 1 West of the Ute Principal Meridian, County of Mesa, State of Colorado and being more particularly described as follows:

BEGINNING at the Northwest corner of the NW 1/4 NW 1/4 of Section 35. Township 1 North, Range 1 West of the Ute Principal Meridian and assuming the North line of the NW 1/4 NW 1/4 of said Section 35 bears N 89°55'47" E with all other bearings contained herein being relative thereto; thence from said Point of Beginning, N 89°55'47" E along the North line of the NW 1/4 NW 1/4 of said Section 35, a distance of 30.00 feet; thence 5 00°10'31" E, along the West line of Skunk Hollow Minor Subdivision, as same is recorded in Plat Book 15, Page 22, Public Records of Mesa County, Colorado, said line being 30.00 feet East of and parallel with, the West line of the NW 1/4 NW 1/4 of said Section 35, a distance of 1104.12 feet; thence 5 89°49'29" W, a distance of 30.00 feet to a point on the West line of the NW 1/4 NW 1/4 of said Section 35; thence N 00°10'31" W, along the West line of the NW 1/4 NW 1/4 of said Section 35, a distance of 1104.18 feet, more or less, to the Point of Beginning.

RIGHT OF WAY

TOWNSHIP RANGE UTE PRINCIPAL MERIDIAN NO.

SQ. FT. SQUARE FEET CENTRAL ANGLE RADIUS

ARC LENGTH CHORD LENGTH CHORD BEARING BLOCK PLAT BOOK BK BOOK

PAGE

The Description(s) contained herein have been derived from subdivision plats and deed descriptions as they appear in the office of the Mesa County Clerk and Recorder. This plat does not constitute a legal survey, and is not intended to be used as a means for establishing or verifying property boundary lines.

PETER T. KRICK, PLS No. 32824 Professional Land Surveyor for the City of Grand Junction

EFFECTIVE DATE June 7th, 2015

THIS IS NOT A BOUNDARY SURVEY

DATE: May 7th, 2015

Notice: According to Colorado law you must commence any legal action based upon any defect in this survey wihin three years after you first discover such defect. In no event may any action based upon any defect in this survey be commenced more than ten years from the date of the certification shown hereon.

***(ENTIRE ANNEXATION LIES WITHIN PUBLIC RIGHT OF WAY)

1,134.12 FT.

33,124***

0.760

ANNEXATION PERIMETER

CONTIGUOUS PERIMETER

AREA IN SQUARE FEET

AREA IN ACRES

DRAWN BY P.T.K. DATE 08-29-2014 _____ DATE DESIGNED BY CHECKED BY P.T.K. DATE



PUBLIC WORKS AND UTILITIES ENGINEERING DIVISION SURVEY DEPARTMENT

SKUNK HOLLOW ANNEXATION