OAHP1403 Rev. 9/98

COLORADO CULTURAL RESOURCE SURVEY

Architectural Inventory Form

Official eligibility determination (OAHP use only)

- Date ______Initials ______ _____ Determined Eligible- NR _____ Determined Not Eligible- NR
- Determined Eligible- SR
- Determined Not Eligible- SR Need Data
- Contributes to eligible NR District
 - Noncontributing to eligible NR District

I. Identification

1. Resource number: 5ME.14809 2. Temporary resource number: 1380.TWT 3. County: Mesa 4. City: _____ Grand Junction Historic building name: n/a Current building name: _____ n/a 7. Building address: 1380 N. 20th Street 8. Owner name and address: Edward E Gallagher 1380 N 20th St Grand Junction, CO 81501-6530

II. Geographic Information

9. P.M. Ute Principal Meridian Township 1 South Range 1 West SE 1/4 of NW 1/4 of SW 1/4 of SE 1/4 of section 12

10. UTM reference

- Zone <u>1 2; 7 1 2 6 4 8 mE 4 3 2 8 5 2 0 mN</u>
- 11. USGS quad name: Grand Junction Quadrangle
- Year:
 1962_rev.1973
 Map scale:
 7.5'_X
 15'_____Attach photo copy of appropriate map section.

 12. Lot(s):
 1
 Block:
 4

Addition: Arcadia Village Year of Addition: 1947

13. Boundary Description and Justification: Legal description of the site is: N 55ft Of Lot 1 Blk 4 Arcadia Village Refile

Assessors Office Parcel ID # 2945-124-17-001

This description was chosen as the most specific and customary description of the site.

III. Architectural Description

- 14. Building plan (footprint, shape): <u>Rectangular Plan</u>
- 15. Dimensions in feet: Length 23' x Width 32'
- 16. Number of stories: 1
- 17. Primary external wall material(s) (enter no more than two): Brick, Aluminum

18. Roof configuration: (enter no more than one): Side Gabled Roof

- 19. Primary external roof material (enter no more than one): Asphalt Roof
- 20. Special features (enter all that apply): none

Resource Number: 5ME.14809 Temporary Resource Number: 1380.TWT

Architectural Inventory Form (page 2 of 4)

- 21. General architectural description: <u>This is a simple rectangular wood frame house with a</u> moderately pitched side gable roof. The ridge runs north/south and the principal façade faces west. The roof has a minimal overhang on the gable ends, but a longer overhang on the front eave. The entry door is located on the north end with a couple concrete steps up to the door. A large window group is located to the right of the door with two over three fixed and awning units. A single horizontally proportioned window is located further along the façade. The window heads align and are just below the level of the overhang soffit. The gable ends have a pair of small horizontally proportioned windows in the field of horizontal siding. The main façade is brick veneer which extends off the south end about 3' long and 4' tall.
- 22. Architectural style/building type: Ranch Type
- 23. Landscaping or special setting features: <u>The house sits on a almost the full width of a long</u> <u>narrow lot with a number of trees and shrubs, otherwise the yard is predominantly lawn.</u>
- 24. Associated buildings, features, or objects: none seen

IV. Architectural History

- 25. Date of Construction: Estimate: 1954
 Actual:

 Source of information:
 Mesa County Assessors Office

 26. Architect:
 unknown
- Source of information:
- 27. Builder/Contractor: _____unknown _____ Source of information: _____
- 28. Original owner: <u>Charles J. Miller</u> Source of information: <u>1955 Polk Directory</u>
- 29. Construction history (include description and dates of major additions, alterations, or demolitions): Possible window replacement, dates unknown.
- 30. Original location X Moved Date of move(s): _____

V. Historical Associations

- 31. Original use(s): _____ Domestic, Single Dwelling
- 32. Intermediate use(s):
- 33. Current use(s): _____ Domestic, Single Dwelling
- 34. Site type(s): ______ Residential_Neighborhood
- 35. Historical background: <u>The owner was Charles J. Miller, who appears in the Polk</u> Directories of 1955, 56 and 57. It is part of Arcadia Village, composed of several small tracts of land in 1947. The sites were owned by A. E. Borschell, Robert M. Porter and

Architectural Inventory Form (page 3 of 4)

Miles M. Kane for the largest portion, Ray Files and Martha Files for a second tract, Clyde R. Kipp and Olive Kipp for the third tract.

36. Sources of information: <u>Mesa County Assessors Office; Museum of Western Colorado</u> <u>Archives; Polk Directories 1955, 1956 and 1957</u>

VI. Significance

- 37. Local landmark designation: Yes ____ No _X Date of designation: _____ Designating authority: _____
- 38. Applicable National Register Criteria:
 - X_A. Associated with events that have made a significant contribution to the broad pattern of our history;
 - B. Associated with the lives of persons significant in our past;
 - X C. Embodies the distinctive characteristics of a type, period, or method of construction, or represents the work of a master, or that possess high artistic values, or represents a significant and distinguishable entity whose components may lack individual distinction; or
 - D. Has yielded, or may be likely to yield, information important in history or prehistory.
 - ____Qualifies under Criteria Considerations A through G (see Manual)
 - ____Does not meet any of the above National Register criteria
- 39. Area(s) of significance: Architecture, Community Development and Planning
- 40. Period of significance: 1954; 1943 to 1957 Uranium Boom
- 41. Level of significance: National ____ State ____ Local __X__
- 42. Statement of significance: <u>The development in this area is a direct result of the nation's involvement in WWII and the drive for the development of nuclear weapons. The discovery of significant sources of Uranium in the region initiated development in Grand. Junction that supported both the mining of the materials and the administration of programs related to the development of weapons. The building types, materials and neighborhood layout are all indicative of the national trends which were driven by the proliferation of the automobile and the enormous demand for single family homes.</u> House designs departed from the romantic and revival styles that were prevalent in the earlier part of the 20th century and took on a California inspired design that was characterized by simple horizontally proportioned forms. Houses were typically mass produced on previously undeveloped tracts of land at the periphery of earlier development. These groups of houses were typically based on one or two plan types with a limited number of roof and exterior finish variations, further reinforcing the characteristics of mass production.

Resource Number: _		5ME.14809
Temporary Resourc	e Number:	1380.TWT

Architectural Inventory Form (page 4 of 4)

43. Assessment of historic physical integrity related to significance: <u>The house appears</u> <u>generally intact.</u>

VII. National Register Eligibility Assessment

44. National Register eligibility field assessment:

Eligible ____ Not Eligible X Need Data _____ 45. Is there National Register district potential? Yes No X Discuss:

If there is National Register district potential, is this building:	Contributing
	Noncontributing
46. If the building is in existing National Register district, is it:	Contributing

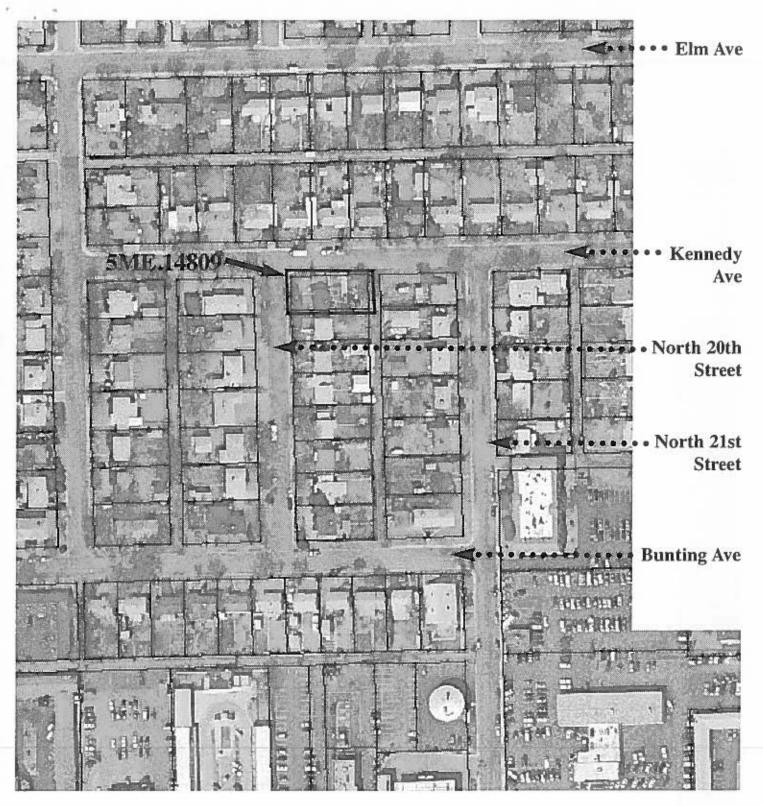
Noncontributing

VIII. Recording Information


- 47. Photograph numbers: Roll # 2 Frame # 16 Negatives filed at: City of Grand Junction Planning Dept.
- 48. Report title: Grand Junction Phase 3 Survey 49. Date(s): March 2005
- 50. Recorder(s): Suzannah Reid, Patrick Duffield and Lydia Herron
- 51. Organization: Reid Architects, Inc.
- 52. Address: PO Box 1303 Aspen, Colorado 81612
- 53. Phone number(s): 970 920 9225

NOTE: Please attach a sketch map, a photocopy of the USGS quad. map indicating resource location, and photographs.

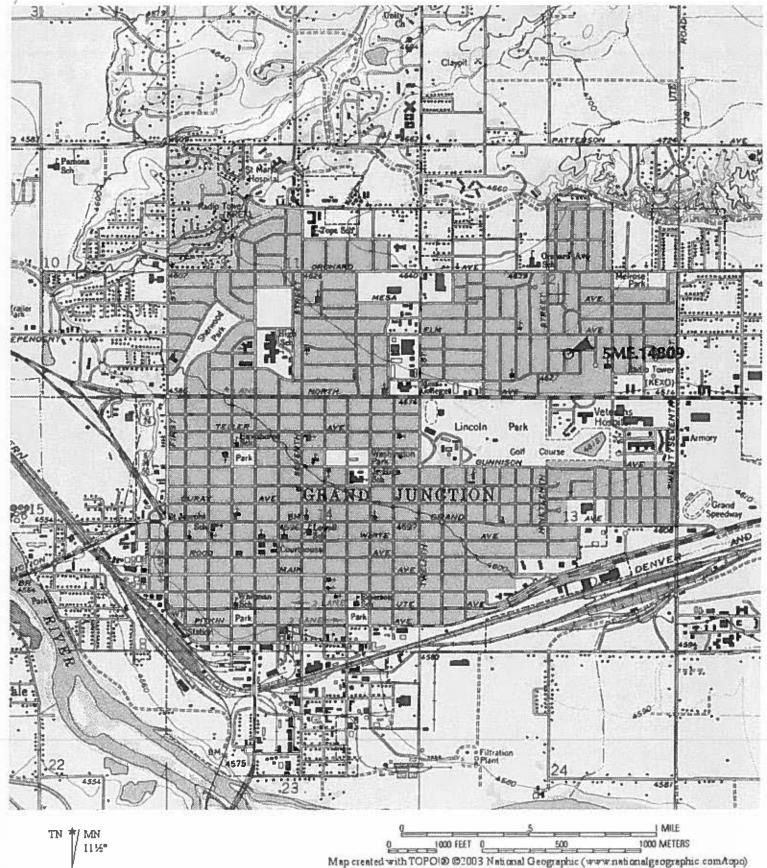
Colorado Historical Society - Office of Archaeology & Historic Preservation 1300 Broadway, Denver, CO 80203 (303) 866-3395



1380 N. 20th Street



City of Grand Junction • Phase Three Survey 2004



Mah cicaten aun ion pus arren a colligitar (a a auna angleoficiane count

GRAND JUNCTION, COLORADO

Phase Three Historic Survey 2004



1380 N. 20th Street 5ME.14809 Roll # 2 Frame # 16 Looking northeast Grand Junction, Mesa County, CO WHF BA010A1X0N NNN 0 5652 002915 54731 share 017