FNB83REV

TYPE OF RECORD: PERMANENT CATEGORY OF RECORD: REVOCABLE PERMIT NAME OF PETITIONER/GRANTOR: FIRST NATIONAL BANK IN GRAND JUNCTION LOCATION: NO ADDRESS (NOW APPEARS AS LOTS 11, 12, 13, 14, 15, 16, 17, 18, 19, 20, 21 & 22 OF BLOCK 80 2945-143-03-009 PARCEL #: PUBLIC WORKS CITY DEPARTMENT: YEAR: 1983 NONE EXPIRATION DATE: NONE DESTRUCTION DATE:

REVOCABLE PERMIT

WHEREAS, First National Bank in Grand Junction has petitioned the City Council of the City of Grand Junction, Colorado, for a Revocable Permit to permit the encroachment in the right of way for tree grates, traffic bollards, seating bollards and planters as shown on the Architectural Site Plans attached hereto, said items to be located south of Lots 17 through 22 in Block 80; east of Lots 16 and 17 in Block 80, and south of Block 81, all in the City of Grand Junction; and

WHEREAS, the City Council is of the opinion that such action would not be detrimental to the inhabitants thereof at this time and has directed the City Manager to issue a permit for such use;

NOW, THEREFORE, IN ACCORDANCE WITH THE ACTION OF THE CITY COUNCIL OF THE CITY OF GRAND JUNCTION, COLORADO:

There is hereby granted to First National Bank in Grand Junction a Revocable Permit to allow encroachment in the right of way for tree grates, traffic bollards, seating bollards and planters as shown on the Architectural Site Plans attached hereto to be located south of Lots 17 through 22 in Block 80, east of Lots 16 and 17 in Block 80 and south of Block 81, all in the City of Grand Junction; provided, however, that said permit may be revoked by the City Council at its pleasure at any time; provided, further that the above-named petitioner shall agree to indemnify the City and hold it harmless from any and all claims, damages, actions, costs and expenses of every kind in any manner arising out of, or resulting from the permitted use; and further provided that said petitioner shall agree that upon the revocation of such permit, it will, at its own expense, remove said encroachment and restore the right-of-way to its original condition.

DATED this 25 day of July, 1983.

Attest:

- Aurusa J. Martinez City Clerk, Deputy

James E. Wysocki, City Manage

AGREEMENT

FIRST NATIONAL BANK IN GRAND JUNCTION, for itself, its successors and assigns, does hereby agree that it will abide by the conditions contained in the foregoing permit and that it will indemnify the City of Grand Junction and hold it harmless from all claims as recited in said permit, and further, on revocation of the permit, it agrees to remove said encroachment and restore the right-of-way to its original condition, all at its own expense.

DATED at Grand Junction, Colorado, this 29 th day of July, 1983.

FIRST NATIONAL BANK IN GRAND JUNCTION

By: RH umby, Pres.

STATE OF COLORADO)) ss: COUNTY OF MESA)

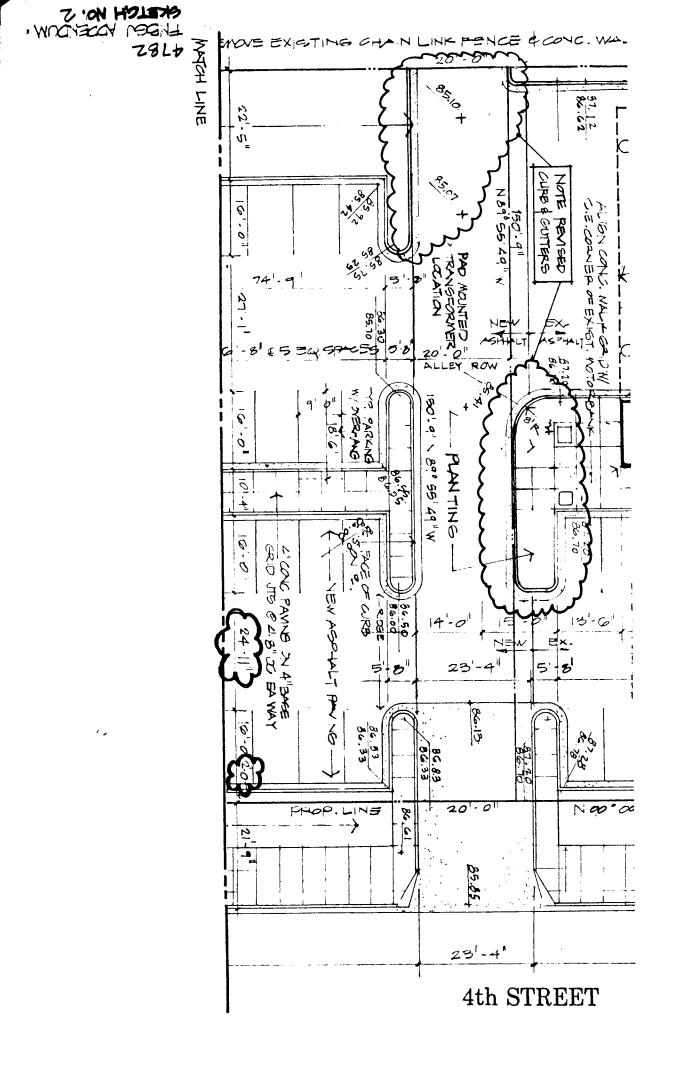
The foregoing Agreement was acknowledged before me on this <u>3946</u> day of July, 1983, by <u>A. Chainder President</u>, of the First National Bank in Grand Junction, the petitioner herein.

My Commission expires: 1034

Witness my hand and official seal.

Notary Public

Address: FIRST NATIONAL BAN" P.O. Box 603 Grand Junction, Colorado 9:50.



DEDUCTIVE ALTERNATES

GENERAL NOTES

DEDUCTIVE ALTERNATES C&D APPLY ANLY TO WORK PESCRIBED ON SP.2 # LSP.2

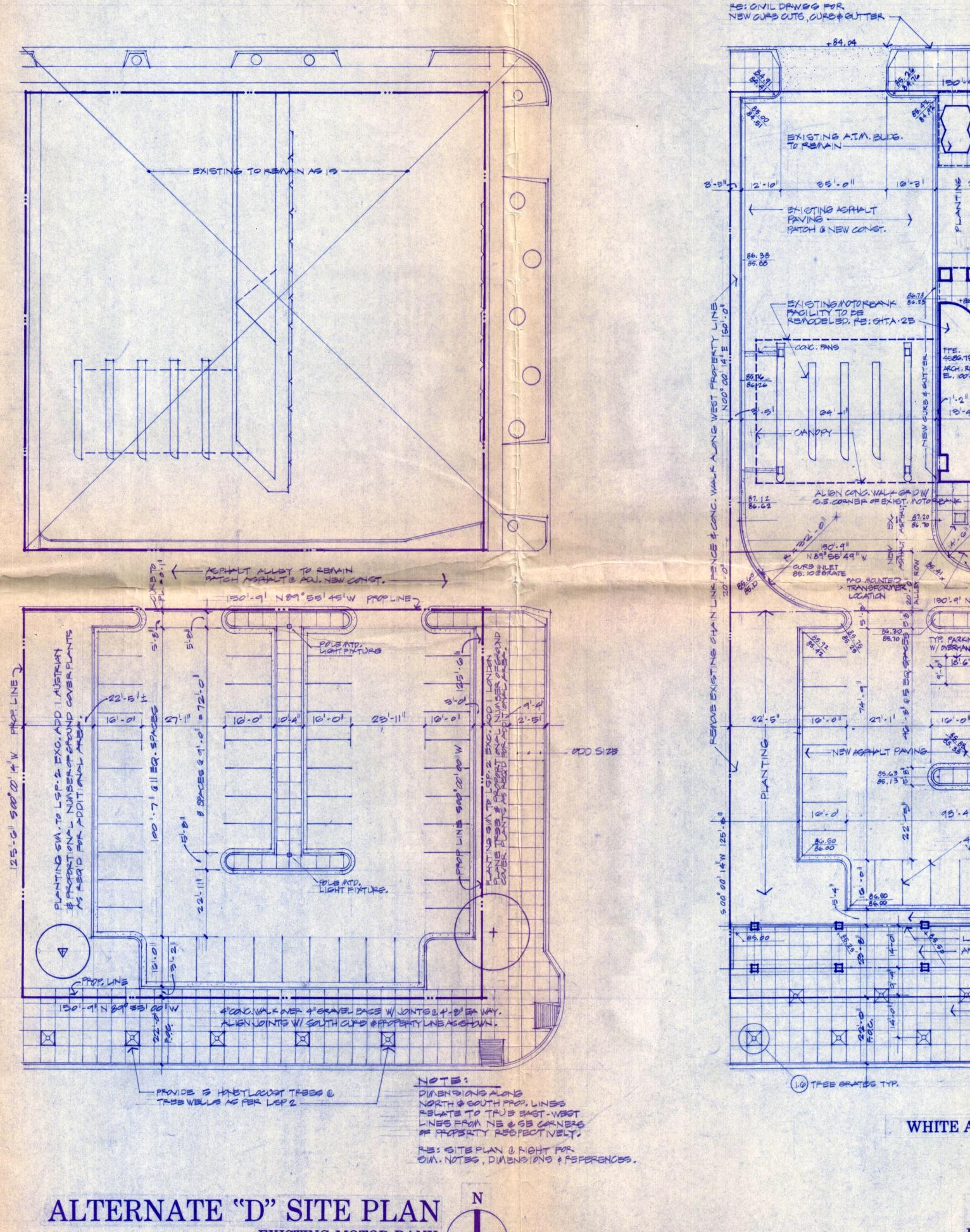
ALTERNATE C

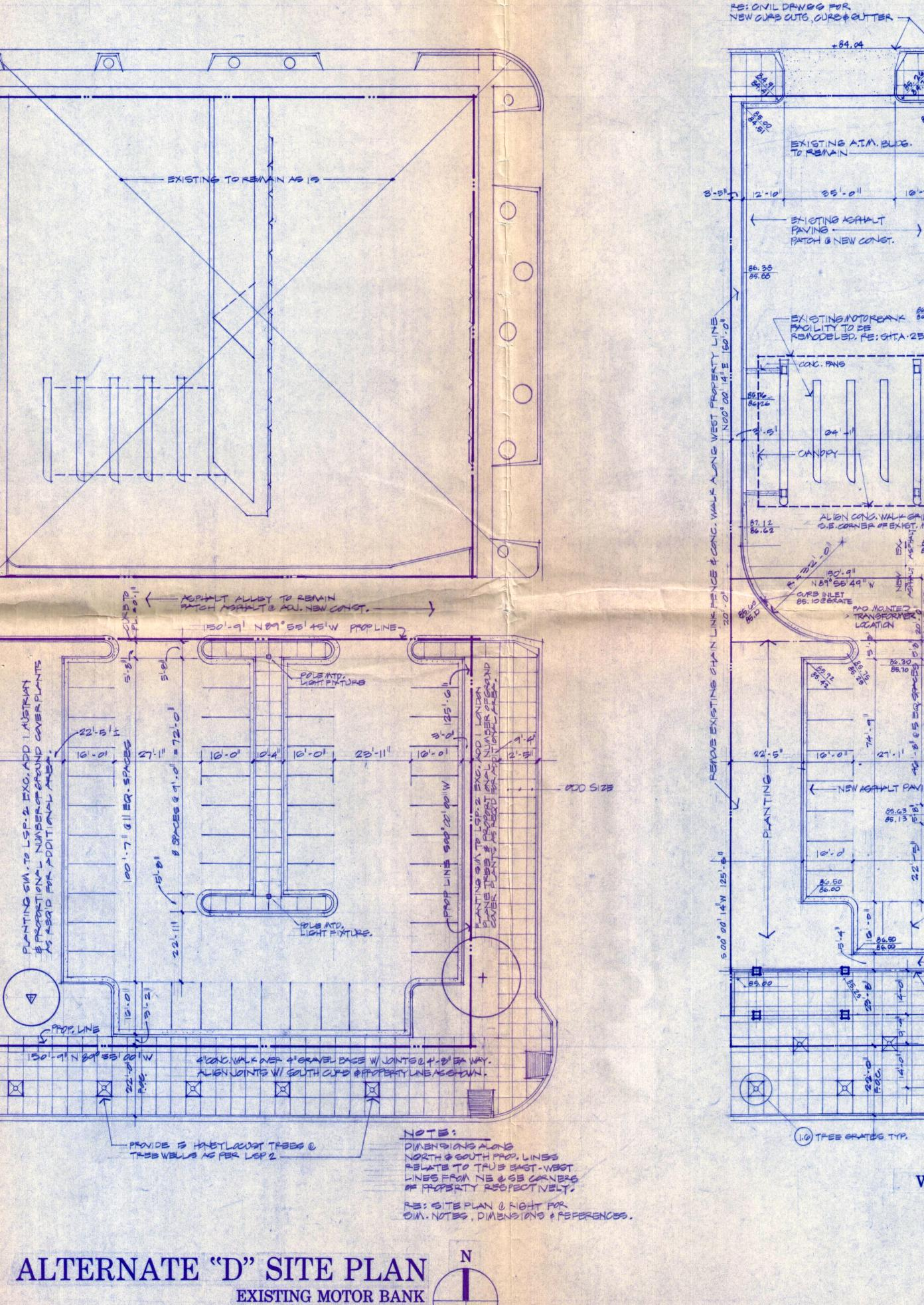
ALTERNATE C RELATES TO "SITE PLAN - EXISTING NOTORBANK" THIS SHT & RIGHT ALL APOHITECTUPAL, ELECTRICAL, LANDSCAPING & OTHER ELEMENTS OF THIS SITE NOT GPECIFICALLY DELETED UNDER THIS DEDUCTIVE ALTERNATE ARE TO REMAIN .

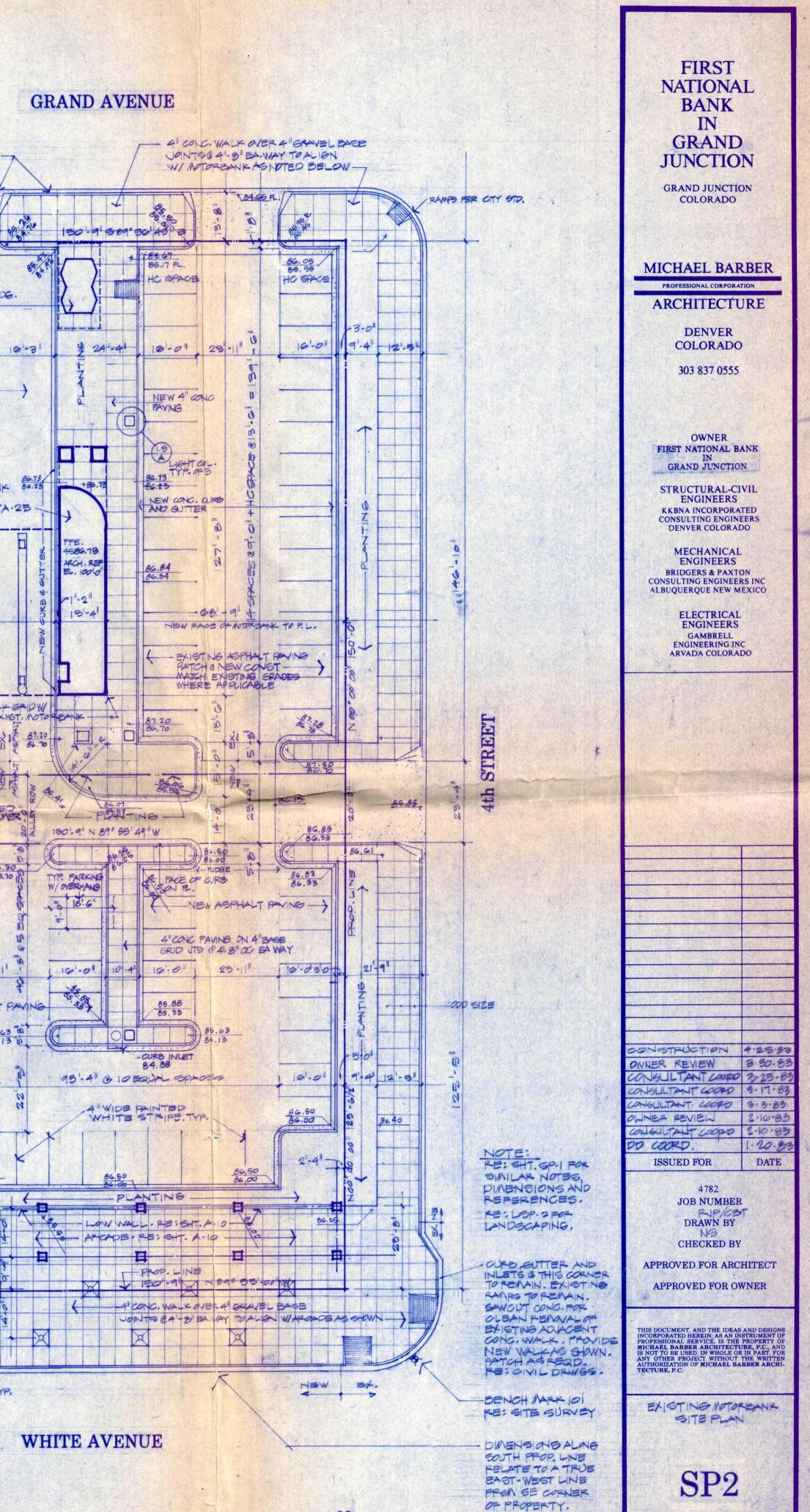
- DELETE ENTIRE CONC. ARCADE & IT'S INTEGRAL LIGHTING. 2. DELETE 2'-6" HIGH CANC. WALL ALONG THE CONC. ARCADE.
- 3. DELETE ALL 3 CONC. LIGHT COLUMNS. SUBSTITUTE & SAME LOCATIONS TYPE 'NN " POLE ATD. LIGHT FIXTURE. RE: ELECT.

ALTERNATE D

DELETE ALL PENDEL WORK TO EXISTING NOTORBANK & ITS SITE NORTH OF ALLEY. DELETE ALL WORK CALLEY AND SITE TO SOUTH ASSHOWN IN ISITE PLAN . EXISTING MOTORBANK & SUBSTITUTE WORK AS SHOWN IN "ALTERNATE "D" GITE PLAN - EXISTING / OTOP BANK! LIGHTS SHOWN & PAPKING APE TYPE "NN" POLE ATD. LIGHT FIXTURE, RE: ELECT.







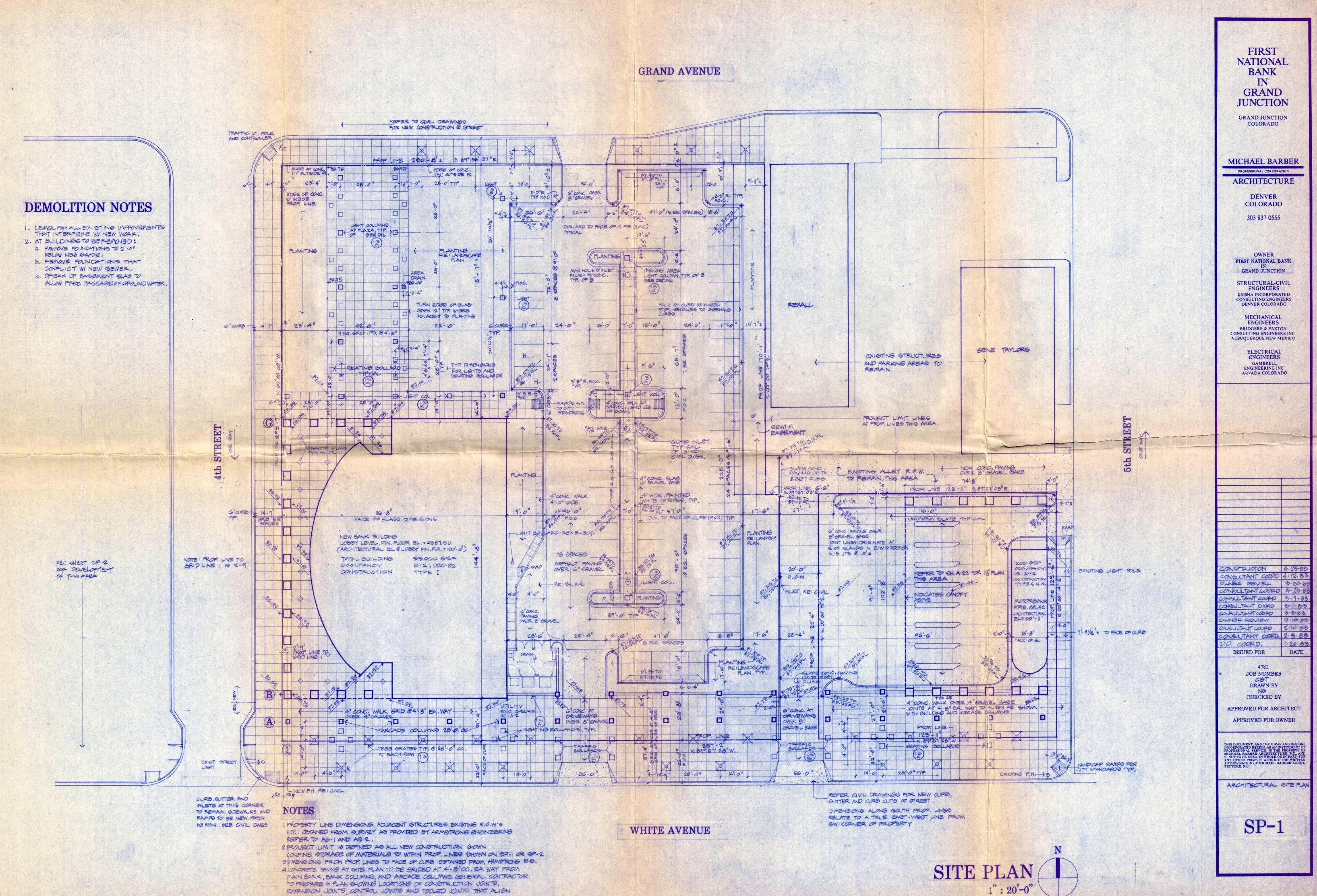
BENCH MARK 102 RE: SITE SUPVEY

1": 20'- 0"



REFER OP-I AND OPECO

FOR DEMOLITION NOTES



WITH 4.8" GRID AS SHOWN, FOR ARCHITECTS REVIEW.