COLORADO HISTORICAL SOCIETY Office of Archaeology and Historic Preservation 1300 Broadway Denver, Colorado 80203

HISTORIC BUILDING INVENTORY RECORD

project name: Grand Junction Downtown Survey city: Grand Junction county: Mesa state ID no. 5ME 7177 temporary no. current building name: Hardy Rooms 628 Colorado, Grand Junction, CO 81501 address: Grand Junction Downtown Development Authority owner: 115 N. 5th Street, Grand Junction 81501-2667 township: 1S range: 1W section: 14, SE 1/4 SW 1/4 historic name: Hardy Rooms USGS guad name: Grand Junction, CO N3900-W10830 1962 X 7.5' 15' district name: block: 116 lot(s) 25, 26 addition: City yr. of addition film roll by: Marty Alexandroff no. negative nos. 6941-29, 6835-17 location of negatives: City of Grand Junction date of construction: _______estimate 1900 actual source: 1981 Historic Survey of City use: boarding house present boarding house historic excellent ____ good ____fair condition: X_deteriorating extent of alterations: X minor _____moderate ____major describe: Additions to rear style: Venacular Wood Frame Residence stories: 2

<u>X</u>original moved date(s) of move:

materials: Wood frame

square footage: 4687

National Register Eligibility: Individual: <u>X</u> yes no Contributing to district: <u>X</u> yes no

local landmark designation: _______name ____date
associated buildings? X yes type: detached wood frame garage
if inventoried, list ID nos.

architectural description: Two-story, Venacular wood frame house with asphalt shingled hip roof and brick chimney on roof ridge. One-over-one double hung, wood sashed windows are on upper level. Second level has centered porch with gable roof and balustrade. Porch on first level has hip roof of asphalt shingles and balustrade and railings. Additions in rear are wood frame with intersecting gable roof and chimney on roof ridge. Large trees and some shrubbery are on the property.

architect: unknown source:

original owner: unknown source:

builder/contractor: unknown
source:

theme(s): Plateau Country/commerical

construction history: (description, names, dates, etc. relating to major additions or alterations to original structure) Additions to rear--dates unknown

historic background (discuss important persons and events associated with this structure) This structure is located within the original platted area of Grand Junction and is representative of the early 1900 town building. This section of Colorado Avenue had several boarding houses in the early years.

architectu	cal s	signif	fica	and	ce:	historic significance:
 represents	the	work	of	а	master	associated with
						significant persons

posses	ses high	artistic	values
--------	----------	----------	--------

X associated with significant events or patterns X contributes to an

historic district

<u>X</u> represents a type, period or <u>X</u> method of construction

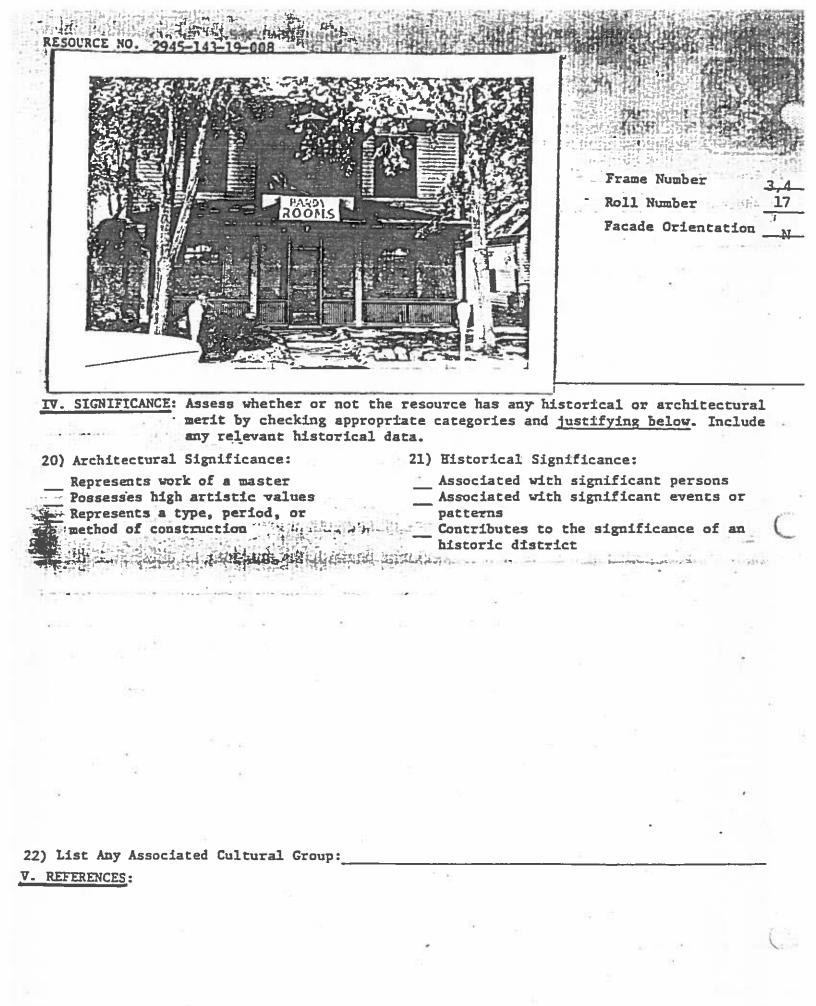
statement of significance:

Contributing. This building could be restored. This structure is located within theoriginal platted area of Grand Junction and is representative of the early 1900 town building. This section of Colorado Avenue had several boarding houses in the early years. This is one of few remaining as an example of that era.

references (be specific) 1981 Historic Survey of City Mesa County Assessor's Records



COLORADO CULT	CURAL RESOURCE SURVEY 'OSAC/DHP 2945-143-19-008 -1300 Broadway, Denver,	СО	80203
	ARCHITECTURAL/HISTORICAL COMPONENT FORM	1425	-
	IMPORTANT: USE IN CONJUNCTION WITH THE GREEN INVENTORY RECORD FORM FOR FOR RECORDING HISTORIC STRUCTURES AND DISTRICTS. USE SEPARATELY FOR RECORDING STRUCTURES LOCATED WITHIN DISTRICT BOUNDARIES.		
1) Resource	No 2) Temp No 3) Name_ Hardy Rooms	•	
4) Address	628 Colorado 5) District Name Downtown		ę.
I. INTEGRIT	Y: 6) Condition: Good Fair x Deteriorated		•
7) Original 1	Use <u>Hotel/Boarding House</u> 8] Present Use <u>Boarding House</u>		
9) Original S	Site X Moved Date(s) of Move:	s. S	
10) Unaltered	Altered Explain: Borch Screened , Accessory Bldg in alley		9 ¹³
ANI 193 KM			
II. DESCRIPT	TION: 11) Building Materials Wood frame (grooved sides 3 5)		
12) Constructi	ion Date 1900 13) Architect/Builder	- 61	
14) Architectu	aral Style(s) <u>2-story boxy</u>		
	atures/Surroundings: From hsitory of town, this area was always boarding is possibly what is left of earliest ones; looks original	DG	
	rcial W, E, Residential (Broading House)		
16) Archaeolog	gical Potential: Yes No Unknown Explain:		
III. CULTURAL	ACTIVITIES: Key the resource type (ie: house, barn, shed, school, church to the cultural activity theme and sub-theme category associated with it.	ch,e ciat	ed:
17) THEME	large 2 stout (france (sided) with	5	
18) SUB-THEME	hip? near itsweed heat alling	d.	ws)
19) TYPES	on upper level	1	
S 1 =	daor Legola Centro and	<u>J. A.</u>	<u>, y y</u>
91	. Ward whereasd pe	ul	Qi,
С	there willing cheproof parch one la	we	N
.9	an side) of a	·



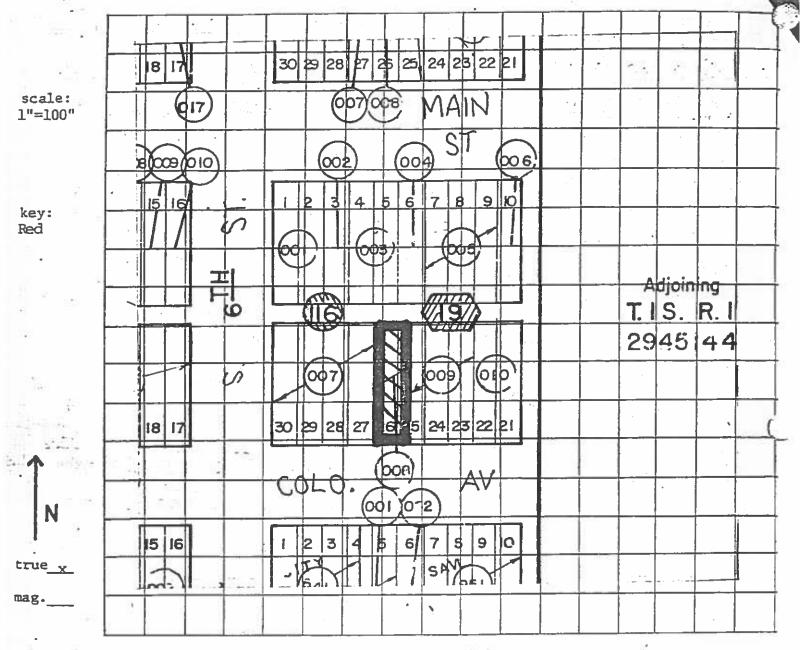
3-31-81

		1	
COLORADO CULTURA	L RESOURCE SURVEY	OSAC/DHP; 1300 Broad	dway, Denver, CO 80203
			NOT FOR FIELD USE
	RESOURCE PLUS EITHER AN HISTORICAL/ARCHITECTURA	ARCHAEOLOGICAL OR L COMPONENT FORM.	DET. ELIG. DET. NOT ELIG. NOMINATED LISTED, DATE
	N: 1)Resource No.2945-14	<u>3-19-008</u> 2)Temp. No	
3)Resource Name_H	lardy Rooms	4)Project Name Histo	ric Survey of City
5)Category: Arch.	Site_, Hist./Archit. S	tructure_x, Hist./Archit.	District
)In a District:yes_no		
	1 3 .	<u>, NE <u></u>tof <u>NE</u> tof</u>	SE k of SWr of
	M. Ute (8)	Photo-	Rev. 1973
9)USGS QUAD Grand	Jct., Co. N3900 - W108	330;7.5 <u>x</u> 15_;Date1	962 Attach photocepy
		ner maps Location: Asse	
11)Dimensions 37	.5 ft anX 125 ft # 12)	AT 4,687.5ft \$4/4/	4,560 .
13)UTM Reference:	(One UTM centered on res	source may be given for re	source under 10 acres
	mE; 4326710 mN. B		mN.
	mE; mN. D		mN. (Ref. #
	Minister and a state of the sta		
14/Address 020 CD	LOL BOO SHALL SHALL SHALL S	Lot 26 Block	116 Addition City
III. MANAGEMENT	ATA: 15)Field Assessment	: EligibleNot Eligible	Need Data
16)Owner/Address 1	Hazél S. Jensen 322 Lori	Dr. Grand Junction, Cold	o. 81501
	nt: County_State_Federa		
and see the second second	elightmoderateheav	수가 있는 것에서 있는 것이 있다.	<u>25</u>
	emoderateneavy	/total;Explain	• • • • • • •
			1996 - 199 1 99 - 1993
19)Threats to Reso	urce:Water Erosion Wind	Erosion Animal Activity	NeglectVandalism
Recreation Constr	uction ;Comments	3. ()+ (4 , m ()) () () ()	
F0.22 P			
20)Management Recon	mendations	10 D.V.W. 17	
	State/Fed. Permit Nos		
22)Photo Nos.		,on file at	
23)Report Title			U U
24)Recorder		- 25)Recording D)ate
26)Recorder Affilia	ition	•	
		27)Phone	

Resource No. 2945-143-19-008

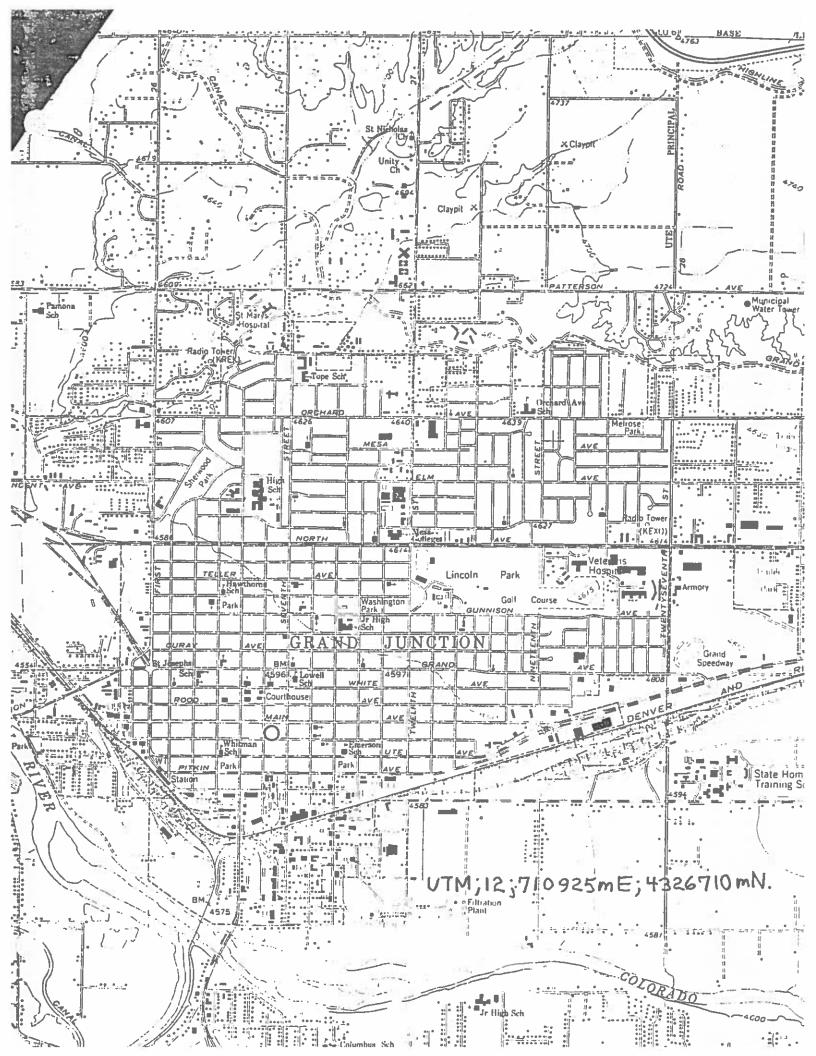
V. SKETCH MAP: Map all features and show the boundaries of the resources. Show all major topographic features, permanent modern features, and vegetation zones as appropria Give names of features, streets and addresses if known. Provide scale, key and direction

Page



28)Location/Access:

29) Boundary Description:



COLORADO CULTURAL RESOURCE SURVEY OSAC/DHP 1300 Breadway, Denver, CO 80203 BIK. WLORADO ARCHITECTURAL/HISTORICAL COMPONENT FORM IMPORTANT: USE IN CONJUNCTION WITH THE GREEN INVENTORY RECORD FORM FOR FOR RECORDING HISTORIC STRUCTURES AND DISTRICTS ... USE SEPARATELY FOR A RECORDING STRUCTURES LOCATED WITHIN DISTRICT BOUNDARIES TEMP NO 255 ALLA RESOURCE NAME RESOURCE NO. Steamonth & RESOURCE ADDRESS OR VICINITY: Hitel Boardel I. INTEGRITY: Cart (2) Present Use 1) Original Usa 3) Original Site Moved Date(s) of Move: 4) Unaltered _____ Altered ____ Explain: Proch Sculate accessing bldg on alle 5) Condition: Good _____ Fair 💯 Deceriorated _____ II. DESCRIPTION: ~ I grooved side Wood the 6) Building Material(s) 7) Date(s) of Construction Architect/Builder 9) Architectural Style(s) 2- Stout nistour 10) Special Features: 11) Surroundings: 10001 orto ou on 12) Archaeological Potential: Tes No Unknown Explain internet: Surrous internet: Surrous U.E 244, 143, 19,008 U.E 244, 143, 19,008 U.E III. THEME: . Surroundergs L3) TREASE 14) SUB THEME manaid - Residentia 5) TYPES Bruden

1	COLORADO CULTURAL RESOURCE SURVEY OSAC/DHP; 1300 Broadway, Denver, CO 80203
	INVENTORY RECORD
~	IMPORTANT: COMPLETE THIS SHEET FOR EACH DET. NOT ELIG.
1	RESOURCE PLUS EITHER AN ARCHAEOLOGICAL OR HISTORICAL/ARCHITECTURAL COMPONENT FORM. LISTED, DATE
	LISTED, DAIS
	I. IDENTIFICATION: 1) Resource No. 2945-143-19-008 2) Temp. No.
	3) Resource Name Hardy Koons 4) Project Name Historic Survey of City
	5)Category: Arch. Site_, Hist./Archit. StructureX, Hist./Archit. District
	6)(For Arch. site)In a District:yesno;Name
	II. LOCATION: 7) Township IS ; Range IW ; NE & of NE & of SE & of SW & of
	Section 14; P.M. Ute . 8) County Mesa
	9) USGS QUALTIN. Jot., C. N3900-W10830 ;7.5×15 ; Date 1962 Attach photocopy
	portion of Quad. Clearly show site. 10) Other maps for: Asn. map # 2945-143
	11) Dimensions 37.5 At 125 At 12) Area 4,687.5 At 13,560 + 43,560 + 0.11) acre
	13)UTM Reference: (One UTM centered on resource may be given for resource under 10 acres
	A.12; 710925 mE; 4326716 mN. B.; mE; mN. (ref * 56
	14) Address 628 Colorado Dv. Lot 26 Block 16 Addition City
	III. MANAGEMENT DATA: 15)Field Assessment: Eligible Not Eligible Need Data
	16) Owner/Address Hayel & Jensen, 322 Loui Dr. An. St. Co. 181501
	17)Gov't Involvement: County_State_Federal_Private_: Agensy
	18)Disturbance:none_light_moderate_heavy_total_;Explain
	19)Threats to Resource:Water ErosionWind ErosionAnimal ActivityNeglectVandalism
1	Recreation Construction ; Comments
	Green reverse:
÷	20) Management Recommendations 2945-143-19-008
-	1"=100'
1	V. REFERENCE: 21)State/Fed. Permit Nos.
	22)Photo Nos, on file atX (true)
2	
2	22) Photo Nos, on file at X (true)