EE \$10.00

(White: Planning)

PERMIT #

(Pink: Code Enforcement)

1245


FENCE PERMIT


GRAND JUNCTION COMMUNITY DEVELOPMENT DEPARTMENT


Property Address: 4365. 7th 54
Property Tax No: 2945-144-43-971
Subdivision:
Property Owner: Health Services Corp Sisters of Charity of
Owner's Telephone: 241-6023 LEAVEN WORK
Owner's Address:
Contractor's Name: JES Fence Co., Inc.
Contractor's Telephone: 242-2773
Contractor's Address: 2886 T-70 Business Loop
Fence Material & Height: 6 Vmy Privacy
Plot plan must show property lines and property dimensions, all easements, all rights-of-way, all structures, all setbacks from property lines, and fence height(s). NOTE: Property line is likely one foot or more behind the sidewalk.
THIS SECTION TO BE COMPLETED BY COMMUNITY DEVELOPMENT DEPARTMENT STAFF
ZONESETBACKS: Front from property line (PL) or
SPECIAL CONDITIONS Must have 51 days from center of ROW, whichever is greater.
SPECIAL CONDITIONS Must have Studies from center of ROW, whichever is greater. 1915 OC 9076 High Swing virible from PL Rear from PL
Fences exceeding six feet in height require a separate permit from the City/County Building Department. A fence constructed on a corner lot that extends past the rear of the house along the side yard or abuts an alley requires approval from the City Engineer (Section 4.1.J of the Grand Junction Zoning and Development Code). The owner/applicant must correctly identify all property lines, easements, and rights-of-way and ensure the fence is located within the property's boundaries. Covenants, conditions, restrictions, easements and/or rights-of-way may restrict or prohibit the placement of fence(s). The owner/applicant is responsible for compliance with covenants, conditions, and restrictions which may apply. Fences built in easements may be subject to removal at the property owner's sole and absolute expense. Any modification of design and/or material as approved in this fence permit must be approved, in writing, by the Community Development Department Director. I hereby acknowledge that I have read this application and the information and plot plan are correct; I agree to comply with any and all codes, ordinances, laws, regulations, or restrictions which apply. I understand that failure to comply shall result in legal action, which may
Applicant's Signature
Community Development's Approval Date 2 20 37
City Engineer's Approval (if required) Date
VALID FOR SIX MONTHS FROM DATE OF ISSUANCE (Section 2.2.E.1.d Grand Junction Zoning & Development Code)

(Yellow: Customer)

City of Grand Junction GIS City Map ©







Slidne gates.
on mund swing
getes allowed.

Monday, February 26, 2007 10:13 AM