Fence Permit

PERMIT #

***#** 15128

FEE	\$1	0.00

Community Development Department 250 North 5th Street Grand Junction, CO 81501 Phone: (970) 244-1430 FAX (970) 236-4031

Property Address: 499 Desert H:11 Ct.
Property Tax No: 2947 - 271 - 33 - 001
Subdivision: Monument biew Ranch
Property Owner: Degnne Adamson
Owner's Telephone: $256 - 893$
Owner's Address: 499 Desert Hillet,
Contractor's Name: JES Sence Co.
Contractor's Telephone: 243-2723
Contractor's Address: 2586 I-70 Business Loop GJ, Co,
Fence Material & Height: Split Rail Cedar 48"

Plot plan must show property lines and property dimensions, all easements, all rights-of-way, all structures, all setbacks from property lines, and fence height(s). NOTE: Property line is likely one foot or more behind the sidewalk.

THIS SECTION TO BE COMPLETED BY COM	NUNITY DEVELOPMENT DEPARTMENT STAFF		
ZONE_R-E	SETBACKS: Front from property line (PL) or		
SPECIAL CONDITIONS	from center of ROW, whichever is greater.		
	Side from PL Rear from PL		

Fences exceeding six feet in height require a separate permit from the City/County Building Department. A fence constructed on a corner lot that extends past the rear of the house along the side yard or abuts an alley requires approval from the City Engineer (Section 4.1.J of the Grand Junction Zoning and Development Code).


The owner/applicant must correctly identify all property lines, easements, and rights-of-way and ensure the fence is located within the property's boundaries. Covenants, conditions, restrictions, easements and/or rights-of-way may restrict or prohibit the placement of fence(s). The owner/applicant is responsible for compliance with covenants, conditions, and restrictions which may apply. Fences built in easements may be subject to removal at the property owner's sole and absolute expense. Any modification of design and/or material as approved in this fence permit must be approved, in writing, by the Community Development Department Director.


I hereby acknowledge that I have read this application and the information and plot plan are correct; I agree to comply with any and all codes, ordinances, laws, regulations, or restrictions which apply. I understand that failure to comply shall result in legal action, which may include but not necessarily be limited to removal of the fence(s) at the owner's cost.


Applicant's Signature Damy Bourdan	Date 10-30-07
Community Development's Approval	Date 10-30-07
City Engineer's Approval (if required)	Date

VALID FOR SIX MONTHS FROM DATE OF ISSUANCE (Section 2.2.E.1.d Grand Junction Zoning & Development Code)

City of Grand Junction GIS City Map ©









Tuesday, October 30, 2007 11:02 AM