



SIGN CLEARANCE

(N)

Community Development Department 250 North 5th Street Grand Junction, CO 81501 (970) 244-1430

Clearance No.	7/7/19	,
Date Submitted	12-15-98	
FEE\$ 25.00	· · ·	
Tax Schedule 2	345-043-08-002	
7000 H 0		,

BUSINESS NAME FISHER LISTREET ADDRESS 2438 F PROPERTY OWNER WAYNE 1 OWNER ADDRESS 1041 24	ROAD LICE TSHER ADD	TRACTOR <u>BUO'S</u> ENSE NO. <u>2980/</u> DRESS <u>/055 U7</u> EPHONE NO. <u>243</u>	69 E	
[] 1. FLUSH WALL [] 2. ROOF 3. FREE-STANDING [] 4. PROJECTING [] 5. OFF-PREMISE	2. ROOF 2 Square Feet per Linear Foot of Building Facade 3. FREE-STANDING 2 Traffic Lanes - 0.75 Square Feet x Street Frontage 4 or more Traffic Lanes - 1.5 Square Feet x Street Frontage 4. PROJECTING 0.5 Square Feet per each Linear Foot of Building Facade			
[] Externally Illuminated	Internally Illuminated [] Non-Illuminated			
(1-4) Street Frontage /66 Li	inear Feet near Feet Feet Clearance to Grade	10 Feet Feet		
Existing Signage/Type:		● FOR C	OFFICE USE ONLY ●	
·	Sq. Ft.	Signage Allowed	on Parcel: As Perathe	
	Sq. Ft.	Building	Sq. Ft.	
	Sq. Ft.	Free-Standing	Sq. Ft.	
Total Existing:	Sq. Ft.	Total Allowe	d: Sq. Ft.	

NOTE: No sign may exceed 300 square feet. A separate sign clearance is required for each sign. Attach a sketch of proposed and existing signage including types, dimensions, lettering, abutting streets, alleys, easements, property lines, and locations. A SEPARATE PERMIT FROM THE BUILDING DEPARTMENT IS REQUIRED.

COMMENTS: THIS IS PART OF A MASTER PLAN (FILE # VAL-1008-188)

Applicant's Signature

Date

Community Development Approval

15-18-2B

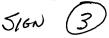
Date

(White: Community Development)

(Canary: Applicant)

(Pink: Building Dept)

(Goldenrod: Code Enforcement)



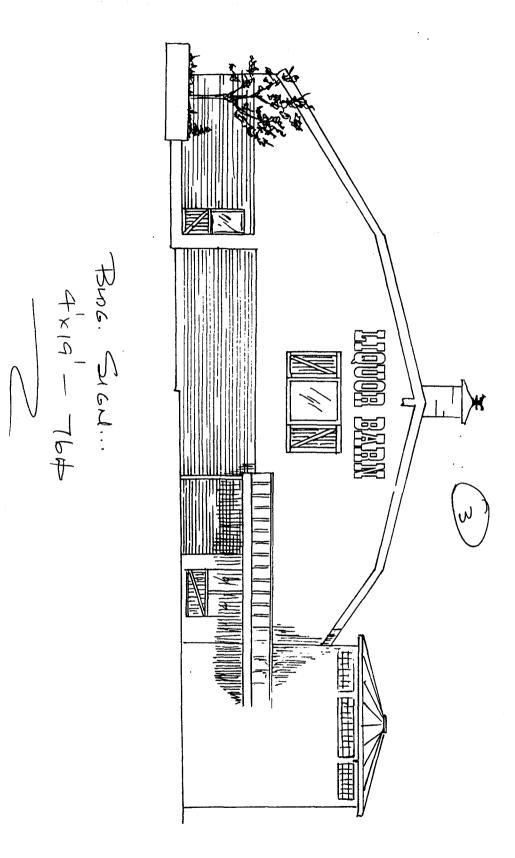


SIGN PERMIT

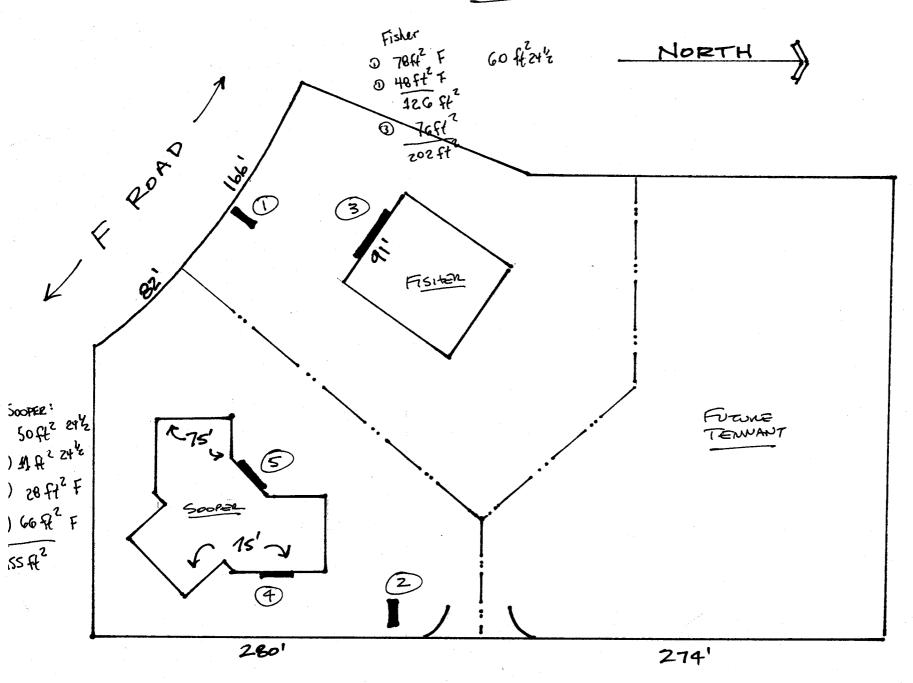
Community Development Department 250 North 5th Street Grand Junction, CO 81501 (970) 244-1430

Permit No.	1/7/9
Date Submitted	12-15-98
FEE \$ 5,00	· · · · · · · · · · · · · · · · · · ·
Tax Schedule 25	945-043-08-002
Zone H.O.	

	· · · · · · · · · · · · · · · · · · ·			
BUSINESS NAME FISHER LIQUE STREET ADDRESS 2438 24 R	OR BARN	CONTRAC		GNS
PROPERTY OWNER WAYNE FISH	HER KA.	ADDRESS		NE.
OWNER ADDRESS 1041 F ROA	D	-	NE NO. 245-7	700
, <u>, , , , , , , , , , , , , , , , , , </u>	quare Feet per Linear	Foot of Bui	ding Facade	
Face Change Only (2.3 & 4): [] 2. ROOF 2 So	quare Feet per Linear	Foot of Rui	ding Facade	
·	raffic Lanes - 0.75 So		- .	
		-	Feet x Street Frontage	
[] 4. PROJECTING 0.5	Square Feet per each	Linear Foot	of Building Facade	
[] Existing Externally or Internally Illumina	ted - No Change in	Electrical Se	rvice [XN	on-Illuminated
(1,2,4) Building Facade 9/ Linear II (1-4) Street Frontage Linear F		ade <u>16</u>	Feet	
Existing Signage/Type:			• FOR OFFICE	USE ONLY ●
FREESTANDUS (SILVO)	252 Sq.	Ft.	Signage Allowed on Parc	el: 15 per vot file
	Sq.	Ft.	Building	Sq. Ft.
	Sq.	Ft.	Free-Standing	Sq. Ft.
Total Existing:	252 Sq.	Ft.	Total Allowed:	Sq. Ft.
COMMENTS: THIS PART OF	A MASTER	e Pessa	/ (FILE# VAR -	1998-188)
NOTE: No sign may exceed 300 square proposed and existing signage including type and locations	_			
Man / Man	2-15-98 V	MK	+11/	12-18-98
Applicant's Signature	Date Cor	nmunity D	evelopment Approval	Date
(White: Community Development)	(Canary: A	pplicant)	— (Pink	: Code Enforcement)



SITE PLAN



< 29 ½ to →

Sustro	TABLE 1	Applicant's Proposed Sign Package	Total Proposed/(Allowed per Code) (Note 1)	Staff Recommendatic
Fre	Fisher Liquor Barn			
1,40 00°	Freestanding Signs F Road 24 ½ Road	126 ft ² (Figure 2) 40 ft ² (Figure 3)	Freestanding: 166 ft ² /(248 ft ² max. allowed)	Freestanding: TBD
397	Wall Signs	140 ft²	Wall: 140 ft² (180 ft² max. allowed)	Wall: as per Code
	•		Total sign area allowed for property is 248 ft²/306ft² proposed	
	Sooper Credit Union			
10 Bys	Freestanding Signs F Road 24 1/2 Road	66 ft ² (Figure 2) 30 ft ² (Figure 3)	Freestanding: 96 ft ² /(125 ft ² max. allowed F Road; 211 ft ² max. allowed 24 ½ Road)	Freestanding: TBD
0/	• Wall Signs	80 ft²	Wall: 80 ft ² (96 ft ² max. allowed F Road/176 ft ² max. allowed 24 ½ Road)	Wall: as per Code
13/			Total sign area allowed for property: F Road - 125 ft²/106ft² proposed 24 ½ Road - 211ft²/70ft² proposed	
O BANG	Future Development			
(6)	 Freestanding Signs F Road 24 ½ Road 	60 ft ² (Figure 2) 120 ft ² (Figure 4)	Freestanding: 180 ft ² /(206 ft ² max. allowed)	Freestanding: TBD
187	Wall Signs	162 ft ²	Wail: 162 ft² (280 ft² max. allowed)	Wall: as per Code
			Total sign area allowed for property is 280 ft²/342 ft² proposed	

TBD: To be determined by applicant; 100 ft² per frontage allowed for all businesses per staff recommendation NOTE 1: Total sign area may not exceed the *higher* of the freestanding or wall sign allowances