SIGN Permit	Permit No. <u>40 fumut 1190</u> Date Submitted <u>4-26-01</u>
Community Development Department	Fee \$ $25,00$
250 North 5 th Street	Zone I-0
Grand Junction CO 81501 Phone: (970) 244-1430 FAX (970) 256-4031	·
TAX SCHEDULE	
BUSINESS NAME XCEL ENERCY LI	CENSE NO. 2200 323
	DDRESS 950 NORTH AVE
PROPERTY OWNER <u>xcerener</u> TI	ELEPHONE NO. 256-1817
	ONTACT PERSON BR. AN TAP.
[] 1. FLUSH WALL 2 Square Feet per Linear Foot of Building Façade Face change only on items 2, 3 & 4 2 Square Feet per Linear Foot of Building Façade [] 2. ROOF 2 Square Feet per Linear Foot of Building Facade [] 2. ROOF 2 Square Feet per Linear Foot of Building Facade [] 2. ROOF 2 Square Feet per Linear Foot of Building Facade [] 4. PROJECTING 2 Traffic Lanes - 0.75 Square Feet x Street Frontage [] 4. PROJECTING 0.5 Square Feet per each Linear Foot of Building Facade [] Existing Externally or Internally Illuminated – No Change in Electrical Service Image: Non-Illuminated (1 - 4) Area of Proposed Sign:2 Square Feet (1,2,4) Building Façade:240' Linear Feet Linear Feet (1 - 4) Street Frontage:2 Linear Feet (1 - 4) Height to Top of Sign:2 Feet Clearance to Grade:3/2 Feet	
EXISTING SIGNAGE/TYPE:	• FOR OFFICE USE ONLY •
Sq. F	St. Signage Allowed on Parcel:
	100 th
Sq. I	
Sq. H	Ft. Free-Standing 37.3 Sq. Ft.
• • • • • • • • • • • • • • • • • • • •	at the
Total Existing: 7. D Sq. H	Ft. Total Allowed: <u>831</u> Sq. Ft.
COMMENTS: REPLACING EXISTING MONUMENT SIGN PANEL	

NOTE: No sign may exceed 300 square feet. A separate sign permit is required for each sign. Attach a sketch, to scale, of proposed and existing signage including types, dimensions and lettering. Attach a plot plan, to scale, showing: abutting streets, alleys, easements, driveways, encroachments, property lines, distances from existing buildings to proposed signs and required setbacks. Roof signs shall be manufactured such that no guy wires, braces or supports shall be visible.

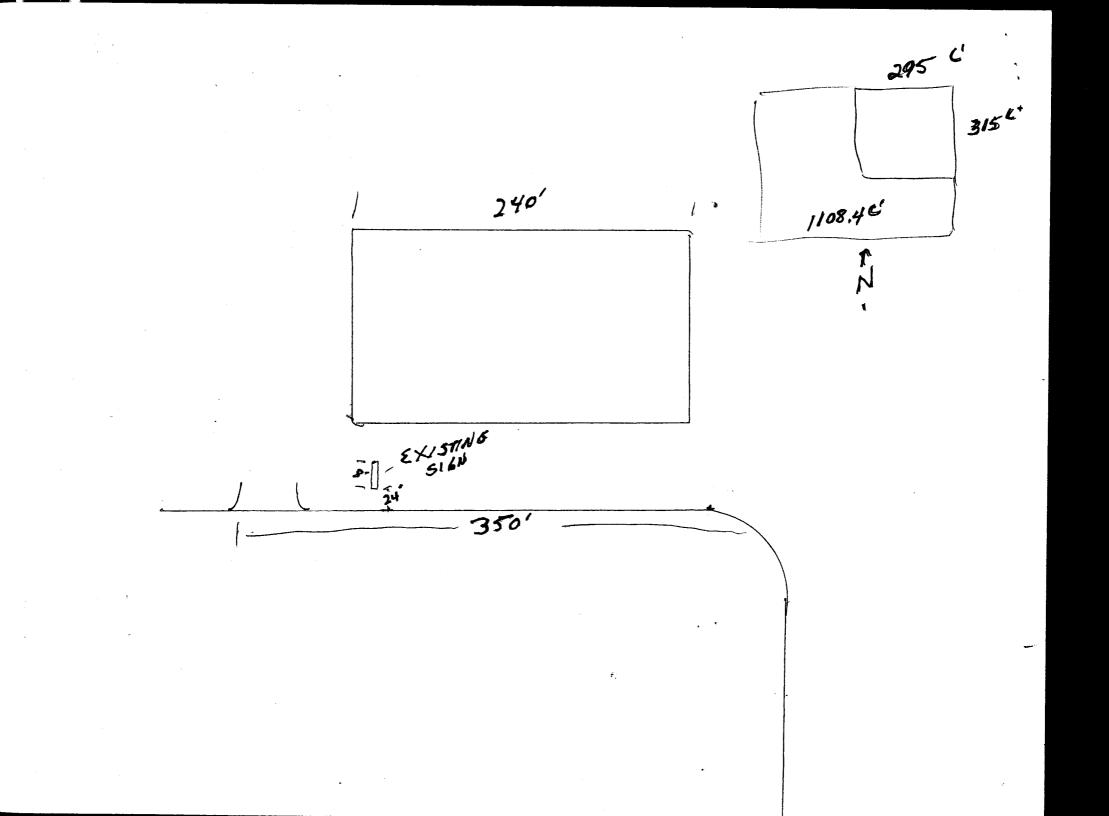
I hereby attest that the information on this form and the attached sketches are true and accurate.

Applicant's Signa Date **Community Development Approval** Date


(White: Community Development)

(Canary: Applicant)

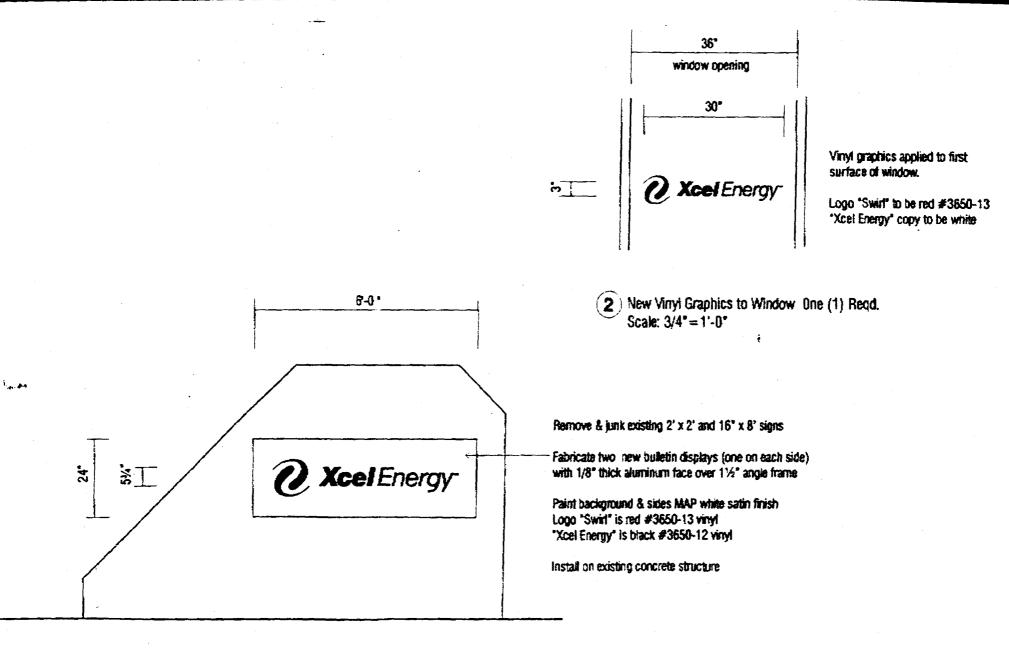
(Pink: Code Enforcement)



City of Grand Junction GIS Map



FEET



(1) New Signs to Existing Concrete Display Two (2) Required Scale: 1/2*=1'-0* Mar Ar ar

© This design is the exclusive property of Gordon Sign Company and cannot be reproduced either in whole or in part without their consent, Gorden Sign Company will extend to deally electricates, voluding Pall calue where specified, We cannot guarantee matches due to varying compatibility of autoos instates and palma wait.