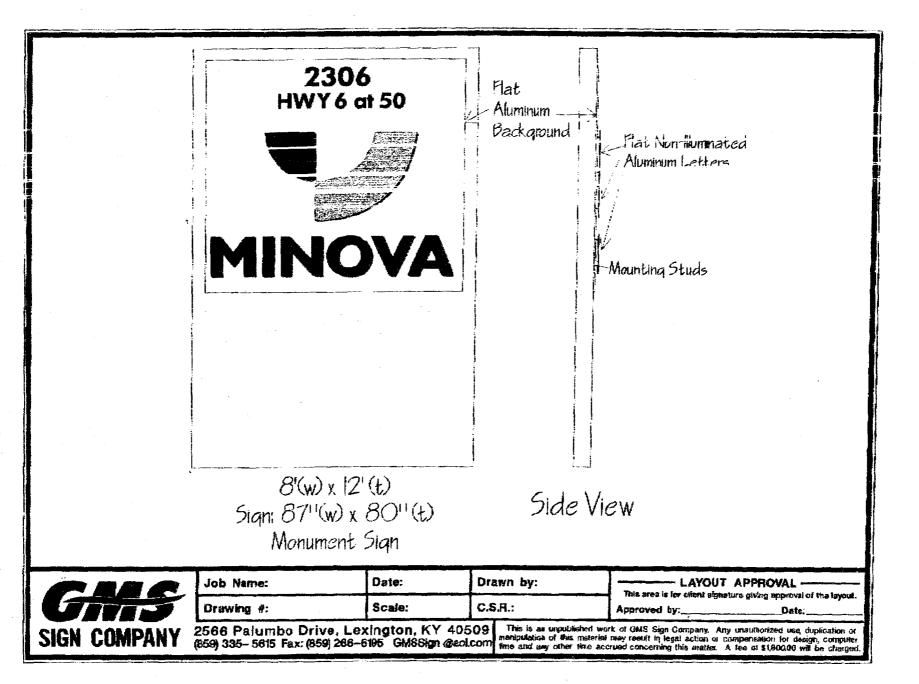
CORNER OF	Community Deve 250 North 5th Str Grand Junction, 6 (970) 244-1430	lopment Department reet	t D Fl Ta	armit No. ate Submitted 5 EE \$ 35.07 x Schedule 244 one 5	128/03 5-052-00-105	
BUSINESS NAME STREET ADDRESS PROPERTY OWNER _ OWNER ADDRESS	2300 they. Celtife te	68 50 In Hwic inc.	LICENSE NO ADDRESS	DR <u>Platsnum</u> 203060 2916 I- ENO. <u>248-96</u>	DBGC	
Face Change Only (2,3) [] 2. ROOI [] 3. FREE [] 4. PROJ	<u>& 4)</u> : F 2 So - STANDING 2 To 4 or	quare Feet per Linear I quare Feet per Linear I raffic Lanes - 0.75 Squ r more Traffic Lanes - Square Feet per each I ted - No Change in E	Foot of Build aare Feet x St 1.5 Square F Linear Foot o	ng Facade reet Frontage eet x Street Frontage f Building Facade	Non-Illuminated	
(1,2,4) Building Fact(1 - 4) Street Fronta	ade Linear ge _ 275 _ Linear F		ie O	Feet		
					CE USE ONLY •	
Existing Signage/Type	Sq. Ft.			Signage Allowed on Parcel:		
Existing Signage/Type			·	ghage Anowed on I	areer.	
Existing Signage/Type		So I		uilding	Sa Et	
Existing Signage/Type		Sq. H		uilding	Sq. Ft. $412 \leq s_{0}$ Ft.	
Existing Signage/Type	g:	Sq. F Sq. F Sq. F	Ft. Fi	uilding ree-Standing Total Allowed:	Sq. Ft. 412.5 Sq. Ft. 412.5 Sq. Ft.	

(White: Community Development)

(Canary: Applicant)

(Pink: Code Enforcement)




May 07 03 09:40a


GMS

2666195

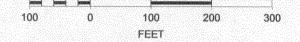
סי יע

City of Grand Junction GIS City Map





SCALE 1: 1,900



http://gis-web-fs.ci.grandjct.co.us/maps/citymap1.mwf

Wednesday, May 07, 2003 10:43 AM