

÷

SIGN PERMIT

250 North 5	ction, CO 81501	Permit No Date Submitted $8-24e-04$ FEE \$ 25.00 Tax Schedule $2945-104-00-0$ Zone $C-1$	254							
BUSINESS NAME Grand Set STREET ADDRESS <u>1/19</u> N. 1 PROPERTY OWNER 1 ²⁴ + North OWNER ADDRESS Same	St St LICE Plaza LLC ADE	TRACTOR Plutinum Sign ENSE NO. 2040850 DRESS 2916 I-70B EPHONE NO. 248-9677								
[-] 4. FREE-STANDING 2 Square Feet per Linear Foot of Building Facade [] 4. PROJECTING 0.5 Square Feet per each Linear Foot of Building Facade [] 5. Image: Streng Externally or Internally Illuminated - No Change in Electrical Service [] Non-Illuminated										
(1 - 4) Area of Proposed Sign 5/ (1,2,4) Building Facade 300 200 (1 - 4) Street Frontage 8/ Li (2,3,4) Height to Top of Sign	mear Feet	Feet								
Existing Signage/Type: Freestanding	54 Sq. Ft.	• FOR OFFICE USE ONLY • Signage Allowed on Parcel: HWU (e^{-50}								
Flush wall	//2 Sq. Ft. Sq. Ft.	Building 350 44	9. Ft. 9. Ft.							
Total Existing:	206 Sq. Ft.	Total Allowed: 440 s	a. Ft.							

 \cap

COMMENTS:

NOTE: No sign may exceed 300 square feet. A separate sign permit is required for each sign. Attach a sketch of proposed and existing signage including types, dimensions, lettering, abutting streets, alleys, easements, property lines, and locations. Roof signs shall be manufactured such that no guy wires, braces or supports shall be visible.

8-24-04 Date

Applicant's Signature

(White: Community Development)

Community Development Approval (Canary: Applicant)

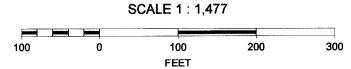
(Pink: Code Enforcement)

8/202/04 Date

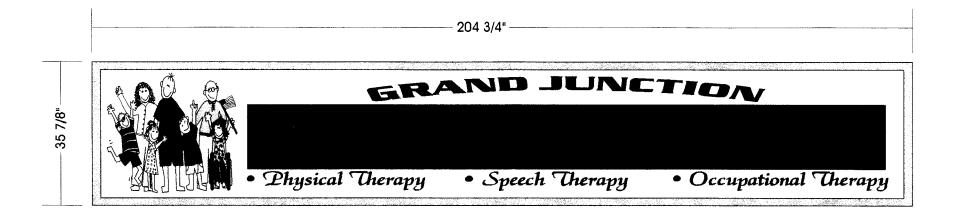
City of Grand Junction GIS City Map ©












51 P



City of Grand Junction GIS City Map ©





SCALE 1 : 1,477

	30ALE 1. 1,477							
100		100 FEET	200	300				
2945-104	1-00-054							
2945-104 154 + Nort	h Plaza L	4C						
1119 N	12t 5t							

http://gis-web-fs.ci.grandjct.co.us/maps/citymap1.mwf

Tuesday, August 24, 2004 2:43 PM