
Sign Permit COLORADO COLORADO COLORADO COLORADO COLORADO COLORADO COLORADO COLORADO COMMUNITY Development Department 250 North 5 th Street Grand Junction CO 81501 Phone: (970) 244-1430 FAX (970) 256-4032	Permit No Date Submitted $12 - 7 - 05$ Fee $12 - 7 - 05$ Zone $25 - 07$ Zone $2 - 1$
TAX SCHEDULE 2945-133-17-014 BUSINESS NAME COM Cables STREET ADDRESS ZESS. 15 ST ST PROPERTY OWNER JOS COM J- POYNE OWNER ADDRESS	contractor platinum Sign License no. 2050601 Address 2916 12-70 B TELEPHONE NO. 248-9677 CONTACT PERSON LOUIS OCONNELL
I.FLUSH WALL2 Square Feet per Linear Foot oFace change only on items 2, 3 & 42 Square Feet per Linear Foot oC2.ROOF2 Square Feet per Linear Foot o[]3.PROJECTING0.5 Square Feet per each Linear[]4.FREE-STANDING2 Traffic Lanes - 0.75 Square Feet per Linear Foot o	of Building Facade Foot of Building Facade eet x Street Frontage
[] Existing Externally or Internally Illuminated – No Change in	Electrical Service Non-Illuminated
 (1-4) Area of Proposed Sign: <u>69</u> Square Feet (1-3) Building Façade: <u>113</u> Linear Feet (4) Street Frontage: <u>125</u> Linear Feet (2-4) Height to Top of Sign: <u>Feet</u> 	Building Facade Direction: North South East West Name of Street: <u>545555</u> Clearance to Grade: <u>NA</u> Feet
EXISTING SIGNAGE/TYPE:	FOR OFFICE USE ONLY
- KOOL 32 s	Sq. Ft. Signage Allowed on Parcel:
boof32:	Sq. Ft. Building <u>220</u> Sq. Ft.
	Sq. Ft. Free-Standing <u>93.75</u> Sq. Ft.
Total Existing:	Sq. Ft. Total Allowed: <u>720</u> Sq. Ft.
COMMENTS: NO QUY WIND W DUPOLT WWW NOTE: No sign may exceed 300 square feet. A separate sign permit i existing signage including types, dimensions and lettering. Attach a driveways, encroachments, property lines, distances from existing buil manufactured such that no guy wires, braces or supports shall be visib	a plot plan, to scale, showing: abutting streets, alleys, easements, Idings to proposed signs and required setbacks. Roof signs shall be
I hereby attest that the information on this form and the attached sketc	thes are true and accurate.
Thereby attest that the information on this form and the attached sket $12 - 4 - 05 \times 12 - 12 - 12 - 12 - 12 - 12 - 12 - 12$	




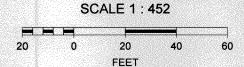
ley \$ 2-4×8 Sheets tatal 16 in bengen



City of Grand Junction GIS City Map ©









http://gis-web-fs.ci.grandjct.co.us/maps6/City_Map1.mwf

Wednesday, November 30, 2005 4:57 PM