

Sign Permit

Community Development Department 250 North 5th Street Grand Junction CO 81501 Phone: (970) 244-1430 FAX (970) 256-4031

Permit No.	
Date Submitted	12-7-05
Fee \$25_00	
Zone <u>I-/</u>	


Face change only on items 2, 3 & 4 2 Square Feet per Line 3. PROJECTING 0.5 Square Feet per ea	TELEPHONE NO. 970-242-3924 CONTACT PERSON Bladys Dalobs ear Foot of Building Façade ear Foot of Building Facade ch Linear Foot of Building Facade = 62.50 INCLUSIVE	
	Square Feet x Street Frontage es - 1.5 Square Feet x Street Frontage	
[] Existing Externally or Internally Illuminated – No C	hange in Electrical Service Non-Illuminated	
(1-4) Area of Proposed Sign: 10 Square Feet (1-3) Building Façade: 125 Linear Feet (4) Street Frontage: 195' Linear Feet (2-4) Height to Top of Sign: 7.5 Feet	Building Facade Direction: North South East West Name of Street: <u>I-70 ENTRY RAMP TO 645</u> Clearance to Grade: <u>6.5</u> Feet	
EXISTING SIGNAGE/TYPE: WINDOW SIGN (REMOVE) 2 OTHER BUSINESS' SINVINGS OTHER ENTRY DOORS Total Existing: 18	Sq. Ft. Signage Allowed on Parcel: SAN ford Or Building 250 Sq. Ft. Sq. Ft. Free-Standing 140 Sq. Ft. Sq. Ft. Total Allowed: 250 Sq. Ft.	
COMMENTS: ADDING LETTERING TO I EXISTING AWNING & ENTRY DOOR-		
NOTE: No sign may exceed 300 square feet. A separate sign permit is required for each sign. Attach a sketch, to scale, of proposed and existing signage including types, dimensions and lettering. Attach a plot plan, to scale, showing: abutting streets, alleys, easements, driveways, encroachments, property lines, distances from existing buildings to proposed signs and required setbacks. Roof signs shall be manufactured such that no guy wires, braces or supports shall be visible.		
I hereby attest that the information on this form and the attached sketches are true and accurate.		
I hereby attest that the information on this form and the attac	hed sketches are true and accurate.	


(White: Community Development)

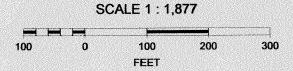
(Yellow: Applicant)

(Pink: Code Enforcement)

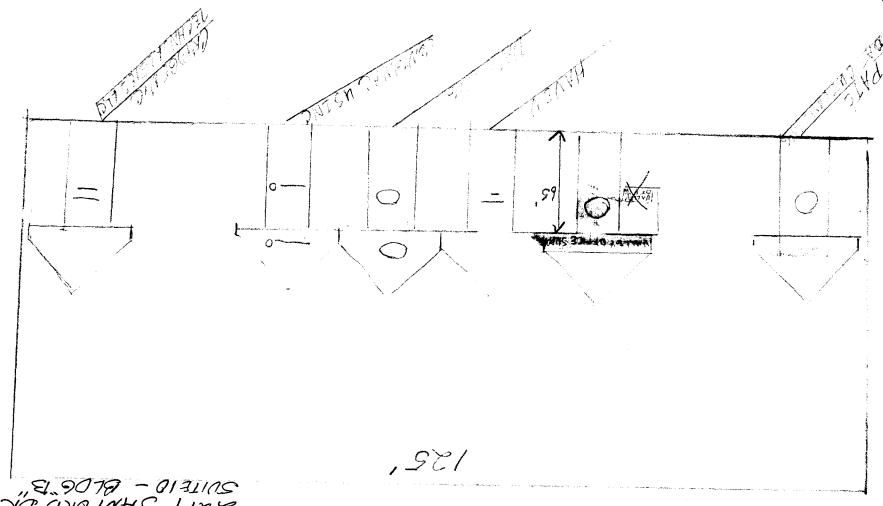
City of Grand Junction GIS City Map ©











SOUTEIO - BLOGIE" SSIY SANFORD DR VALLEY OFFICE SUPPLY