

Sign Permit

Community Development Department 250 North 5th Street Grand Junction CO 81501 Phone: (970) 244-1430 FAX (970) 256-4031

Permit No	
Date Submitted	9-11-06
Fee \$ 25.00	
Zone <u>L-0</u>	

TAX SCHEDULE 2945 - 104 - 16 - 006 BUSINESS NAME MICHAEL J. CRATTON D.C. STREET ADDRESS 109 W KENNERY AVE PROPERTY OWNER STEPHEN' KIMBERLY KLENE OWNER ADDRESS 109 W KENNERY	CONTRACTOR PLATINUM SIGN CO. LICENSE NO. ZOGOSS9 ADDRESS 2916 I-70 B TELEPHONE NO. Z48-9677 CONTACT PERSON BO. AN TAY		
[] 1. FLUSH WALL 2 Square Feet per Linear Foot of Building Façade Face change only on items 2, 3 & 4 [] 2. ROOF 2 Square Feet per Linear Foot of Building Facade [] 3. PROJECTING 0.5 Square Feet per each Linear Foot of Building Facade ↓ 4. FREE-STANDING 2 Traffic Lanes - 0.75 Square Feet x Street Frontage 4 or more Traffic Lanes - 1.5 Square Feet x Street Frontage			
Existing Externally or Internally Illuminated – No Change in I	Electrical Service [] Non-Illuminated		
(1-4) Area of Proposed Sign: Square Feet (1-3) Building Façade: Linear Feet (4) Street Frontage: ILINEAR Feet (2-4) Height to Top of Sign: Feet	Building Facade Direction: North South East West Name of Street: / / 57 57. Clearance to Grade: Z'3" Feet		
EXISTING SIGNAGE/TYPE:	FOR OFFICE USE ONLY		
So	. Ft. Signage Allowed on Parcel:		
Se	q. Ft. Building /30 Sq. Ft.		
So	q. Ft. Free-Standing 172 Sq. Ft.		
Total Existing: Se	q. Ft. Total Allowed: Sq. Ft.		
COMMENTS:			
NOTE: No sign may exceed 300 square feet. A separate sign permit is required for each sign. Attach a sketch, to scale, of proposed and existing signage including types, dimensions and lettering. Attach a plot plan, to scale, showing: abutting streets, alleys, easements, driveways, encroachments, property lines, distances from existing buildings to proposed signs and required setbacks. Roof signs shall be manufactured such that no guy wires, braces or supports shall be visible. I hereby attest that the information on this form and the attached sketches are true and accurate. Applicant's Signature Date Community Development Approval Date			

(White: Community Development)

(Yellow: Applicant)

(Pink: Code Enforcement)

City of Grand Junction GIS City Map ©

Parcels


Address Label

Air Photos


工 2002 Photos

- Highways


Street Labels



SCALE 1:397









2916 Ilwy 6:24 Grand Junetion, 60 31504 (970)243-9677

TRANSPORTED TO

/Amenii -

anavenilenena