Grand Junction	Sign Permit COLORADO COLORADO COLORADO COLORADO COLORADO COLORADO COLORADO COLORADO COMMUNITY Development Department 250 North 5 th Street Grand Junction CO 81501 Phone: (970) 244-1430 FAX (970) 256-4031		Permit No Date Submitted Fee $ \frac{25.00}{Zone - \beta - 2} $
TAX SCHEDULE <u>2945 143 316 003</u> CONTRACTOR ANGEL SIGN CO. BUSINESS NAME ALL THE RIGHT MOVES, MOVING LICENSE NO. STREET ADDRESS S. 200 STREET ADDRESS S. 200 N. WESTGATE DRIVE PROPERTY OWNER MARJORY MONTGOMERY OWNER ADDRESS Q. Q. OURAY ANC.			
1. FLUSH WALL 2 Square Feet per Linear Foot of Building Façade Face change only on items 2, 3 & 4 2 I 2. ROOF 2 Square Feet per Linear Foot of Building Facade I 3. PROJECTING 0.5 Square Feet per each Linear Foot of Building Facade I 3. PROJECTING 0.5 Square Feet per each Linear Foot of Building Facade I 3. PROJECTING 0.75 Square Feet per each Linear Foot of Building Facade I 3. PROJECTING 2 Traffic Lanes - 0.75 Square Feet x Street Frontage I 4. FREE-STANDING 2 Traffic Lanes - 1.5 Square Feet x Street Frontage I 5 Square Feet x Street Frontage 4 or more Traffic Lanes - 1.5 Square Feet x Street Frontage I 5 Existing Externally or Internally Illuminated – No Change in Electrical Service Mon-Illuminated			
(1-4) Area of Proposed Sign:			
EXISTING SIGNAGE/	2	20 Sq. Ft. Sq. Ft. Sq. Ft.	FOR OFFICE USE ONLY Signage Allowed on Parcel: Building $\frac{50}{37.5}$ Sq. Ft. Free-Standing $\frac{57}{5}$ Sq. Ft.
COMMENTS:	Total Existing:	20 Sq. Ft.	Total Allowed: 50 Sq. Ft.

NOTE: No sign may exceed 300 square feet. A separate sign permit is required for each sign. Attach a sketch, to scale, of proposed and existing signage including types, dimensions and lettering. Attach a plot plan, to scale, showing: abutting streets, alleys, easements, driveways, encroachments, property lines, distances from existing buildings to proposed signs and required setbacks. Roof signs shall be manufactured such that no guy wires, braces or supports shall be visible.


I hereby attest that the information on this form and the attached sketches are true and accurate.

06 104 21 **Community Development Approval** Applicant's Signature

(White: Community Development)


(Yellow: Applicant)

(Pink: Code Enforcement)



City of Grand Junction GIS City Map ©



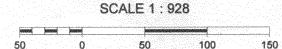


20

City of Grand Junction GIS City Map ©



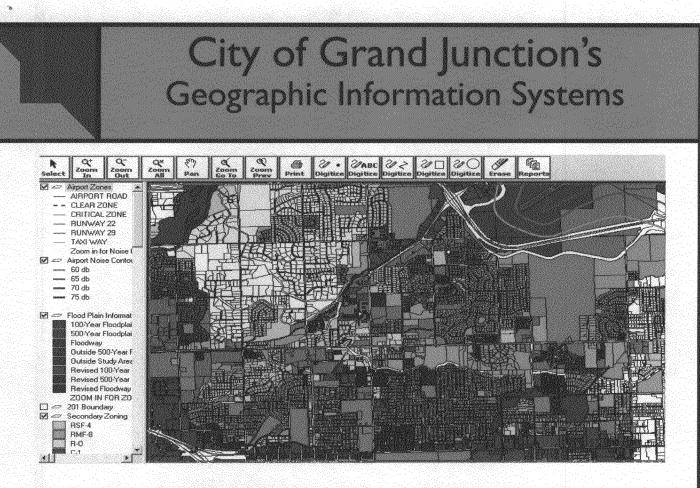






http://gis-web-fs.ci.grandjct.co.us/maps6/City_Map1.mwf

Wednesday, June 14, 2006 12:14 PM



Come Learn how to use the City of Grand Junction's GIS web site Tips, trick and New Features Sign up Below

Name:

Phone #

E-mail

(So we can notify you of class times and dates) Or contact Terry Brown @ 244-1561 or Scott List @ 256-4010

The cost is **free** and the class will be held at City Hall in the training room. Classes are now forming.