

## Sign Permit

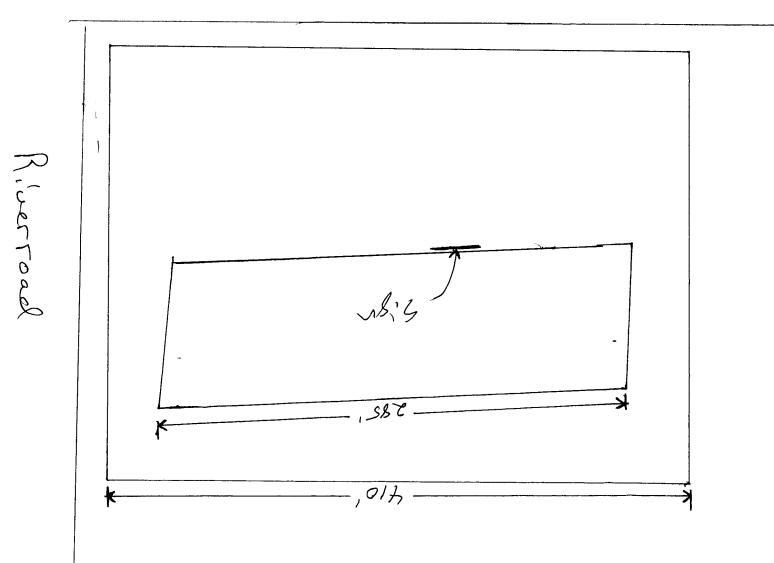
Community Development Department 250 North 5<sup>th</sup> Street Grand Junction CO 81501 Phone: (970) 244-1430 FAX (970) 256-4031



TAX SCHEDULE #200 2945-092-12-003001 CONTRACTOR Bud's Signs					
BUSINESS NAME Meadow Gold Darry ProductionSENO. 2060/05					
STREET ADDRESS 563 Sandhill LA ADDRESS 1055 WHE AUC.					
PROPERTY OWNER SAME TE			ELEPHONE NO. 245-7700		
OWNER ADDRESS SAME CO			TACT PERSON		
1. FLUSH WALL   2 Square Feet per Linear Foot of Building Façade					
[ ] Existing Externally or Internally Illuminated – No Change in Electrical Service [X] Non-Illuminated					
(1-4) Area of Proposed Sign: 161.5 Square Feet (1-3) Building Façade: 285 Linear Feet Building Facade Direction: North South East West (4) Street Frontage: 410 Linear Feet Name of Street: 5 and hill (2-4) Height to Top of Sign: 25 Feet Clearance to Grade: 20 Feet					
EXISTING SIGNAGE/TYPE:			FOR OFFICE U	SE ONLY	
		_ Sq. Ft.	Signage Allowed on Parcel:		
		_ Sq. Ft.	Building	570 Sq. Ft.	
		_ Sq. Ft.	Free-Standing	307.50 Sq. Ft.	
Total Exi	sting:	_ Sq. Ft.		570 Sq. Ft.	
COMMENTS:					
NOTE: No sign may exceed 300 square feet. A separate sign permit is required for each sign. Attach a sketch, to scale, of proposed and existing signage including types, dimensions and lettering. Attach a plot plan, to scale, showing: abutting streets, alleys, easements, driveways, encroachments, property lines, distances from existing buildings to proposed signs and required setbacks. Roof signs shall be manufactured such that no guy wires, braces or supports shall be visible.  I hereby attest that the information on this form and the attached sketches are true and accurate.					
Joel Kocheva 2/20/06 Daylen Henderson 2-24-06 Applicant's Signature Date Community Development Approval Date					
Applicant's Signature	Date	Communi	y Development Approval	Date	

(White: Community Development) (Yellow: Applicant) (Pink: Code Enforcement)

Wind bus 2

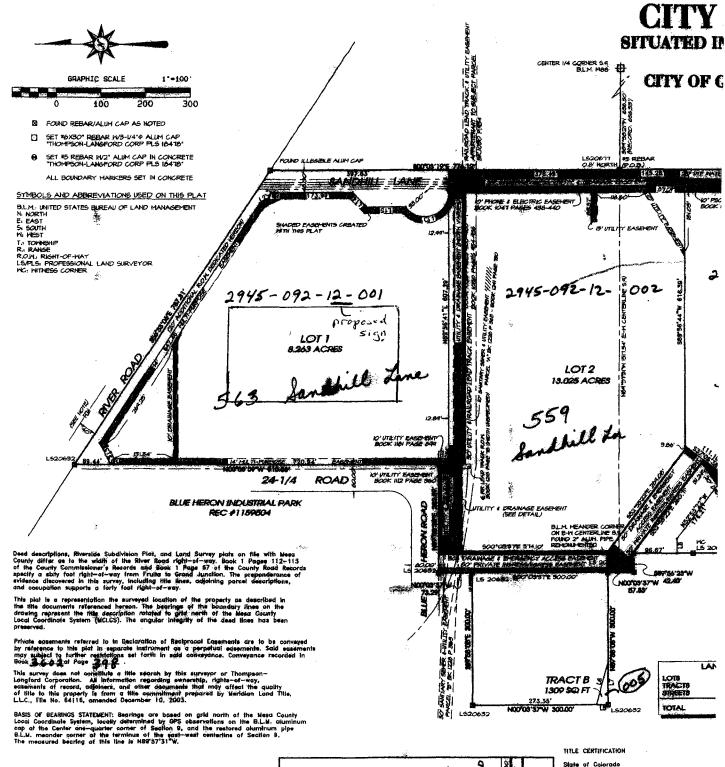




## Meadow Gold Dairy Vind



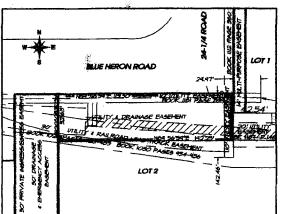




## LINE/CURVE TABLE



NOTICE: According to Colorodo lew you must commence any legal action based upon any detect in this survey within there you're drive you fistal discover such defect. In no event may any action based upon any defect in this survey be commissed mans than ten' years from the date of, the pertification pleaven thereon.



County of Meso

The undersigned, Meridian Land Title, L.L.C., a licensed in the State of Colorado, hereby certification described property, that we find the fixed Estate Company, that that the current to not satisfied or released of record nor otherwand that there are no after thecumbrances of and rights of way of record are shown herea

Date: 3/5/04

By:

i, Dennis R. Sheilhorn, a registered Profession do hereby state that the accompanying plat a of a part of the City of Grend Junction, Colomy direct supervision and represents a field i requirement in studies on plate specified in and the colomy direct supervision divides on plate specified in and the colomy divides on plate specified in the survey warry commercially supervised by the State of Color Tales.

