

Community Development Department 250 North 5th Street Grand Junction CO 81501 (970) 244-1430

Clearance No.		
Date Submitted		
Fee \$ 25 00		
Zone	PAD	

2847 aviators Way					
TAX SCHEDULE 2705-312.00.94 CONTRACTOR ANGEL SIGN CO. BUSINESS NAME AIR PETRO CORPORATION LICENSE NO. 2060053 STREET ADDRESS WALKER FIELD ADDRESS 540 N. WESTGATE DR. PROPERTY OWNER AERO-GIT LLC TELEPHONE NO. 244-8434 OWNER ADDRESS 2207 LYN ST. GT 81505 CONTACT PERSON DEUZIL					
[] 1. FLUSH WALL 2 Square Feet per Linear Foot of Building Facade [] 2. ROOF 2 Square Feet per Linear Foot of Building Facade [] 3. FREE-STANDING 2 Traffic Lanes - 0.75 Square Feet x Street Frontage 4 or more Traffic Lanes - 1.5 Square Feet x Street Frontage 4 or more Traffic Lanes Foot of Building Facade [] 4. PROJECTING 0.5 Square Feet per each Linear Foot of Building Facade [] 5. OFF-PREMISE See #3 Spacing Requirements; Not > 300 Square Feet or < 15 Square Feet					
[] Externally Illuminated	Internally Illuminated	[] Non-Illuminated			
(1-5) Area of Proposed Sign:					
EXISTING SIGNAGE/TYPE & SQUARE FOOTAGE: FOR OFFICE USE ONLY					
Also Okayed by GA MANCUSO	Sq. Ft. Sq. Ft. Sq. Ft. Sq. Ft. Sq. Ft. Sq. Ft.	Signage Allowed on Parcel for ROW: Building Free-Standing WM Sq. Ft. Total Allowed: Sq. Ft.			
COMMENTS: Form 7460 from FAH right - ger Dany Mancuse 244-9100					
NOTE: No sign may exceed 300 square feet. A separate sign clearance is required for each sign. Attach a sketch, to scale, of proposed and existing signage including types, dimensions and lettering. Attach a plot plan, to scale, showing: abutting streets, alleys, easements, drivey and appropriate proposity lines, distances from existing buildings to proposed signage and required each sign.					

driveways, encroachments, property lines, distances from existing buildings to proposed signs and required setbacks. A SEPARATE PERMIT FROM THE BUILDING DEPARTMENT IS ALSO REQUIRED.

I hereby attest that the information on this form and the attached sketches are true and accurate. Community Development Approval Applicant's Signature

(White: Community Development)

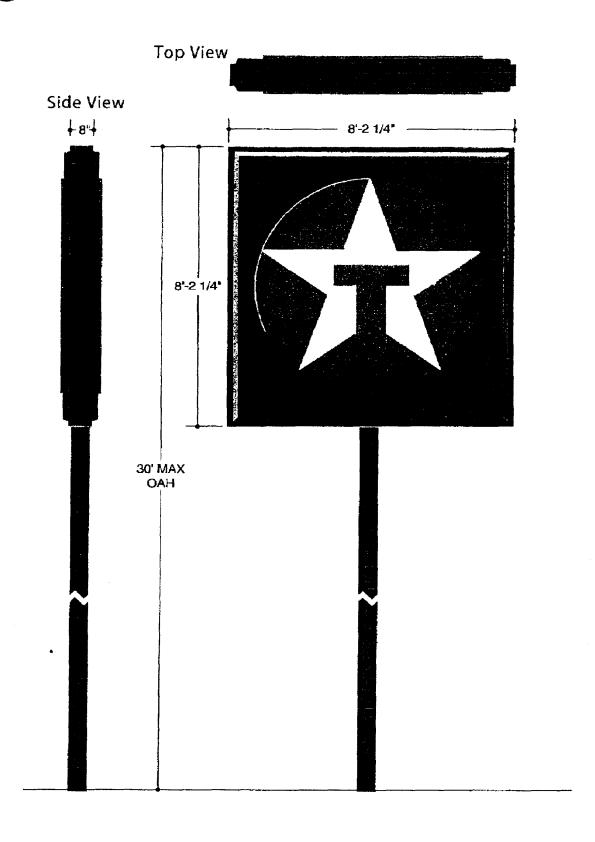
(Canary: Applicant)

(Pink: Building Dept)

(Goldenrod: Code Enforcement)




ChevronTexaco Global Aviation 428 DF CPM (8x8)



4		·					
i	Districted Assessing	Deutschaften & Service Str. Clear Dission Law To History energy Charles (57)	Chevron/Texas o Clobal Aviation 425 DF		SECTION PAGE CHEVRON PAGE B		İ
Į	man adalest index of president filters		Electorist by	Cur. 9 anns	SCALE: 1/5" = 1	DATE +2042	l

Texaco COLOR SPECS			
Color	Lecryi	PMS FOR PRINT	3M vinyl
Black	FR 900	black	3650 12
Red	1.8 5850	485	VT 1879
White	L 406	White	N/A
Gray	1	cool gray	
Dark Gray		#7	
Border		431C	

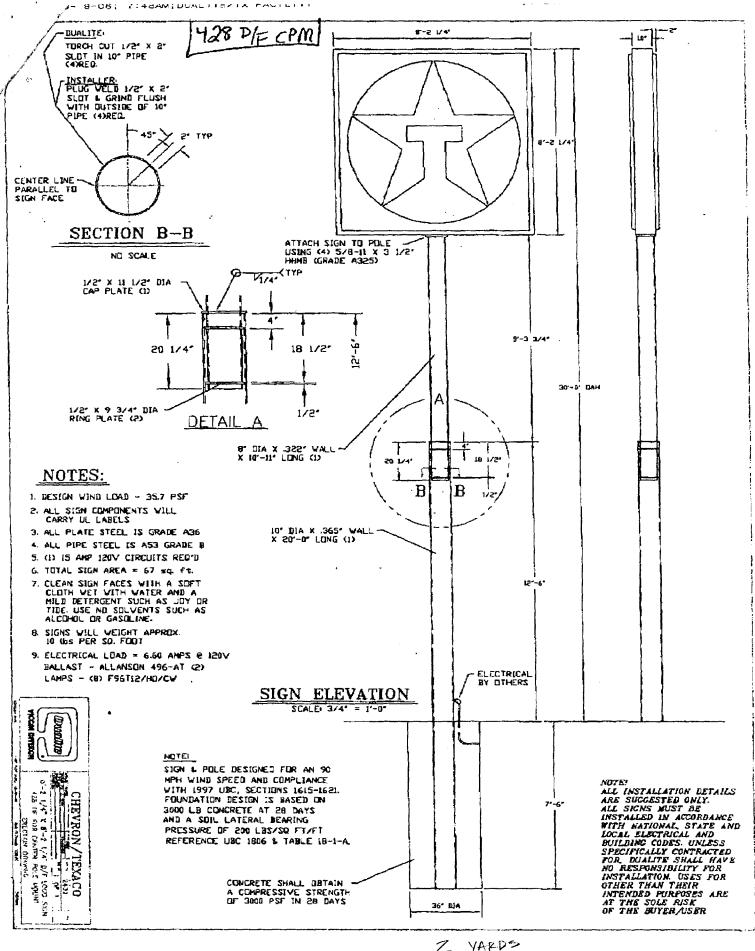


- 425 FBO sign for ChevronTexaco Global Aviation
- 2 single face to mount back-to-back

Note: Dimensions are Approximate and Subject to Change Pending Review by Dualite Engineering.

Dualite Sales & Service, Inc.		Sketch No. fast.al		Approval:
WILLIAMSBURG, OHIO - CEDAR HILL, TEXAS		Scale: 1 1/2" = 1'0"	Date: 2/8/06	

This design is exclusive property of Dualite Sales & Service, Inc. • 1 Dualite Lane • Williamsburg, OH 45176
Copyright 2005 Dualite Sales & Service, Inc. All Rights Reserved. Reproduction of this proprietary work without the permission
Qualite Sales & Service, Inc. will subject the user to liability under the copyright statutes of the United States.



Z YARDS 8Z.75/YO 30.00 (Decreek

Failure To Provide All Requested Information	n May Delay Processing of Your Notice	FUR FAA USE UNLY
U.S. Department of Transportation Notice of Proposed Cons		Acronoutical Study Number
Federal Aviation Administration 1. Sponsor (person, company, etc. proposing this action):		1 <i>III I</i>
Attn. of Phil Smith / BETSY KIRSCHBAUM	9. Latitude: N 39 ° 07 °	1
Name: Aero-Fuel LLC	10. Longitude: W_108 - 31 .	.224
Address: 2207 LYN ST		Other
7.00c53	12. Nearest City: GRAND JUNCTI	State CO
City. GRAND JUNCTION State: CO Zip: 81506	13. Nearest Public-use (not private-use) or Military	y Airport or Heliport:
Telephone: 970-243-8585 Fax:	44 Biotomo from #42 to Smith and \$15 E.	\. \ \ \ \ \ \ \ \ \ \ \ \ \ \ \ \ \ \
2. Sponsor's Representative (if other than #1):	14. Distance from #13. to Structure: SEE	
Attn. of: Jim Van		AIRPORT DIAGRA
Name: Texaco Air Petro Services	16. Site Elevation (AMSL):	30 tt
Address: 550 PIPER CIR POB 510	17. Total Structure Height (AGL):	4820 th
The control of the co	18. Overall Height (#16 + #17) (AMSL):	
City: WESTCLIFFE State: (0 Zip: £1252	19. Previous FAA Aeronautical Study Number	er (drapplicable): -OE
Telephone: 303-902-8071 Fex: 719-783-4185		
	20. Description of Location: (Atrach a USGS 7. the precise site marked and any certified survey)	5 minute Quadrangle Map with
3. Notice of: New Construction Alteration Existing	,,,,,,,,,,,,,,,,,,,,,,,,,,,,,,,,,,,,,,,	
4. Duration: Permanent Temporary (months,days)		
5. Work Schedule: Beginning 3/15/06 End 3/17/06		
6. Type: Aritenna Tower Crane Building Power Line Landfilf Waler Tank Cher SIGN		
7. Marking/Painting and/or Lighting Preferred:		
☐ White - Medium Intensity ☐ Dual - Red and high Intensity White		•
White-High Intensity X Other Internally it		
8. FCC Antenna Structure Registration Number (if applicable): 한 [시		
21. Complete Description of Proposal:		F
INSTALLATION OF ONE 8 FT 2 1/2 IN	SQUARE INTERNALLY LIT	Frequency/Power (kW)
TEXACO HALLMARK SIGN MOUNTED ON	A SINCLE POLE AND HAV	104
AN OVERALL TOTAL HEIGHT OF 30'		
THE PROPOSED LOCATION, LOCATED IS 1		ED
AIRPORT LAYOUT PLAN, BE ADVISED TI		
INSIDE TRAFFIC BARRIERS PLACED TO	DOBLIENT AIRCRAFT WINGS	
FROM STRIKING THE SIGN POLE OR	THE TONY ITCELE	
THE PROPOSED SIGN WILL BE INTERN.	ALLY LIFT WATER GLADESENT	
RUIRS (220 V AC) AND WILL BE POINT	TO 0.00 (15) TO 011 11-29	
BULBS (220 V AC), AND WILL BE ORIENT TO AUDIO BEING A VISION COSTRUCTION FOR	THE TOWNER IN NOT	
Notice is required by 14 Code of Federal Regulations, part 77 pursuant to 49	IIS C. Sertion 44719. Demons who knowingly and will	ingly violate the notice
requirements of part 77 are subject to a civil penalty of \$1,000 per di		
I hereby certify that all of the above statements made by me are true, complete, as structure in accordance with established marking & lighting standards as necess-		agree to mark and/or light the
Date Typed or Printed Name and Title of Porson Filing		1. 1
1/16/06 Jim Van Buskirk.		4PD



WALKER FIELD AIRPORT AUTHORITY
2828 Walker Field Drive, Suite 301 • Grand Junction, CO 81506
(970) 244-9100 • FAX: (970) 241-9103 • www.walkerfield.com

January 26, 2006

Phil Smith and Betsy Kirschbaum Aero-GJT, LLC 2207 Lyn St. Grand Junction, CO 81505

Dear Phil and Betsy:

The Airport Authority is in receipt of your request for the installation of a Texaco sign for the self-service fueling facility located on Parcel B currently leased by Aero-GJT, LLC.

The Airport Authority does not have an objection to the proposed sign as long as it complies with all Airport Authority, local, state, and federal requirements and further contingent on the following:

- ✓ Aero-GJT, LLC providing the Airport Authority with a final site plan for the facility.
- ✓ FAA form 7460-1 approved for the proposed sign including the use of a crane during installation, if necessary (Their office may be contacted at (303) 342-1250 or by visiting the F.A.A. web site at www.faa.gov.).
- ✓ Planning clearance by Grand Junction Community Development Department and compliance with Mesa County Building Department requirements as required.
- ✓ Compliance with all Airport Authority Ground Lease requirements including, but not limited to, the Requirements and Minimum Standards for Commercial Aeronautical Services and Activities.

Thank you for your continued operations at Walker Field, and feel free to give me a call at 970.244.9100 with any questions.


Sincerely,

Gary Mancuso


Properties Manager

City of Grand Junction GIS City Map ©


WALKER FIELD



City of Grand Junction GIS City Map ©



City of Grand Junction GIS City Map ©





U.S. Department of Transportation

Federal Aviation Administration

March 16, 2006

Mr. Jim Van Buskirk Texaco Air Petro Services 550 Piper Circle, P.O. Box 510 Westcliffe, Colorado 81252

Dear Mr. Van Buskirk:

Airspace Case No. 2006-ANM-43-NRA

An Aviation Impact Analysis of the proposed 30' sign and temporary 40' construction crane (one day or less) located on Walker Field, Grand Junction, Colorado, as submitted on FAA Form 7460-1 dated January 16, 2006, has been completed. Based on this analysis, the Federal Aviation Administration has no objection to the proposal; it will not adversely affect the safe and efficient use of airspace by aircraft.

Any changes to this proposal (e.g., increase in height, change in location, increase in sign dimensions, etc.) must be reported to this office and will require a new 7460-1 submittal.

Because of the proximity of the crane to active airport operations areas, it will be necessary to flag the crane in accordance with FAA Advisory Circular 70/7460-1; lower it at night, during hours of reduced visibility, or at the request of the Air Traffic Control Tower; and to contact the Air Traffic Control Tower prior to erecting the crane.

This determination is issued in accordance with FAR, Part 77, and concerns the effect of this proposal on the safe and efficient use of the navigable airspace by aircraft and does not relieve the sponsor of any compliance responsibilities relating to any law, ordinance, or regulation of any Federal, state, or local governmental body.

If you have any questions concerning this determination, please contact me at the number above.

Sincerely,

Second Consider

Marsha Hofer Program Specialist

cc:

Manager, Walker Field

Denver Airports District Office

26805 East 68th Ave., Suite 224 Denver, CO 80249-6361 (303) 342-1251