| Grand Junction<br>COLORADO<br>COLORADO<br>COLORADO<br>COLORADO<br>COLORADO<br>COLORADO<br>COLORADO<br>COLORADO<br>COMMUNITY Development Department<br>250 North 5 <sup>th</sup> Street<br>Grand Junction CO 81501<br>Phone: (970) 244-1430 FAX (970) 256-4031   | Permit No<br>Date Submitted $\underline{\ell} - \underline{\$} - \underline{\ell} \underline{\ell} \underline{\ell} \underline{\ell} \underline{\ell} \underline{\ell} \underline{\ell} \underline{\ell}$ |  |  |  |
|---|---|--|--|--|
| TAX SCHEDULE 2943-C85-33-003<br>BUSINESS NAME <u>ADVINITIE</u> FUNERAL BVC.<br>STREET ADDRESS 2938 Nor TH AVE #C<br>PROPERTY OWNER<br>OWNER ADDRESS   | ONTRACTOR <u>PLATINUM</u> SIGN Co<br>CENSE NO. 2060SS9<br>DDRESS <u>2916 I-70 B</u><br>LEPHONE NO. <u>248-9677</u><br>ONTACT PERSON <u>BRIMM</u> TAD  |  |  |  |
| [X] 1. FLUSH WALL 2 Square Feet per Linear Foot of Building Façade   Face change only on items 2, 3 & 4 2   [] 2. ROOF 2 Square Feet per Linear Foot of Building Facade   [] 3. PROJECTING 0.5 Square Feet per each Linear Foot of Building Facade   [] 4. FREE-STANDING 2 Traffic Lanes - 0.75 Square Feet x Street Frontage   4 or more Traffic Lanes - 1.5 Square Feet x Street Frontage                           |   |  |  |  |
| Existing Externally or Internally Illuminated – No Change in Electrical Service [] Non-Illuminated   (1-4) Area of Proposed Sign: 2-8.5 Square Feet   (1-3) Building Façade: 295 Linear Feet   Building Façade: 354 Linear Feet Building Facade Direction: North Outh East West   (4) Street Frontage: 354 Linear Feet Name of Street: 1077+1775   (2-4) Height to Top of Sign: 16'2'' Feet Clearance to Grade: 12'/2 |   |  |  |  |
| EXISTING SIGNAGE/TYPE:<br><u>F5</u> <u>189</u> sq.<br><u>Cach Com. FW</u> <u>47.11</u> sq<br>sq   | CO.   |  |  |  |
| Total Existing: Sq  | 60-   |  |  |  |

**NOTE:** No sign may exceed 300 square feet. A separate sign permit is required for each sign. Attach a sketch, to scale, of proposed and existing signage including types, dimensions and lettering. Attach a plot plan, to scale, showing: abutting streets, alleys, easements, driveways, encroachments, property lines, distances from existing buildings to proposed signs and required setbacks. Roof signs shall be manufactured such that no guy wires, braces or supports shall be visible.

I hereby attest that the information on this form and the attached sketches are true and accurate.

| Talh                | 6/8/06            | Mishe Chagan                   | (x19/110 |
|---------------------|-------------------|--------------------------------|----------|
| Applicant Signature | <sup>1</sup> Date | Community Development Approval | Date     |

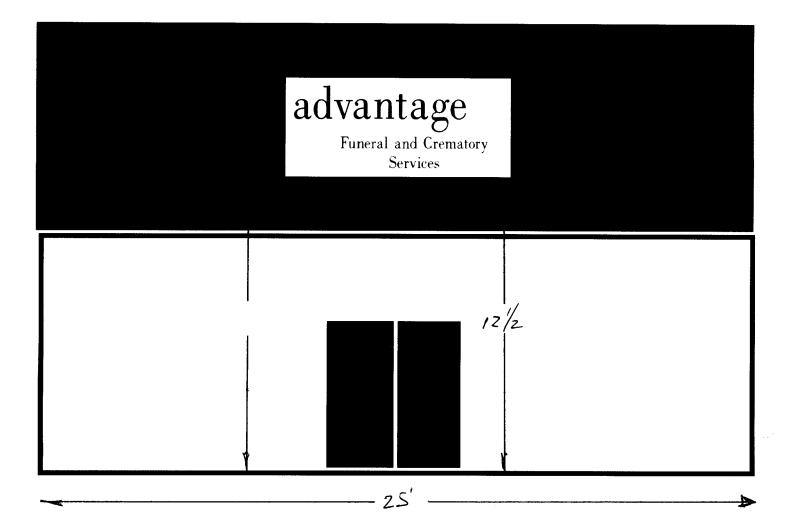
(White: Community Development)

(Yellow: Applicant)


(Pink: Code Enforcement)




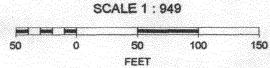
28.5 SQ FT.



## City of Grand Junction GIS City Map ©









http://gis-web-fs.ci.grandjct.co.us/maps6/City\_Map1.mwf

Wednesday, June 07, 2006 8:03 PM