


## Sign Permit

Community Development Department 250 North 5<sup>th</sup> Street Grand Junction CO 81501 Phone: (970) 244-1430 FAX (970) 256-4031

Date Submitted 1/-2	<u> </u>
Date Submitted 1/	-0 - 06
Fee \$ <u>25 %</u>	***************************************
Zone <u>( - / </u>	

			2				
TAX SCHEDULE <u>2945-142</u> -		CONTRACTOR PROMITE Signs & NEW					
BUSINESS NAME Sclis de	te saks	LICENS	ENO. <u>200905</u> SS <u>-163 22 12 12 12</u>				
STREET ADDRESS 139 N.	eTH AVE						
PROPERTY OWNER	TELEPH	TELEPHONENO. 25 7- 7656					
OWNER ADDRESS	CONTA	CONTACT PERSON					
Face change only on items 2, 3 & 4  [ ] 2. ROOF [ ] 3. PROJECTING [ ] 4. FREE-STANDING	2 Square Feet per Linear Foot of Building Façade 2 Square Feet per Linear Foot of Building Facade 0.5 Square Feet per each Linear Foot of Building Facade 2 Traffic Lanes - 0.75 Square Feet x Street Frontage 4 or more Traffic Lanes - 1.5 Square Feet x Street Frontage						
[ ] Existing Externally or Internally Illuminated – No Change in Electrical Service [ ] Non-Illuminated							
(1-4) Area of Proposed Sign: 31. (1-3) Building Façade: 40 (4) Street Frontage: 50 (2-4) Height to Top of Sign:	Linear Feet Linear Feet	Name of	Facade Direction: North South Street: te to Grade:				
EXISTING SIGNAGE/TYPE:			FOR OFFICE U	SE ONLY			
		Sq. Ft.	Signage Allowed on Parcel:				
		Sq. Ft.	Building	30 Sq. Ft.			
		Sq. Ft.	Free-Standing	225 Sq. Ft.			
Tot	tal Existing:	Sq. Ft.	Total Allowed:	2.2.5 Sq. Ft.			
COMMENTS: ( ) ( A) E	Coflitting A Fa	CE TU	THE FRO. + W.	ll sign			
NOTE: No sign may exceed 300 squa existing signage including types, dimedriveways, encroachments, property lin manufactured such that no guy wires, but the signature of the sig	ensions and lettering. Attness, distances from existing	ach a plot plan, g buildings to pro	to scale, showing: abutting street	ets, alleys, easements,			
I hereby attest that the information on	this form and the attached	sketches are true	and accurate.				
Minternat	11-2000	Dayle	ty Development Approval	11-20 66			
Applicant's Signature	Date	Communi	ty Development Approval	Date			

(White: Community Development) (Yellow: Applicant) (Pink: Code Enforcement)



519N (A)



6/56-/52-0/6 30741-1135-A08

18

## City of Grand Junction GIS City Map ©

Parcels


Address Label

Air Photos


2006 Photos

Highways

**Street Labels** 












## Sign Permit

Community Development Department 250 North 5<sup>th</sup> Street Grand Junction CO 81501 Phone: (970) 244-1430 FAX (970) 256-4031



Applicant's Signature	Date	Commun	ity Development Approval	Date	
May Suar	11-20-06	Dayle	- Henderson	11-20-06	
NOTE: No sign may exceed 300 square existing signage including types, dimensional driveways, encroachments, property lines manufactured such that no guy wires, bra	sions and lettering. Att s, distances from existing aces or supports shall be	ach a plot plan, g buildings to pr visible.	to scale, showing: abutting stre oposed signs and required setbac	ets, alleys, easements	
COMMENTS: (NO ARE R	glacing A Fo	ee zi	THE FLO.T WO	ll sign	
Total	Existing:	Sq. Ft.	Total Allowed: _	225 Sq. Ft.	
		Sq. Ft.		225 Sq. Ft.	
		Sq. Ft.	Building _	80 Sq. Ft.	
		Sq. Ft.	Signage Allowed on Parcel:		
EXISTING SIGNAGE/TYPE:			FOR OFFICE USE ONLY		
2-4) Height to Top of Sign:	Feet	Clearan	ce to Grade:	Feet	
4) Street Frontage: <u>150</u>		Name of Street:			
<ul> <li>1-4) Area of Proposed Sign: 31.2</li> <li>1-3) Building Façade: 40</li> </ul>		Buildin	g Facade Direction: North Sout	h East West	
XI Existing Externally or Internally		ge in Electrica	Service [ ] Non-Illu	minated	
	or more Traffic Lanes -	-			
] 4. FREE-STANDING 2	0.5 Square Feet per each Linear Foot of Building Facade 2 Traffic Lanes - 0.75 Square Feet x Street Frontage				
	2 Square Feet per Linear Foot of Building Facade				
	Square Feet per Linear I	Foot of Building	Façade		
WNER ADDRESS			ACT PERSON		
TREET ADDRESS <u>/39 Now.</u> ROPERTY OWNER			ESS <u>963 28 12 72</u> HONENO. <u>257-7656</u>	d # B	
USINESS NAME Solis Auto Sales LICEN			SENO. <u>2060905</u> ESS <u>463 28 12 12</u>		
TAX SCHEDULE <u>2945-142-01-011</u> CON			RACTOR PREMIÈR 50	ens & Neca	

(White: Community Development)

(Yellow: Applicant)

(Pink: Code Enforcement)