

Public Works and Planning Department 250 North 5<sup>th</sup> Street, Grand Junction CO 81501 Tel: (970) 244-1430 FAX (970) 256-4031

(White: Planning)

## Sign Permit

For Signs that DO NOT Require a Building Permit


Date Submitted _		7/11/08
Fee \$	25	
Zone _	C-2	

(Pink: Applicant)


TAX SCHEDULE NO. 2945-054-09-001 BUSINESS NAME ROAPHOUSE EQUIPMENT STREET ADDRESS 2381 F RD PROPERTY OWNER LESUE OLKOWSK! OWNER ADDRESS 1219 LAMESA LN. FRUTT	LICENSE ADDRESS TELEPHO	CTOR ANGEL SIGN NO. 208 0077 S 590 N. WESTERS ONE 244-8934 PERSON DARREN			
[ ] 1. FLUSH WALL [ ] 2. ROOF [ ] 3. PROJECTING [ ] 4. FREE-STANDING  2 Square Feet per Linear Foot of Building Facade 0.5 Square Feet per each Linear Foot of Building Facade 2 Traffic Lanes - 0.75 Square Feet x Street Frontage 4 or more Traffic Lanes - 1.5 Square Feet x Street Frontage					
[ ] Existing Externally or Internally Illuminated – No Change in Electrical Service Non-Illuminated					
(1-4) Area of Proposed Sign: 56 Square Feet (1-3) Building Façade: Linear Feet Building Facade Direction: North South East West (4) Street Frontage: 49 Linear Feet Name of Street: Feb (2-4) Height to Top of Sign: 4' Feet Clearance to Grade: 5'6" Feet					
EXISTING SIGNAGE TYPE & SQUARE FOOTAGE:		FOR OFFICE USE	ONLY		
FLUSH WALL 67.5 s	q. Ft.	Signage Allowed on Parcel:			
s	q. Ft.	Building	Sq. Ft.		
	q. Ft.	Free-Standing <u>3</u>	Sq. Ft.		
Total Existing: <u>47.5</u> s	q. Ft.	Total Allowed:	Sq. Ft.		
COMMENTS:					
<b>NOTE:</b> No sign may exceed 300 square feet. A separate sign permit is required for each sign. Attach a sketch, to scale, of proposed and existing signage including types, dimensions and lettering. Attach a plot plan, to scale, showing: abutting streets, alleys, easements, driveways, encroachments, property lines, distances from existing buildings to proposed signs and required setbacks. Roof signs shall be manufactured such that no guy wires, braces or supports shall be visible.  Thereby attest that the information on this form and the attached sketches are true and accurate.					
Applicant's Signature /Date	Paul 1	Hotmled Planning Approval	7/14/08		

(Yellow: Neighborhood Services)

## City of Grand Junction GIS City Map ©







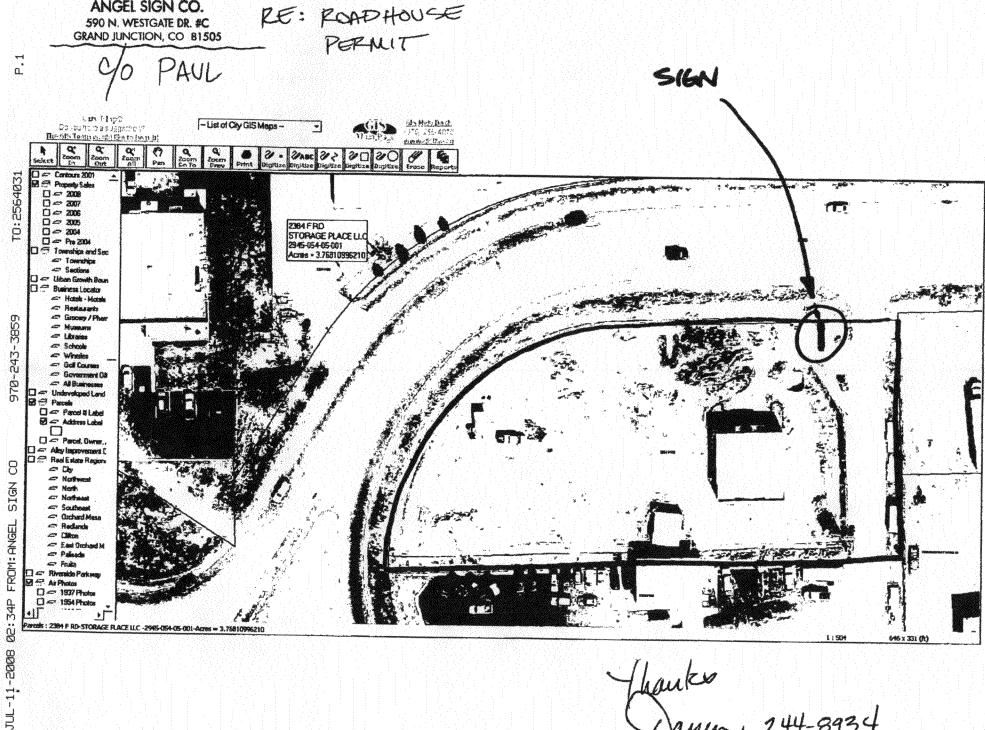


## SMORE OF STREET

48 in

ui 96

ni ST



ANGEL SIGN CO.

Hanks Danu 244-8934