	B						
Grand Junction	<b>Sign Permit</b> Community Development Department 250 North 5 <sup>th</sup> Street Grand Junction CO 81501 Phone: (970) 244-1430 FAX (970) 256-403	31	Permit No Date Submitted $\cancel{1/2/08}$ Fee \$ _5 Zone				
	Kreger INC.	ADDRES	ACTOR <u>fremie Synsk</u> ENO. 2070887 SS 395 Freditin Red IONENO. 257-7656 CTPERSON_100+in	Neon			
[1] 1. FLUSH WALL 2 Square Feet per Linear Foot of Building Façade   Face change only on items 2, 3 & 4 2 Square Feet per Linear Foot of Building Façade   [] 2. ROOF 2 Square Feet per Linear Foot of Building Facade   [] 3. PROJECTING 0.5 Square Feet per each Linear Foot of Building Facade   [] 4. FREE-STANDING 2 Traffic Lanes - 0.75 Square Feet x Street Frontage   4 or more Traffic Lanes - 1.5 Square Feet x Street Frontage							
[X] Existing Externally	[X] Existing Externally or Internally Illuminated – No Change in Electrical Service [] Non-Illuminated						
(1-4) Area of Proposed Sign:							
EXISTING SIGNAGE	86	Sq. Ft.	FOR OFFICE USE ONL Signage Allowed on Parcel: 3x 233 Building 435 $1.5 \times 475$ Free-Standing 712 Tetal Allowed 712	Sq. Ft. Sq. Ft.			
Total Existing: <u>13.12</u> Sq. Ft. Total Allowed: <u>712</u> Sq. Ft. COMMENTS: <u>REMOVE Existing 3' TALL City Market Letters from</u> <u>CANOPY &amp; InstAil New City Market Lago</u>							
CANOPY &	CANOPY & INSTAIL New City Market Logo						

**NOTE:** No sign may exceed 300 square feet. A separate sign permit is required for each sign. Attach a sketch, to scale, of proposed and existing signage including types, dimensions and lettering. Attach a plot plan, to scale, showing: abutting streets, alleys, easements, driveways, encroachments, property lines, distances from existing buildings to proposed signs and required setbacks. Roof signs shall be manufactured such that no guy wires, braces or supports shall be visible.

I hereby attest that the information on this form and the attached sketches are true and accurate.


Martrat	12-1-07	Paul Hornleck	172/08
Applicant's Signature	Date	Community Development Approval	Date

(White: Community Development)

(Yellow: Applicant)

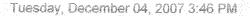
(Pink: Code Enforcement)

## City of Grand Junction GIS Zoning Map ©




SCALE 1 1,200

	100 000	
	S. Ayan Ban	

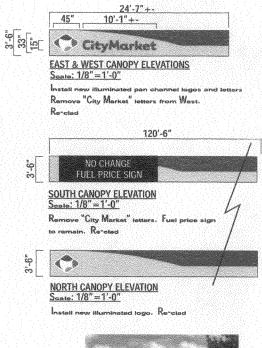










SOUTH







EAST



City Market Fuel #401 2760 Highway 50 South Grand Junction, CO



Signs should be allowed on all 4 elevations. Per Paul at City of Grend Junction. Submit "standard sign package" for review



POLE SIGN - NO CHANGE

