

## Sign Permit For Signs that DO NOT Require

a Building Permit

| A                      |
|------------------------|
| Date Submitted 11/2/09 |
| Fee \$ 2500            |
| Zone C-/               |

Public Works and Planning Department 250 North 5<sup>th</sup> Street, Grand Junction CO 81501 Tel: (970) 244-1430 FAX (970) 256-4031

| TAX SCHEDULE NO. 2945-151-12-011 BUSINESS NAME Wind shield Engress STREET ADDRESS 685 W. Burning #101 PROPERTY OWNER LOW HOTChlorn OWNER ADDRESS   | CONTRACTOR The Sign Hallsey LICENSE NO. 2198506  ADDRESS 1048 Deschprencient A109 TELEPHONE 241-6400 CONTACT PERSON Larry |  |
|--|---|--|
| [ ] 4. FREE-STANDING 2 Traffic Lanes - 0.75 Squar  | oot of Building Facade<br>near Foot of Building Facade  |  |
| [🔀 Existing Externally or Internally Illuminated – No Change in Electrical Service [ ] Non-Illuminated   |   |  |
| (1-4) Area of Proposed Sign: Square Feet (1-3) Building Façade: Linear Feet (4) Street Frontage: Linear Feet (2-4) Height to Top of Sign: Feet   | Building Facade Direction: North South East West Name of Street:   Clearance to Grade: 10 Feet                            |  |
| EXISTING SIGNAGE TYPE & SQUARE FOOTAGE:  | FOR OFFICE USE ONLY   |  |
| There wall 56 9  | Sq. Ft. Signage Allowed on Parcel:  |  |
| Free- clansling 54   | Sq. Ft. 345×2 Building <u>690</u> Sq. Ft.   |  |
| S  | iq. Ft. 602 NT Free-Standing 496,5 Sq. Ft.  |  |
| Total Existing:S   | Sq. Ft. Total Allowed: <u>690</u> Sq. Ft.   |  |
| COMMENTS:  |   |  |
| <b>NOTE:</b> No sign may exceed 300 square feet. A separate sign permit is required for each sign. Attach a sketch, to scale, of proposed and existing signage including types, dimensions and lettering. Attach a plot plan, to scale, showing: abutting streets, alleys, easements, driveways, encroachments, property lines, distances from existing buildings to proposed signs and required setbacks. Roof signs shall be manufactured such that no guy wires, braces or supports shall be visible. |   |  |
| I hereby attest that the information on this form and the attached sketches are true and accurate.   |   |  |
| Applicant's Signature Date   | Planning Approval Date  |  |
| Apprount 5 dignature 5 dite  | i idining/i ippi ordi.  |  |

(White: Planning) (Yellow: Neighborhood Services) (Pink: Applicant)



## Sign Permit For Signs that DO NOT Require a Building Permit

| Date Submitted 12/2/09 |
|------------------------|
| Fee \$ _5              |
| Zone <u><i>C-/</i></u> |


Public Works and Planning Department 250 North 5<sup>th</sup> Street, Grand Junction CO 81501 Tel: (970) 244-1430 FAX (970) 256-4031


| [ ] 4. FREE-STANDING 2 Traffic Lanes - 0.75 Square   | oot of Building Facade<br>inear Foot of Building Facade  |  |  |
|--|--|--|--|
| [X] Existing Externally or Internally Illuminated – No Chan  |  |  |  |
| (1-4) Area of Proposed Sign: 24 Square Feet (1-3) Building Façade: 357 345 Linear Feet (4) Street Frontage: 662 Linear Feet (2-4) Height to Top of Sign: 14 Feet   | Building Facade Direction: (North) South East West  Name of Street:   Clearance to Grade: Feet                               |  |  |
| Sign A Plushwall 24  | FOR OFFICE USE ONLY  Signage Allowed on Parcel:  Sq. Ft.  Sq. Ft.  Building 690 Sq. Ft.  Sq. Ft.  Total Allowed: 690 Sq. Ft. |  |  |
| COMMENTS:  |  |  |  |
| <b>NOTE:</b> No sign may exceed 300 square feet. A separate sign permit is required for each sign. Attach a sketch, to scale, of proposed and existing signage including types, dimensions and lettering. Attach a plot plan, to scale, showing: abutting streets, alleys, easements, driveways, encroachments, property lines, distances from existing bulldings to proposed signs and required setbacks. Roof signs shall be manufactured such that no guy wires, braces or supports shall be visible. |  |  |  |
| I hereby attest that the information on this form and the attached sketches are true and accurate.    Larry & Bowler   12-1-09   Applicant's Signature   Date   Planning Approval   Date   |  |  |  |
| Applicant's Signature Date   | Planning Approval Date   |  |  |

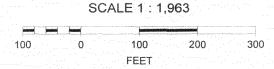
(Yellow: Neighborhood Services) (Pink: Applicant) (White: Planning)

## City of Grand Junction GIS City Map ©

685 W. Gunstion









Windskield Expresse 685 W. Gunnison

Bindahueld Epipeear 4 Forge

B LEC 685 W. Sunnison

La LC Logar