

Public Works and Planning Department 250 North 5th Street, Grand Junction CO 81501 Tel: (970) 244-1430 FAX (970) 256-4031 Sign Permit

For Signs that DO NOT Require a Building Permit

Date Submitted Fee \$ 25^{42}	Unlog
Zone	·····

BUSINESS NAME <u>Enpos</u> STREET ADDRESS <u>759</u> Holiyon PROPERTY OWNER <u>759</u> Horigon LLC	CONTRACTOR The Sign Stalling LICENSE NO. 2198506 ADDRESS 1048 Independent A-109 TELEPHONE 241-6400 CONTACT PERSON Farry	
 [>] 1. FLUSH WALL 2 Square Feet per Linear Foot of Building Façade 2 Square Feet per Linear Foot of Building Facade 3. PROJECTING 4. FREE-STANDING 2 Square Feet per each Linear Foot of Building Facade 2 Traffic Lanes - 0.75 Square Feet x Street Frontage 4 or more Traffic Lanes - 1.5 Square Feet x Street Frontage 		
Existing Externally or Internally Illuminated – No Change in Electrical Service [] Non-Illuminated		
(1-4) Area of Proposed Sign: Square Feet (1-3) Building Façade: Linear Feet Building Façade Direction: North South East West (4) Street Frontage: Linear Feet Name of Street: Horizon (2-4) Height to Top of Sign: Feet Clearance to Grade: Feet		
EXISTING SIGNAGE TYPE & SQUARE FOOTAGE:	FOR OFFICE USE ONLY	
<u>Huhlwall</u> 1/3 So <u>Free Transling</u> 444 So So So Total Existing: 157 So	q. Ft.Building 230 Sq. Ft.q. Ft.Free-Standing 225 Sq. Ft.	
COMMENTS: Units NAO-tearing Out wan 50\$ allowed for the		

NOTE: No sign may exceed 300 square feet. A separate sign permit is required for each sign. Attach a sketch, to scale, of proposed and existing signage including types, dimensions and lettering. Attach a plot plan, to scale, showing: abutting streets, alleys, easements, driveways, encroachments, property lines, distances from existing buildings to proposed signs and required setbacks. Roof signs shall be manufactured such that no guy wires, braces or supports shall be visible.

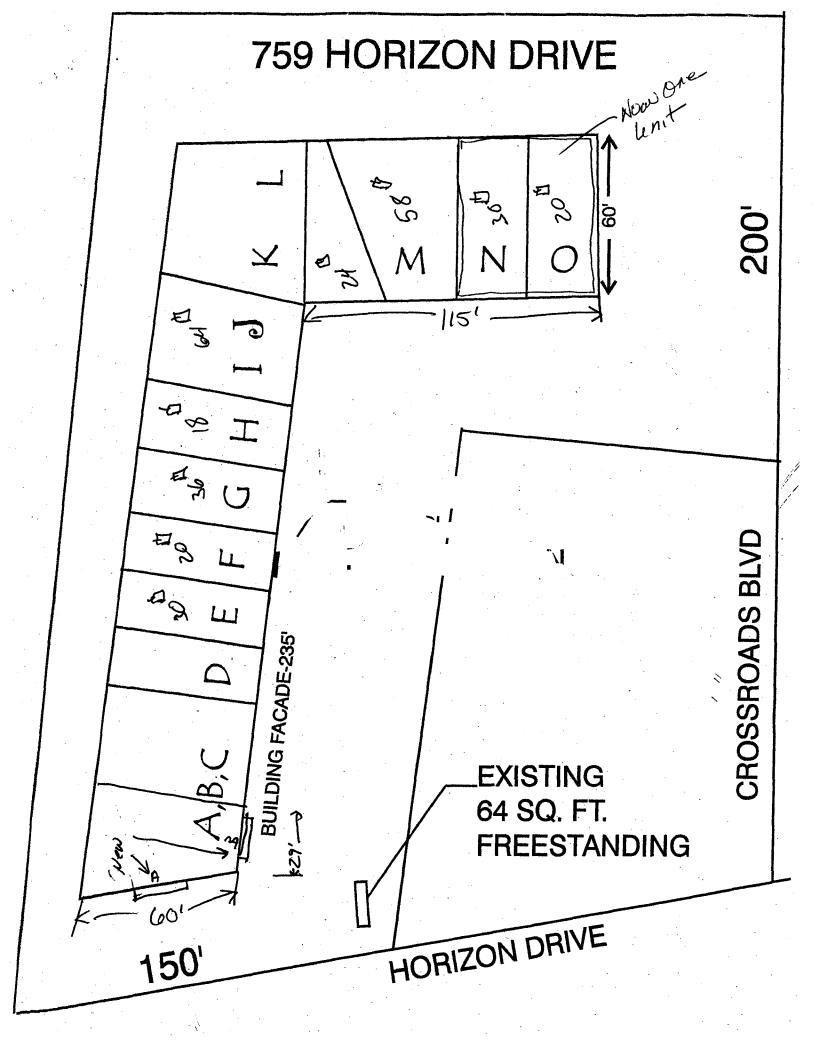
I hereby attest that the information on this form and the attached sketches are true and accurate.

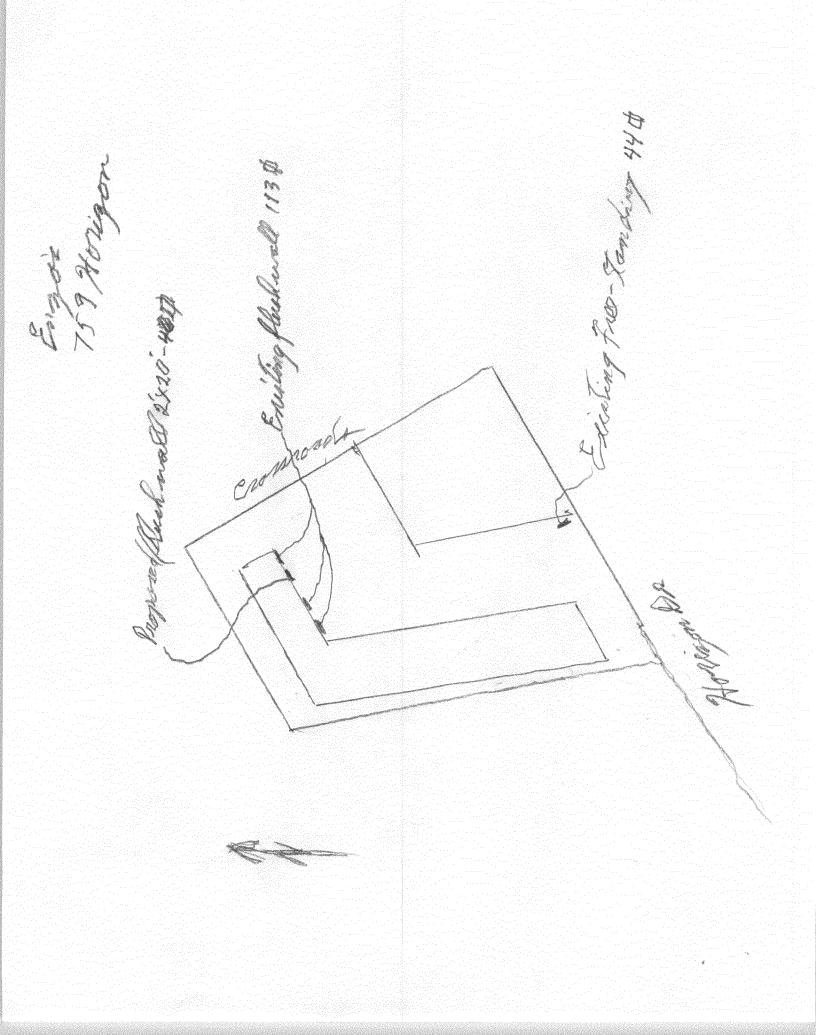
Jarry & Bowter Planning Approval **Applicant's Signature** Date Date

(White: Planning)

(Yellow: Neighborhood Services)

(Pink: Applicant)






50. Ø QUI 0 Composed D 3 1 -


City of Grand Junction GIS City Map ©

Engere 759 Horizen

Respond flam wall 2×20 + 40 \$







Ealding Free-Standing