

Sign Permit For Signs that DO NOT Require

a Building Permit

Date Submitted _	7//3/09
Fee \$2	5.00 '
Zone <u>C-</u>	

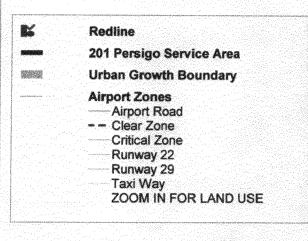
Public Works and Planning Department 250 North 5th Street, Grand Junction CO 81501 Tel: (970) 244-1430 FAX (970) 256-4031

pd #34014

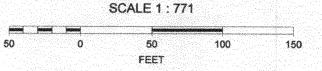
TAX SCHEDULE NO. 2943-073-00-110 BUSINESS NAME Grand Valley Auto STREET ADDRESS 2800 North Ave PROPERTY OWNER REL Properties OWNER ADDRESS Same	contractor Platinum Sign LICENSE NO. ZO91305 ADDRESS 2916 I-708 TELEPHONE 248-9677 CONTACT PERSON Mike	
 1. FLUSH WALL 2. ROOF 3. PROJECTING 4. FREE-STANDING 2. Square Feet per Linear Foot of Building Facade 3. Square Feet per each Linear Foot of Building Facade 4. Traffic Lanes - 0.75 Square Feet x Street Frontage 4. or more Traffic Lanes - 1.5 Square Feet x Street Frontage 		
[] Existing Externally or Internally Illuminated – No Change in Electrical Service [] Non-Illuminated		
(1-4) Area of Proposed Sign: 130 Square Feet (1-3) Building Façade: 40 Linear Feet (4) Street Frontage: 115 Linear Feet (2-4) Height to Top of Sign: 30 Feet	Building Facade Direction: North South East West Name of Street: North Ave Clearance to Grade: 14 Feet	
EXISTING SIGNAGE TYPE & SQUARE FOOTAGE:	FOR OFFICE USE ONLY	
None	Sq. Ft. Signage Allowed on Parcel:	
	Sq. Ft. 2×40 Building 80 Sq. Ft. Sq. Ft. 15×11 Free-Standing 172.50 Sq. Ft.	
	, and installing these on existing	
NOTE: No sign may exceed 300 square feet. A separate sign permit is required for each sign. Attach a sketch, to scale, of proposed and existing signage including types, dimensions and lettering. Attach a plot plan, to scale, showing: abutting streets, alleys, easements, driveways, encroachments, property lines, distances from existing buildings to proposed signs and required setbacks. Roof signs shall be manufactured such that no guy wires, braces or supports shall be visible. I hereby attest that the information on this form and the attached sketches are true and accurate. 7-13-09 Applicant's Signature Date Planning Approval Date		
Sq. Ft. Total Existing: Sq. Ft. Total Allowed: Total Allow		

(White: Planning) (Yellow: Neighborhood Services) (Pink: Applicant)

City of Grand Junction GIS Zoning Map ©










January 1985 Committee Com

CARANTO SALCEN SECOSOS SONOS SECOSOS





2916 Hwy. 58.24 Grand Junction, CO 81504 (970)248-9677

RESIDENCE PROTALLATION MAINTENANCE PRINT WHILE THE RETURNING

THE STREET WE PROVIDE IT HE IS THE PROPERTY OF PLANES SEE OF MY WALKENING USE OF SMILL IN SHOUL OF MAT IS PROPERTY.

(L) Underwriters lac.