

Sign Permit For Signs that DO NOT Require

a Building Permit

Date Submitted 7-21-09
Fee \$ 250
Zone <u>B-/</u>


(Pink: Applicant)

Public Works and Planning Department 250 North 5th Street, Grand Junction CO 81501 Tel: (970) 244-1430 FAX (970) 256-4031

(White: Planning)

TAX SCHEDULE NO. 2945-111-33-005 BUSINESS NAME W.C. COUNSELING STREET ADDRESS 2139 N. 1214 #9 PROPERTY OWNER GUTH / MYER OWNER ADDRESS SAME	CONTRACTOR BUO'S SIONS LICENSE NO. 2090/13 ADDRESS 1040 PITICIN TELEPHONE 245-7700 CONTACT PERSON BUO TREVISS			
1. FLUSH WALL 2 Square Feet per Linear Foot of Building Façade 2 Square Feet per Linear Foot of Building Facade 3 PROJECTING 5 Square Feet per each Linear Foot of Building Facade 5 Traffic Lanes - 0.75 Square Feet x Street Frontage 6 or more Traffic Lanes - 1.5 Square Feet x Street Frontage				
[] Existing Externally or Internally Illuminated – No Change in Electrical Service				
(1-4) Area of Proposed Sign:				
EXISTING SIGNAGE TYPE & SQUARE FOOTAGE:	FOR OFFICE USE ONLY ALL FI - 2001 - 162 Sq. Ft. Signage Allowed on Parcel:			
	Sq. Ft. Building Sq. Ft.			
	Sq. Ft. Sq. Ft. Total Allowed: Sq. Ft. Sq. Ft.			
COMMENTS: REPLACE EXSTING SIGN SAME SIZE Sign parkage: 15 9 yearin				
NOTE: No sign may exceed 300 square feet. A separate sign permit is required for each sign. Attach a sketch, to scale, of proposed and existing signage including types, dimensions and lettering. Attach a plot plan, to scale, showing: abutting streets, alleys, easements, driveways, encroachments, property lines, distances from existing buildings to proposed signs and required setbacks. Roof signs shall be manufactured such that no guy wires, braces or supports shall be visible. I hereby attest that the information on this form and the attached sketches are true and accurate.				
Applicant's Signature Date	Mundy Surv 1/22/09 Planning Approval Date			

(Yellow: Neighborhood Services)

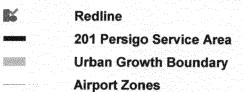


Western Colorado Counseling Center


2, x 3,-0,

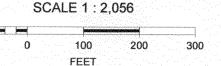
City of Grand Junction GIS Zoning Map ©

15 \$ Frushwan



- ----Airport Road
- -- Clear Zone
- ----Critical Zone
- Runway 22
- Runway 29
- Taxi Way
 - ZOOM IN FOR LAND USE









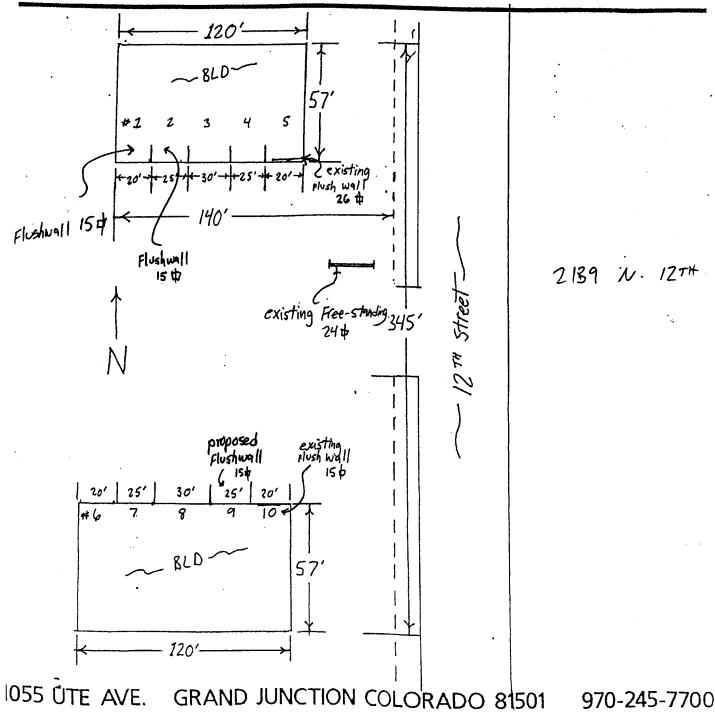
$S_{\text{IGN}}\,P_{\text{ERMIT}}$

Community Development Department 250 North 5th Street

Permit No.		
	d 2-24-03	
FEE \$ <u>25</u>	.00	:
Tax Schedule	2945-111-33-	005
7 00		

Grand Junction, (970) 244-1430		Tax Schedule 2945 - 111 - 33 - 00 5 Zone
BUSINESS NAME LOGN YX M STREET ADDRESS 2139 127 PROPERTY OWNER Pete Mille OWNER ADDRESS	# street	CONTRACTOR Bud's Signs LICENSE NO. 2030106 ADDRESS 1055 ute TELEPHONE NO. 245-7768
Face Change Only (2.3 & 4): [] 2. ROOF 2 [] 3. FREE-STANDING 2 4 4 [] 4. PROJECTING 0. [] Existing Externally or Internally Illuming (1 - 4) Area of Proposed Sign 15 (1,2,4) Building Facade 120 Linea (1 - 4) Street Frontage 345 Linear	Square Feet per Linea Traffic Lanes - 0.75 S or more Traffic Lanes 5 Square Feet per each nated - No Change it Square Feet r Feet Feet	
(2,3,4) Height to Top of Sign /2 Existing Signage/Type:	Feet Clearance to Gr	● FOR OFFICE USE ONLY ●
Flush wall 15+, 15+, 15+, 26+	71 Sq	. Ft. Signage Allowed on Parcel: N 12 th St
Free-standing	24 sq	Building Sq. Ft. Free-Standing Sq. Ft.
Total Existing:	95 sq	. Ft. Total Allowed: Sq. Ft.
NOTE: No sign may exceed 300 square proposed and existing signage including t	e feet. A separate sypes, dimensions, le	sign permit is required for each sign. Attach a sketch of extering, abutting streets, alleys, easements, property lines, guy wires, braces or supports shall be visible.
Ambientia Simeture	$\frac{2-24-03}{\text{Date}} \frac{2}{\text{Co}}$	M/18he Magne 2/24/03
Applicant's Signature (White: Community Development)	(Canary: A	Applicant) (Pink: Code Enforcement)





CLOAN!/ Mortgage

970-245-7700



