

## SIGN CLEARANCE

Community Development Department 250 North 5<sup>th</sup> Street Grand Junction CO 81501 (970) 244-1430

Clearance No.	
Date Submitted 7/13/09	
Fee \$ 25	
Zone L-1	

TAY COURDING	CONTENT A CO	CORTON SIGN	
TAX SCHEDULE	CONTRAC' LICENSE N	MAICA -C M K - C	
BUSINESS NAME	RIMROCK ADDRESS		
STREET ADDRESS		010000000000000000000000000000000000000	116
PROPERTY OWNER OWNER ADDRESS	TELEPHON CONTACT		-XC
SHIPTING SHIPTING	CONTINET	ROWNIELIUS	
1. FLUSH WALL	2 Square Feet per Linear Foot of F		or!
2. ROOF	2 Square Feet per Linear Foot of F	_	9/1
[ ] 3. FREE-STANDING	2 Traffic Lanes - 0.75 Square Feet 4 or more Traffic Lanes - 1.5 Square	- ////- //	
[ ] 4. PROJECTING	0.5 Square Feet per each Linear Fo		
[ ] 5. OFF-PREMISE	See #3 Spacing Requirements; No	t > 300 Square Feet or < 15 Square Feet	
[ ] Externally Illuminated	2 Internally Illuminated	127[ Non-Illuminated	
	ab .		
(1 - 5) Area of Proposed Sign:		THOUT SOE	7
(1,2,4) Building Façade:			125
(1-4) Street Frontage: 400	Linear Feet Name of Street:		
(2 - 5) Height to Top of Sign:		e: Feet HAYKUNI	, <i>O</i>
(5) Distance from all Existing	Off-Premise Signs within 600 Feet:	reel /7/1/1/JOG	0
	Į.		
EXISTING SIGNAGE/TYPE & SQ REMOVE 26 WA/	UARE FOOTAGE: Sq. Ft.	FOR OFFICE USE ONLY Signage Allowed on Parcel for ROW:	
EXISTING SIGNAGE/TYPE & SQ			sq. Ft.
EXISTING SIGNAGE/TYPE & SQ	Sq. Ft.	Signage Allowed on Parcel for ROW:  Building S	eq. Ft.
REMOVE 26 WA	Sq. FtSq. Ft.	Signage Allowed on Parcel for ROW:  Building S	q. Ft.
REMOVE 26 MAN	Sq. Ft.  Sq. Ft.  Sq. Ft.	Signage Allowed on Parcel for ROW:  Building S  Free-Standing S	q. Ft.
REMOVE 26 WA	Sq. Ft.  Sq. Ft.  Sq. Ft.	Signage Allowed on Parcel for ROW:  Building S  Free-Standing S	q. Ft.
REMOVE 26 MAN	Sq. Ft.  Sq. Ft.  Sq. Ft.	Signage Allowed on Parcel for ROW:  Building S  Free-Standing S	q. Ft.
COMMENTS: MAGE  NOTE: No sign may exceed 300 squ	Sq. Ft. Sq. Ft. Sq. Ft. Sq. Ft. Sq. Ft. Otal Existing: DSS Sq. Ft. Sq. Ft. Apple TOTAL PROPERTY Square feet. A separate sign clearance is required.	Signage Allowed on Parcel for ROW:  Building S  Free-Standing S  Total Allowed: S  SEED SOO  ired for each sign. Attach a sketch, to scale, of pro-	eq. Ft.
COMMENTS: Mage  NOTE: No sign may exceed 300 squ and existing signage including types,	Sq. Ft.  Sq. Ft.  Sq. Ft.  Sq. Ft.  Sq. Ft.  Otal Existing: Sq. Ft.  All TOTAL Plane  Day of the state of the	Signage Allowed on Parcel for ROW:  Building S  Free-Standing S  Total Allowed: S  ired for each sign. Attach a sketch, to scale, of proan, to scale, showing: abutting streets, alleys, ease	eq. Ft.
COMMENTS:  NOTE: No sign may exceed 300 squand existing signage including types, driveways, encroachments, property	Sq. Ft.  Sq. Ft.  Sq. Ft.  Sq. Ft.  Sq. Ft.  Otal Existing: Sq. Ft.  All TOTAL Plane  Day of the state of the	Signage Allowed on Parcel for ROW:  Building S  Free-Standing S  Total Allowed: S  ired for each sign. Attach a sketch, to scale, of proan, to scale, showing: abutting streets, alleys, ease proposed signs and required setbacks. A SEPA	eq. Ft.
COMMENTS:  NOTE: No sign may exceed 300 squand existing signage including types, driveways, encroachments, property  PERMIT FROM THE BUILDING	Sq. Ft.  Sq. Ft.  Sq. Ft.  Sq. Ft.  Sq. Ft.  Otal Existing: Sq. Ft.  All TOTAL OLUMBER  Date feet. A separate sign clearance is required in the separate sign clearance in the separate sign clearance is required in the separate sign clearance in the separate sign clearance is required in the separate sign clearance in the separate sign clearance is required in the separate sign clearance in the separate sign clearance is required in the separate sign clearance in the separate sign clearance is required in the separate sign clearance in the separate sign clearance is required in the separate sign clearance in the separate sign clearance is required in the separate sign clearance in the separate sign clearance is required in the separate sign clearance in the separate sign clearance is required in the separate sign clearance is required in the separate sign clearance in the s	Signage Allowed on Parcel for ROW:  Building S  Free-Standing S  Total Allowed: S  ired for each sign. Attach a sketch, to scale, of proan, to scale, showing: abutting streets, alleys, ease proposed signs and required setbacks. A SEPA	eq. Ft.
COMMENTS:  NOTE: No sign may exceed 300 squand existing signage including types, driveways, encroachments, property  PERMIT FROM THE BUILDING	Sq. Ft.  Sq. Ft.  Sq. Ft.  Sq. Ft.  Sq. Ft.  Sq. Ft.  Otal Existing: Sq. Ft.  And Sq. Ft.  Sq. Ft.  Sq. Ft.  And Sq. Ft.  Sq. Ft.  And Sq. Ft.  Sq. Ft.  Sq. Ft.  And Sq. Ft.  Sq. Ft.  Sq. Ft.  And Sq. Ft.  Sq. Ft.  And Sq. Ft.  Sq. Ft.  Sq. Ft.  And Sq. Ft.  Sq. Ft.  Sq. Ft.  And Sq. Ft.	Signage Allowed on Parcel for ROW:  Building S  Free-Standing S  Total Allowed: S  ired for each sign. Attach a sketch, to scale, of proan, to scale, showing: abutting streets, alleys, ease proposed signs and required setbacks. A SEPA	eq. Ft.
COMMENTS:  NOTE: No sign may exceed 300 squand existing signage including types, driveways, encroachments, property  PERMIT FROM THE BUILDING	Sq. Ft.  And	Signage Allowed on Parcel for ROW:  Building S  Free-Standing S  Total Allowed: S  and for each sign. Attach a sketch, to scale, of proposed signs and required setbacks. A SEPA Separate and accurate.	eq. Ft.
COMMENTS:  NOTE: No sign may exceed 300 squand existing signage including types, driveways, encroachments, property  PERMIT FROM THE BUILDING	Sq. Ft.  And	Signage Allowed on Parcel for ROW:  Building S  Free-Standing S  Total Allowed: S  ired for each sign. Attach a sketch, to scale, of proan, to scale, showing: abutting streets, alleys, ease proposed signs and required setbacks. A SEPA	eq. Ft.

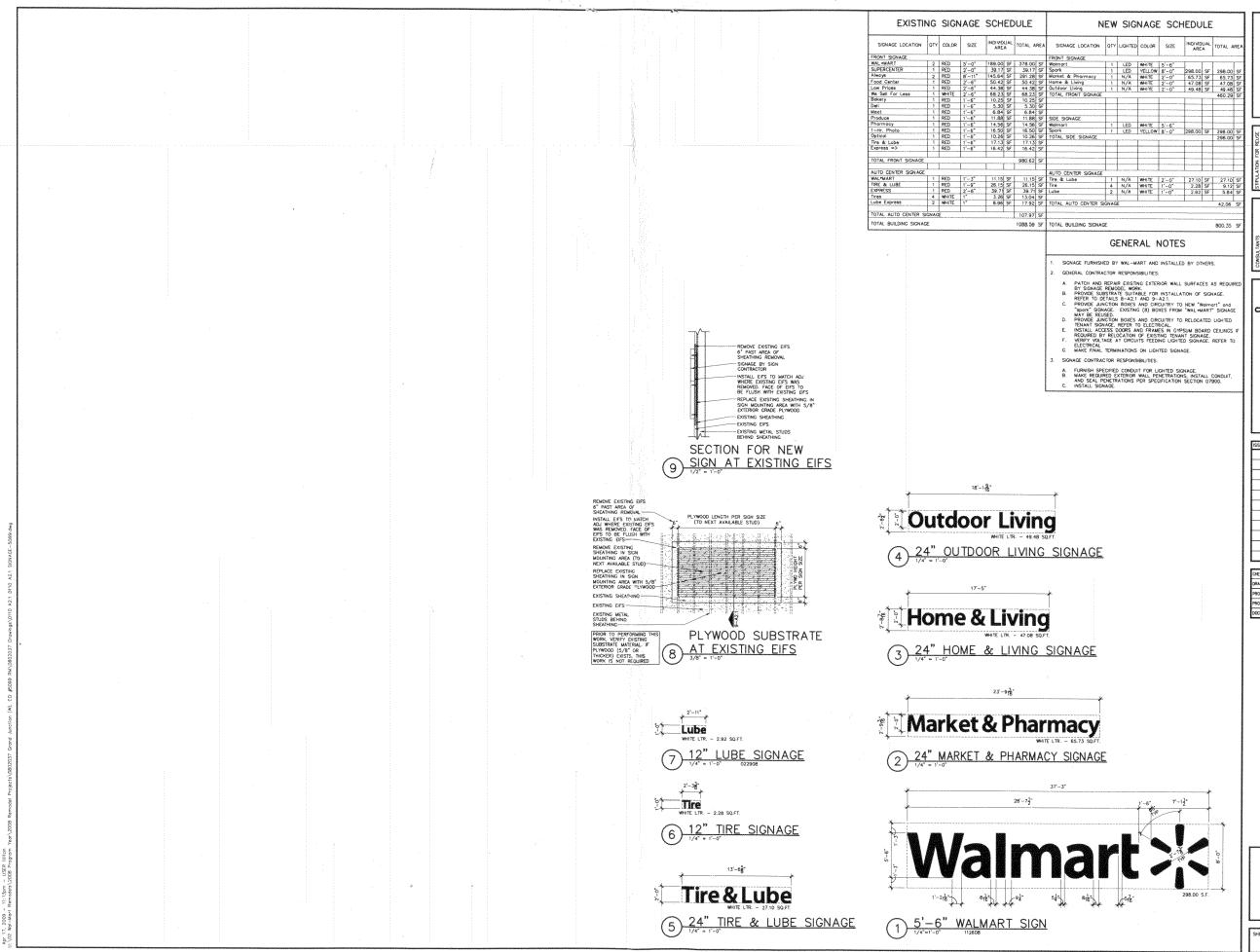


## $S_{\text{IGN}}\,C_{\text{LEARANCE}}$

Community Development Department 250 North 5<sup>th</sup> Street Grand Junction CO 81501 (970) 244-1430

Clearance No.	/ /	7
Date Submitted	1/13/09	
Fee \$		
Zone <u>C-1</u>		

TAX SCHEDULE	CONTRACT	OR GORDON SIGN
BUSINESS NAME UML//	LICENSE NO	
STREET 3545	mall Election	mult
PROPERTY OWNER	TELEPHON	ENO. 800-378-6/2/
OWNER ADDRESS	CONTACT	
34/117		Normal Carries
1. FLUSH WALL	2 Square Feet per Linear Foot of B	
2. ROOF 3. FREE-STANDING	2 Square Feet per Linear Foot of Br 2 Traffic Lanes - 0.75 Square Feet:	
[ ] 3. PREE-STANDING	4 or more Traffic Lanes - 1.5 Square	~ /////
[ ] 4. PROJECTING	0.5 Square Feet per each Linear Foo	ot of Building Facade
[ ] 5. OFF-PREMISE	See #3 Spacing Requirements; Not	> 300 Square Feet or < 15 Square Feet
[ ] Externally Illuminated	2 Internally Illuminated	12- Non-Illuminated
(1 - 5) Area of Proposed Sign: 22	963 S	
(1,2,4) Building Façade:	-	SIE SIE
(1,2,4) Building Paçade. (1 - 4) Street Frontage: 100	Linear Feet Name of Street:	
(2-5) Height to Top of Sign:		
	Off-Premise Signs within 600 Feet:	Feet THANKUNI
(3) Distance from all Existing	on Tremise organs within 000 rect.	
EXISTING SIGNAGE/TYPE & SQU	IA DE EQOTA CE.	TOP OFFICE WOR ONLY
		TOR OFFICE USE DIVIS
	JAKE FOOTAGE:	FOR OFFICE USE ONLY
REMOVE 26 WAY	Sq. Ft.	Signage Allowed on Parcel for ROW:
	, ,	
	Sq. Ft.	Signage Allowed on Parcel for ROW:  Building Sq. Ft
REMOVE 26 WAY	Sq. Ft.  Sq. Ft.  Sq. Ft.  Sq. Ft.	Signage Allowed on Parcel for ROW:  Building Sq. Ft  Free-Standing Sq. Ft
REMOVE 26 WAY	Sq. Ft.	Signage Allowed on Parcel for ROW:  Building Sq. Ft
REMOVE 26 MA/	Sq. Ft.  Sq. Ft.  Sq. Ft.  Sq. Ft.	Signage Allowed on Parcel for ROW:  Building Sq. Ft  Free-Standing Sq. Ft
REMOVE 26 WAY	Sq. Ft.	Signage Allowed on Parcel for ROW:  Building Sq. Ft  Free-Standing Sq. Ft  Total Allowed: Sq. Ft
REMOVE 26 MA/	Sq. Ft.	Signage Allowed on Parcel for ROW:  Building Sq. Ft  Free-Standing Sq. Ft
COMMENTS: IMAGE  TO  TO  COMMENTS: IMAGE  TO  TO  TO  TO  TO  TO  TO  TO  TO  T	Sq. Ft. Tal Existing: Sq. Ft.	Signage Allowed on Parcel for ROW:  Building Sq. Ft Free-Standing Sq. Ft Total Allowed: Sq. Ft
COMMENTS: The Walk NOTE: No sign may exceed 300 square	Sq. Ft.  Ital Existing: DSS Sq. Ft.  Sq. Ft.  Sq. Ft.  Sq. Ft.  Sq. Ft.	Signage Allowed on Parcel for ROW:  Building Sq. Ft  Free-Standing Sq. Ft  Total Allowed: Sq. Ft
COMMENTS: To COMMENTS: What Was and existing signage including types, ddriveways, encroachments, property li	Sq. Ft.  Sq. Ft.  Sq. Ft.  Sq. Ft.  Sq. Ft.  Sq. Ft.  Interpolar sequing sequi	Signage Allowed on Parcel for ROW:  Building Sq. Ft  Free-Standing Sq. Ft  Total Allowed: Sq. Ft  SQL SQL  red for each sign. Attach a sketch, to scale, of proposen, to scale, showing: abutting streets, alleys, easemen proposed signs and required setbacks. A SEPARAT
COMMENTS: To COMMENTS: What Was and existing signage including types, ddriveways, encroachments, property li	Sq. Ft.  Sq. Ft.  Sq. Ft.  Sq. Ft.  Sq. Ft.  Sq. Ft.  Ital Existing: Sq. Ft.  Ital Existing: Sq. Ft.  Sq. Ft.  Sq. Ft.  Sq. Ft.  Sq. Ft.  All Existing: Sq. Ft.  Sq. Ft.  All Existing: Sq. Ft.  Sq. Ft.  All Existing: Sq. Ft.  All Existence Sq. Ft.  All	Signage Allowed on Parcel for ROW:  Building Sq. Ft  Free-Standing Sq. Ft  Total Allowed: Sq. Ft  SQL SQL  red for each sign. Attach a sketch, to scale, of proposen, to scale, showing: abutting streets, alleys, easemen proposed signs and required setbacks. A SEPARAT
COMMENTS: July  NOTE: No sign may exceed 300 squa and existing signage including types, ddriveways, encroachments, property li PERMIT FROM THE BUILDING	Sq. Ft.  Sq. Ft.  Sq. Ft.  Sq. Ft.  Sq. Ft.  Sq. Ft.  Interpolar sequing sequi	Signage Allowed on Parcel for ROW:  Building Sq. Ft  Free-Standing Sq. Ft  Total Allowed: Sq. Ft  SED SOO  red for each sign. Attach a sketch, to scale, of proposen, to scale, showing: abutting streets, alleys, easemen proposed signs and required setbacks. A SEPARAT
COMMENTS: July  NOTE: No sign may exceed 300 squa and existing signage including types, ddriveways, encroachments, property li PERMIT FROM THE BUILDING	Sq. Ft.  Interpretation of the state of th	Signage Allowed on Parcel for ROW:  Building Sq. Ft  Free-Standing Sq. Ft  Total Allowed: Sq. Ft  SED SOO  red for each sign. Attach a sketch, to scale, of proposen, to scale, showing: abutting streets, alleys, easemen proposed signs and required setbacks. A SEPARAT
COMMENTS: July  NOTE: No sign may exceed 300 squa and existing signage including types, d driveways, encroachments, property li PERMIT FROM THE BUILDING	Sq. Ft.  Interpretation of the state of th	Signage Allowed on Parcel for ROW:  Building Sq. Ft  Free-Standing Sq. Ft  Total Allowed: Sq. Ft  SED SOO  red for each sign. Attach a sketch, to scale, of proposen, to scale, showing: abutting streets, alleys, easemen proposed signs and required setbacks. A SEPARAT







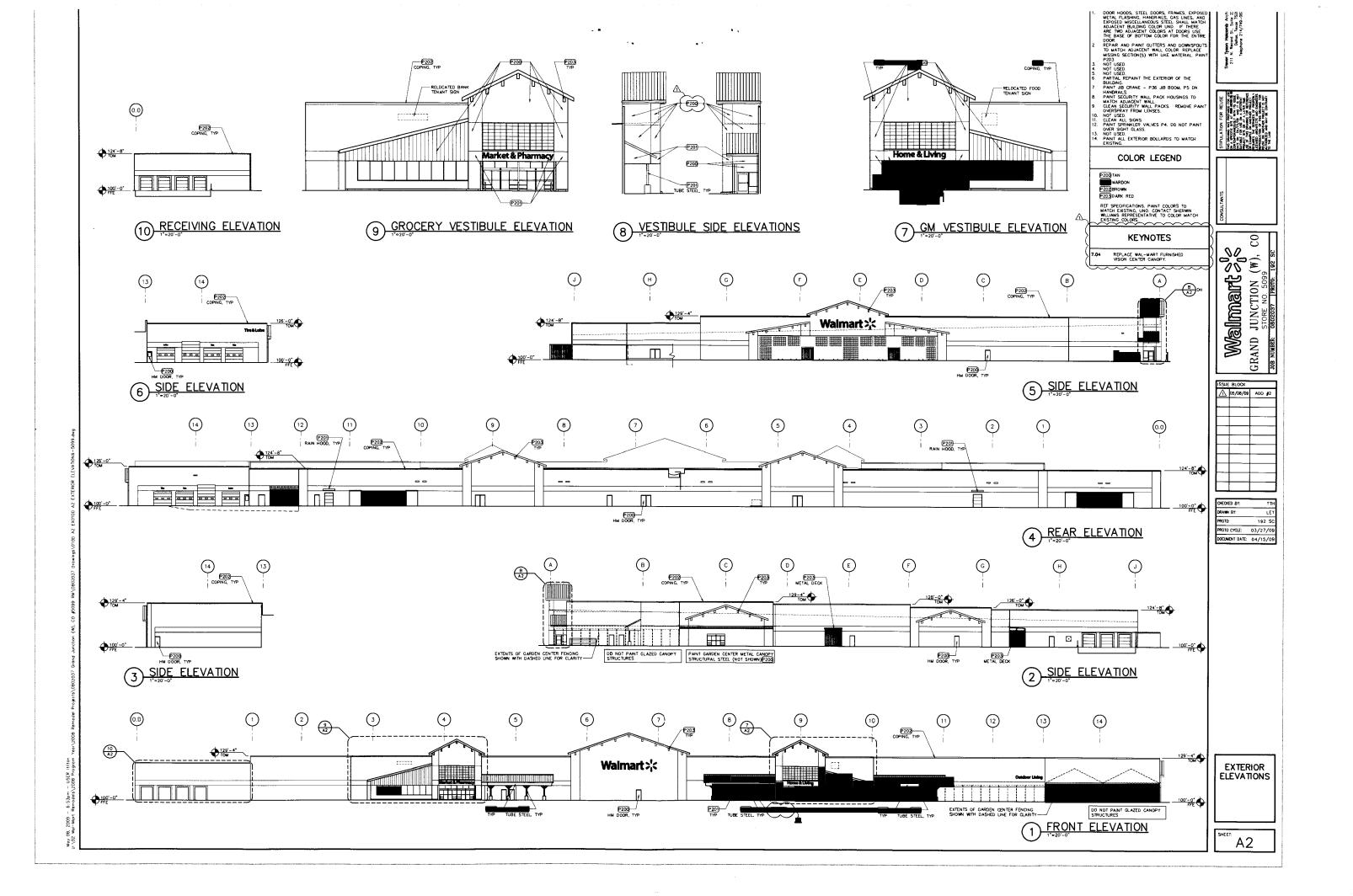
Wallmarts  $^0$ C GRAND JUNCTION (W), CO STORE NO SOOR 182 SC

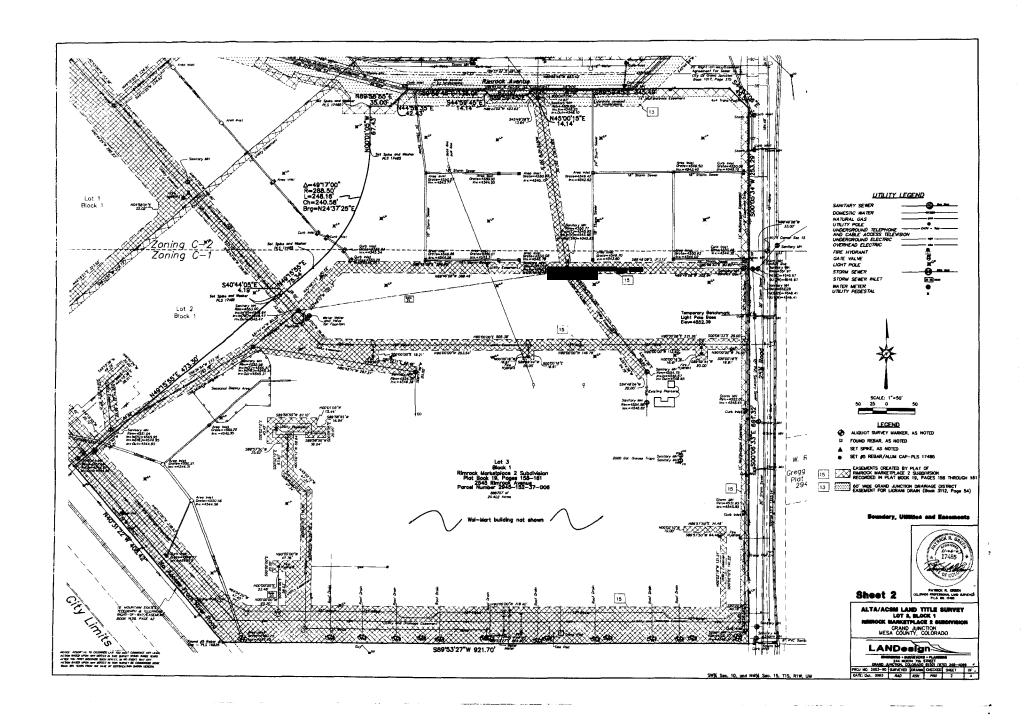


CHECKED BY:	TTH
DRAWN BY:	LET
PROTO:	192 SC
PROTO CYCLE:	03/27/09
DOCUMENT DATE:	04/15/09
	· · · · · · · · · · · · · · · · · · ·

SIGNAGE

A2.1





# KENNY KLING



### Sign Permit

Community Development Department 250 North 5th Street Grand Junction CO 81501

Permit No.	
Date Submitted 71/3/09	
Fee \$	
Zone <u>C-1</u>	

` ,	130 FAX (9/0) 250-4031		-40)	
TAX SCHEDULE		CONTRACTOR 4	OBON S16	in
BUSINESS NAME	Time	LICENSE NO	115009-81	373
STREET ADDRESS 2545	KINWOCK	ADDRESS	30 W 9 K	AUE
PROPERTY OWNER //////	ART SAME	TELEPHONE NO. 2	00-323-61	3/X 2/d
OWNER ADDRESS	SAME.	CONTACT PERSON	KENNIJ K	1/N8
1 1. FLUSH WALL Face change only on items 2, 3 & 4	2 Square Feet per Lines	ar Foot of Building Faça	de	•
[ ] 2. ROOF	2 Square Feet per Lines	ar Foot of Building Faca	de	
[ ] 3. FREE-STANDING	2 Traffic Lanes - 0.75	Square Feet x Street Fro	ntage	
[ ] 4. PROJECTING		es - 1.5 Square Feet x Str ch Linear Foot of Buildir		
[ ] Existing Externally or Internally	y Illuminated – No Change i	in Electrical Service	Non-Illumi	nated
(1 - 4) Area of Proposed Sign (1,2,4) Building Façade (1,2,4) Street Frontage (2 - 4) Height to Top of Sign:	Linear Feet FR	CONT ELEV rance to Grade: 8 +	ET FARK - Feet	emacy.
EXISTING SIGNAGE/TYPE:	,		● FOR OFFICE USE	ONLY ●
EXISTING SIGNAGE/TYPE:	,		• FOR OFFICE USE  Allowed on Parcel:	ONLY •
EXISTING SIGNAGE/TYPE:			Allowed on Parcel:	ONLY ●  Sq. Ft.
EXISTING SIGNAGE/TYPE:		Sq. Ft. Signage	Allowed on Parcel:	
KEMOVE 26 WAI	ner	Sq. Ft. Signage A. Sq. Ft. Sq. Ft.	Allowed on Parcel:  Building	Sq. Ft.
KEMOVE 26 WAI	al Existing	Sq. Ft. Signage A. Sq. Ft. Sq. Ft.	Allowed on Parcel:  Building  Free-Standing	Sq. Ft. Sq. Ft. Sq. Ft.
KEMOVE 26 WAI	al Existing	Sq. Ft. Signage A. Sq. Ft. Sq. Ft.	Allowed on Parcel:  Building  Free-Standing  Total Allowed:	Sq. Ft. Sq. Ft. Sq. Ft.
KEMOVE 26 WAI	al Existing	Sq. Ft. Signage A. Sq. Ft. Sq. Ft.	Allowed on Parcel:  Building  Free-Standing  Total Allowed:	Sq. Ft. Sq. Ft. Sq. Ft.
COMMENTS: THAT LAND NOTE: No sign may exceed 300 squa	al Existing OS  WGF  TOTAL PROP	Sq. Ft. Sq. Ft. Sq. Ft. Sq. Ft.  OOSED Of anit is required for each signals.	Allowed on Parcel:  Building  Free-Standing  Total Allowed:  Journal Attach a sketch, to	Sq. Ft. Sq. Ft. Sq. Ft. Sq. Ft. sq. Ft.
COMMENTS: THAT WALL  NOTE: No sign may exceed 300 squa and existing signage including types, di	al Existing OS  WGF  TOTAL PROP  The feet. A separate sign perm mensions and lettering. Attack	Sq. Ft. Sq. Ft. Sq. Ft. Sq. Ft.  DOSED Of anit is required for each sigh a plot plan, to scale, she	Allowed on Parcel:  Building  Free-Standing  Total Allowed:  gn. Attach a sketch, to owing: abutting streets,	Sq. Ft. Sq. Ft. Sq. Ft. Sq. Ft. scale, of proposed alleys, easements,
COMMENTS: THAT LAND NOTE: No sign may exceed 300 squa and existing signage including types, di driveways, encroachments, property li	al Existing OSS  WGF  TOTAL PROP  are feet. A separate sign perm mensions and lettering. Attack nes, distances from existing b	Sq. Ft.  Sq. Ft.  Sq. Ft.  Sq. Ft.  onit is required for each sight a plot plan, to scale, shouldings to proposed sign	Allowed on Parcel:  Building  Free-Standing  Total Allowed:  gn. Attach a sketch, to owing: abutting streets,	Sq. Ft. Sq. Ft. Sq. Ft. Sq. Ft. scale, of proposed alleys, easements,
COMMENTS: The Comments of the	al Existing OSS  ANGE  TOTAL PROPERTY OF THE P	Sq. Ft. Sq. Ft. Sq. Ft. Sq. Ft.  onit is required for each sign a plot plan, to scale, shouldings to proposed sign e visible.	Building  Free-Standing  Total Allowed:  gn. Attach a sketch, to owing: abutting streets, as and required setback	Sq. Ft. Sq. Ft. Sq. Ft. Sq. Ft. scale, of proposed alleys, easements,
COMMENTS: THAT LAND NOTE: No sign may exceed 300 squa and existing signage including types, di driveways, encroachments, property li	al Existing OSS  ANGE  TOTAL PROPERTY OF THE P	Sq. Ft. Sq. Ft. Sq. Ft. Sq. Ft.  onit is required for each sign a plot plan, to scale, shouldings to proposed sign e visible.	Building  Free-Standing  Total Allowed:  gn. Attach a sketch, to owing: abutting streets, as and required setback	Sq. Ft. Sq. Ft. Sq. Ft. Sq. Ft. scale, of proposed alleys, easements,
COMMENTS: The Comments of the	al Existing OSS  ANGE  TOTAL PROPERTY OF THE P	Sq. Ft. Sq. Ft. Sq. Ft. Sq. Ft.  onit is required for each sign a plot plan, to scale, shouldings to proposed sign e visible.	Building  Free-Standing  Total Allowed:  gn. Attach a sketch, to owing: abutting streets, as and required setback	Sq. Ft. Sq. Ft. Sq. Ft.  Sq. Ft.  scale, of proposed alleys, easements,

(White: Community Development)

(Canary: Applicant)

(Pink: Code Enforcement)





### Sign Permit

(White: Community Development)

Community Development Department 250 North 5<sup>th</sup> Street Grand Junction CO 81501 Phone: (970) 244-1430 FAX (970) 256-4031

Permit No.	9 1
Date Submitted Fee \$	4/13/09
	-
Zone <u>a-/</u>	-

(Pink: Code Enforcement)

Applicant's Signature	Date Comm	nunity Development Approval Date
		Wendy Spun)
I hereby attest that the information on this f	form and the attached sketches an	e true and accurate.
and existing signage including types, dimens	ions and lettering. Attach a plot plistances from existing buildings	plan, to scale, showing: abutting streets, alleys, easements to proposed signs and required setbacks. Roof signs shall
		tired for each sign. Attach a sketch, to scale, of proposed
COMMENTS: If HIGH LINE	ANGE DANNO	EL DOND
		Maxilland
Total Ex	1010	Total Allowed: Sq. Ft.
	Sq. Ft.	Free-Standing Sq. Ft.
- , - , ,	Sq. Ft.	Building Sq. Ft.
KEMWE 26 MH/	Sq. Ft.	Signage Allowed on Parcel:
EXISTING SIGNAGE/TYPE:		● FOR OFFICE USE ONLY ●
(2-4) Height to Top of Sign:	Feet Clearance to	Grade: 8 + — Feet
477-2	inear Feet / KDN/T	ELEV.
(1 - 4) Area of Proposed Sign:	Square Feet	HOME & LIVING
[ ] Existing Externally or Internally Illu	minated - No Change in Elect	rical Service Non-Illuminated
[ ] 4. PROJECTING	0.5 Square Feet per each Linea	
[ ] 3. FREE-STANDING	2 Traffic Lanes - 0.75 Square 1 4 or more Traffic Lanes - 1.5	Square Feet x Street Frontage
Face change only on items 2, 3 & 4  [ ] 2. ROOF	2 Square Feet per Linear Foot	
1. FLUSH WALL	2 Square Feet per Linear Foot	of Building Façade
OWNER ADDRESS SAME	CON	TACT PERSON LANG
PROPERTY OWNER SAME	TEL	EPHONE NO 800-323-61,21 X 26
BUSINESS NAME	Din Pock	ENSE NO.
	CON	

(Canary: Applicant)



### Sign Permit

Community Development Department 250 North 5<sup>th</sup> Street Grand Junction CO 81501 Phone: (970) 244-1430 FAX (970) 256-4031

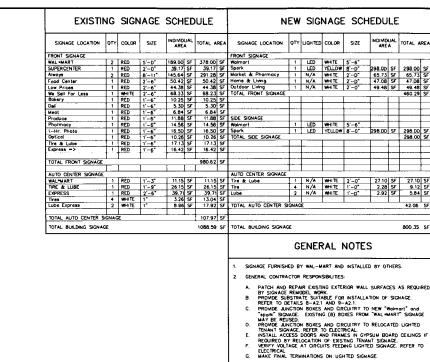
(White: Community Development)

Permit No.	
Date Submitted 1/13/159	_
Fee \$ 5	
Zone C1	_

(Pink: Code Enforcement)

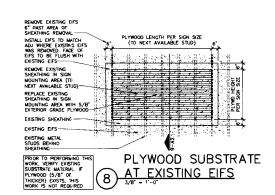
			4	
TAX SCHEDULE		CONTRA	CTOR GORDON S/	6N
BUSINESS NAME	VART.	LICENSE	NO.	
STREET ADDRESS 2545	- RIMROCA	ADDRES	is 2930 W 47	MALE
PROPERTY OWNER	an F	TELEPHO	ONE NO 900 -373-	6/2/1206
OWNER ADDRESS	AME	•	CT PERSON / FAMILES	LING
			12/11/1	<del></del>
1. FLUSH WALL Face change only on items 2, 3 & 4	2 Square Feet per L	inear Foot of Bu	ıilding Façade	
[ ] 2. ROOF	2 Square Feet per L		•	
[ ] 3. FREE-STANDING	2 Traffic Lanes - 0.			
[ ] 4. PROJECTING		-	re Feet x Street Frontage ot of Building Facade	
[ ] Existing Externally or Internally	Illuminated - No Chan	ge in Electrical	Service Non-Illum	inated
(1 - 4) Area of Proposed Sign:	48 Square Feet	SEE 4	) Ourpool li	Wix6"
(1,2,4) Building Façade:	Linear Feet	RONT	ELEV	
(1 - 4) Street Frontage: <b>QDD</b>	Linear Feet		<i>«</i> )	
(2 - 4) Height to Top of Sign: 2	<del>/-</del> Feet Cl	earance to Grad	le: <b>8</b> + — Feet	
EXISTING SIGNAGE/TYPE:			● FOR OFFICE US	E ONLY •
	/			
KENNVE 26 WAL		Sq. Ft.	Signage Allowed on Parcel:	
		Sq. Ft.	Building	Sq. Ft.
	an	Sq. Ft.	Free-Standing	Sq. Ft.
Total	Existing:	Sq. Ft.	Total Allowed:	Sq. Ft.
Thance (	7,	•	- V	
COMMENTS: //HIGE U				4.5
- 118/11/14 W	14// 1011/12			0
NOTE: No sign may arread 200 agreem	o foot - A companie class so	, , , , , , , , , , , , , , , , , , ,	for each size. Attack a sketch t	a acala af muamanad
<b>NOTE:</b> No sign may exceed 300 square and existing signage including types, dim				
				-
driveways, encroachments, property in	es, distances from existin	ig buildings to p	roposed signs and required setbac	ks. Kool signs shan
be manufactured such that no guy wires			roposed signs and required setbac	ks. Rooi signs shan
• • • • • • • • • • • • • • • • • • • •	s, braces or supports shal	l be visible.		eks. Rooi signs snait
be manufactured such that no guy wires	s, braces or supports shal	l be visible.		ks. Roof signs shan
be manufactured such that no guy wires	s, braces or supports shal	I be visible.  I sketches are true		Date

(Canary: Applicant)



EXTERIOR GRADE PETWO
EXISTING SHEATHING
EXISTING BETAL STUDS
BEHIND SHEATHING

SECTION FOR NEW 9 SIGN AT EXISTING EIFS





7) 12" LUBE SIGNAGE



6 12" TIRE SIGNAGE



5 24" TIRE & LUBE SIGNAGE




24" OUTDOOR LIVING SIGNAGE



3 24" HOME & LIVING SIGNAGE



24" MARKET & PHARMACY SIGNAGE



5'-6" WALMART SIGN







00 Wallmarts 20 CC GRAND JUNCTION (W), CC STORE NO 5099 (NO. 509)

Ι.			
	ISSUE	BLOCK	
П			
П			
П			
Н			
li			
П			
П			
П			
Ι'			

CHECKED BY:	TTH
DRAWN BY:	LET
PROTO:	192 SC
PROTO CYCLE:	D3/27/D9
DOCUMENT DATE:	04/15/D9

SIGNAGE

SHEET: A 2.1

