

250 North 5th Street, Grand Junction CO 81501 Tel: (970) 244-1430 FAX (970) 256-4031

Sign Permit

For Signs that DO NOT Require
a Building Permit

Date Submitted	11	3	09
Fee $\$$ 25	00		
Zone <u>B-1</u>			

Building 200 Sq. Ft.

Free-Standing 262, 5 Sq. Ft.

Total Allowed: 262,5 Sq. Ft.

TAX SCHEDULE NO. 2945-034-43-00/ CONTRACTOR_BUSINESS NAME Rectations Voterinary LICENSE NO.__ CONTRACTOR The Eigh Sallery STREET ADDRESS 2582 FRd ADDRESS 1048 anole PROPERTY OWNER Reditione 18 LLC TELEPHONE 241-OWNER ADDRESS ____ CONTACT PERSON Fares [☆ 1. FLUSH WALL 2 Square Feet per Linear Foot of Building Façade] 2. ROOF 2 Square Feet per Linear Foot of Building Facade 3. PROJECTING 0.5 Square Feet per each Linear Foot of Building Facade [] 4. FREE-STANDING 2 Traffic Lanes - 0.75 Square Feet x Street Frontage 4 or more Traffic Lanes - 1.5 Square Feet x Street Frontage Existing Externally or Internally Illuminated – No Change in Electrical Service [] Non-Illuminated (1-4) Area of Proposed Sign: 16 Square Feet (1-3) Building Façade: 100 Linear Feet Building Facade Direction: North South (East) West Name of Street: (4) Linear Feet (2-4) Height to Top of Sign: 12-Clearance to Grade: 12 Feet Feet **EXISTING SIGNAGE TYPE & SQUARE FOOTAGE:** FOR OFFICE USE ONLY Signage Allowed on Parcel:

COMMENTS: ____

____ Sq. Ft.

_ Sq. Ft.


NOTE: No sign may exceed 300 square feet. A separate sign permit is required for each sign. Attach a sketch, to scale, of proposed and existing signage including types, dimensions and lettering. Attach a plot plan, to scale, showing: abutting streets, alleys, easements, driveways, encroachments, property lines, distances from existing buildings to proposed signs and required setbacks. Roof signs shall be manufactured such that no guy wires, braces or supports shall be visible.

I hereby attest that the information on this form and the attached sketches are true and accurate.

Total Existing: ______Sq. Ft.

Larry & Bowles 11-2-09 Julia Raylo Date Planning Approval Date

(White: Planning) (Yellow: Neighborhood Services) (Pink: Applicant)





Sign Permit For Signs that DO NOT Require

a Building Permit

		1	,
Date Submitted _	41/	3/	09
Fee \$	5. da	, ,	
Zone <u>B-1</u>			

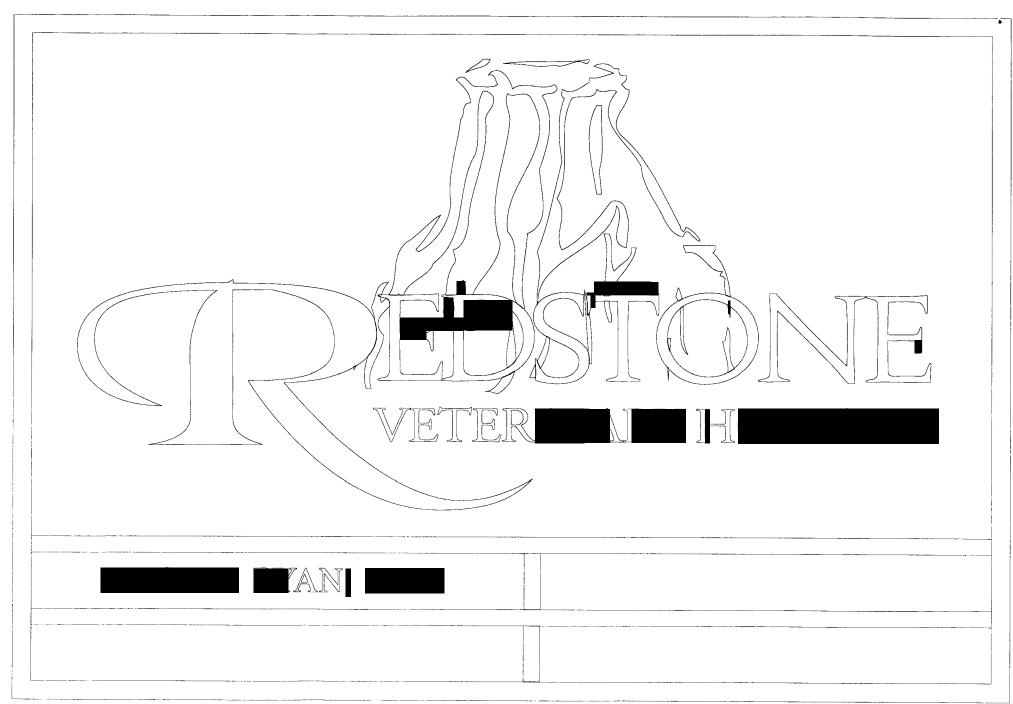
(Pink: Applicant)

Public Works and Planning Department 250 North 5th Street, Grand Junction CO 81501 Tel: (970) 244-1430 FAX (970) 256-4031


(White: Planning)

TAX SCHEDULE NO. 2945 BUSINESS NAME Rectal STREET ADDRESS 2582 PROPERTY OWNER Rectal OWNER ADDRESS	one Vetermany L FRd A tone (1 LLC T	ICENSE .DDRESS ELEPHO	CTOR The Sign Kaller NO. 2198506 S 1048 Independent ONE 241-6400 TPERSON Larry			
[] 1. FLUSH WALL 2 Square Feet per Linear Foot of Building Façade [] 2. ROOF 2 Square Feet per Linear Foot of Building Facade [] 3. PROJECTING 0.5 Square Feet per each Linear Foot of Building Facade [] 4. FREE-STANDING 2 Traffic Lanes - 0.75 Square Feet x Street Frontage 4 or more Traffic Lanes - 1.5 Square Feet x Street Frontage						
[>] Existing Externally or Internally Illuminated – No Change in Electrical Service [] Non-Illuminated						
 (1-4) Area of Proposed Sign:	Linear Feet Linear Feet	Name of	Facade Direction: North South East Street: Recurrent Feet	St) West		
EXISTING SIGNAGE TYPE & S	OUARE FOOTAGE:		FOR OFFICE USE ONLY			
B) New Thurburdl 16 Sq Tree-standing 54 Sq.			Signage Allowed on Parcel: Building 200	Sa Et		
	Sq.		Free-Standing 262.5			
Т	otal Existing: 76 Sq.	Ft.	Total Allowed: 262,5	Sq. Ft.		
COMMENTS: Socrose to reletter faces of existing free landing sign sign will be moved back be hind property line.						
NOTE: No sign may exceed 300 square feet. A separate sign permit is required for each sign. Attach a sketch, to scale, of proposed and existing signage including types, dimensions and lettering. Attach a plot plan, to scale, showing: abutting streets, alleys, easements, driveways, encroachments, property lines, distances from existing buildings to proposed signs and required setbacks. Roof signs shall be manufactured such that no guy wires, braces or supports shall be visible.						
I hereby attest that the information on this form and the attached sketches are true and accurate.						
Larry & Bounds Applicant's Signature	lu 11-1-09 \	Tydi	a Dayrolds D 114	/3/09		
Applicant's Signature	Date	/ F	Planning Approval	D ate'		

(Yellow: Neighborhood Services)



6×9"



~~~~

.