

## Sign Clearance

For Signs that Require a Building Permit


± 35020
Bldg Permit No.  Date Submitted 3/16/10  Fee \$ _ 25.00  Zone P \( \O \)


RAED BOOKS


Public Works & Planning Department 250 North 5<sup>th</sup> Street, Grand Junction CO 81501 Tel: (970) 244-1430 FAX (970) 256-4031

BUSINE STREET PROPER	HEDULE NO. 2945-114- SS NAME Freston G ADDRESS 710 North TY OWNER Sanchez ADDRESS Same	su adjujura	LICENSE NO ADDRESS TELEPHONE	DR Platinum S . 2091305 2916 I-7016 NO. 248-967 ERSON Mile		
[ ] 2. [ ] 3.	<ul> <li>2. ROOF</li> <li>3. FREE-STANDING</li> <li>4. PROJECTING</li> <li>2 Square Feet per Linear Foot of Building Facade</li> <li>2 Traffic Lanes - 0.75 Square Feet x Street Frontage</li> <li>4 or more Traffic Lanes - 1.5 Square Feet x Street Frontage</li> <li>5 Square Feet per each Linear Foot of Building Facade</li> </ul>					
[ ] Externally Illuminated [X] Internally Illum			ninated	[ ] Non-Illuminated		
Area of Proposed Sign: Square Feet  (1,2,4) Building Façade: 2" Linear Feet Building Façade Direction: South Gast West  (1 - 4) Street Frontage: 14 7 Linear Feet Name of Street: Ver + \( \text{A} \cdot \text{E} \)  (2 - 5) Height to Top of Sign: Feet Clearance to Grade: Feet  (5) Distance to Nearest Existing Off-Premise Sign: Feet						
EXISTING SIGNAGE TYPE & SQUARE FOOTAGE: FOR OFFICE USE ONLY						
Sq. Ft.  **Sign on new construction Sq. Ft.  **Well have sign package Sq. Ft.				Signage Allowed on Parcel for ROW:		
Kur	Il have sign pack		Sq. Ft. Sq. Ft.	Building Free-Standing	196.4 Sq. Ft.	
	Total I	Existing:	Sq. Ft.	Total Allowed:		
COMMENTS:						
NOTE: No sign may exceed 300 square feet. A separate sign clearance is required for each sign. Attach a sketch, to scale, of proposed and existing signage including types, dimensions and lettering. Attach a plot plan, to scale, showing: abutting streets, alleys, easements, driveways, encroachments, property lines, distances from existing buildings to proposed signs and required setbacks. A SEPARATE PERMIT FROM THE BUILDING DEPARTMENT IS ALSO REQUIRED.  I hereby attest that the information on this form and the attached sketches are true and accurate.						
Ap	plicant's Signature	<u>3-/5-/0</u> Date	314, 101 F	Planning Approval		
(White: Planning) (Yellow: Neighborhood Services) (Pink: Building Permit) (Goldenrod: Applicant)						

## City of Grand Junction GIS City Map ©







710 North Sanchez-Ortiz LLC 2945-114-18-012



+53s 1128

## Bielelann ersatu

hzz

Mrsi, S

