EN DRIVE-OF	
~	plan # 1838
APPLICATION FOR THE PLANNING CLEARA	NCE FOR A BUILDING PERMIT
SUBMITTALS REQUIRED: (2) Plot Plans showing Parl property lines, and all streets which abut the p	king, Landscaping, Setbacks to all arcel:
BLDG ADDRESS: 5th St Guilte 315 N 5 th	SQ FT OF BLDG: 1200
SUBDIVISION:	SQ FT OF LOT:
FILING # BLK # <u>8</u> LOT # <u>/7-20</u>	NUMBER OF FAMILY UNITS:
TAX SCHEDULE NUMBER: 2945143-04-005	NUMBER OF BUILDINGS ON PARCEL BEFORE THIS PLANNED CONSTRUCTION
PROPERTY OWNER: FIRST NATIONAL BANK IN GENNO IT.	
ADDRESS: 464 MAIN - GRAND JUNCTION	USE OF ALL EXISTING BUILDINGS:
PHONE: 243-2411	DRIVE UPBANK
DESCRIPTION OF WORK AND INTENDED USE:	
New BAUK	

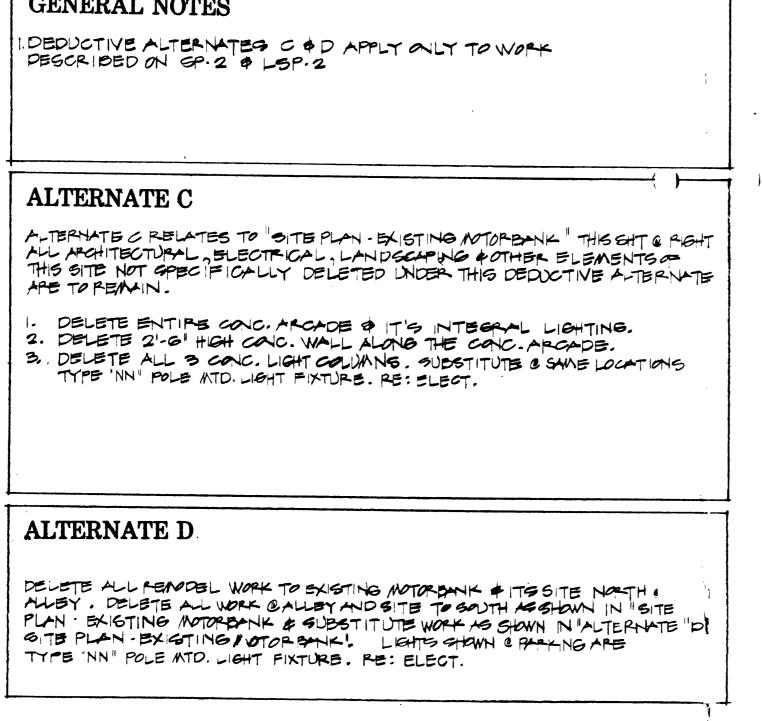
FOR OFFICE USE (************************************	
ZONE: TS 3	FLOOD PLAIN: YES (NO)
SETBACKS: FPERPIAN SOR	GEOLOGIC HAZARD: YES NO
RIGHT OF WAY:	CENSUS TRACT NUMBER: 1
MAXIMUM HEIGHT: 105	SPECIAL CONDITIONS
PARKING SPACES REQUIRED: PER PLAN	As per conditions of (ity Council
LANDSCAPING/SCREENING: PER PLAN	approval file #21-83
	Coty Curb Dermit required
	thru city Eny Dept.

ANY MODIFICATION TO THIS APPROVED PLANNING CLEAR/ THIS DEPARTMENT.	
THE STRUCTURE APPROVED BY THIS APPLICATION CANNO OF OCCUPANCY (CO) IS ISSUED BY THE BUILDING DEPAN Code).	
ANY LANDSCAPING REQUIRED BY THIS PERMIT SHALL BE CONDITION. THE REPLACEMENT OF ANY VEGETATION MAT CONDITION SHALL BE REQUIRED.	
I HEREBY ACKNOWLEDGE THAT I HAVE READ THIS APPLIC AGREE TO COMPLY WITH THE REQUIREMENTS ABOVE. FAT ACTION.	
لمر ا	
8 2 0 -	SIGNATURE
DATE APPROVED: $0 \pm 3 - 8 = 3$	
APPROVED BY: Silbara	
	~ ~ ~ ~

el e

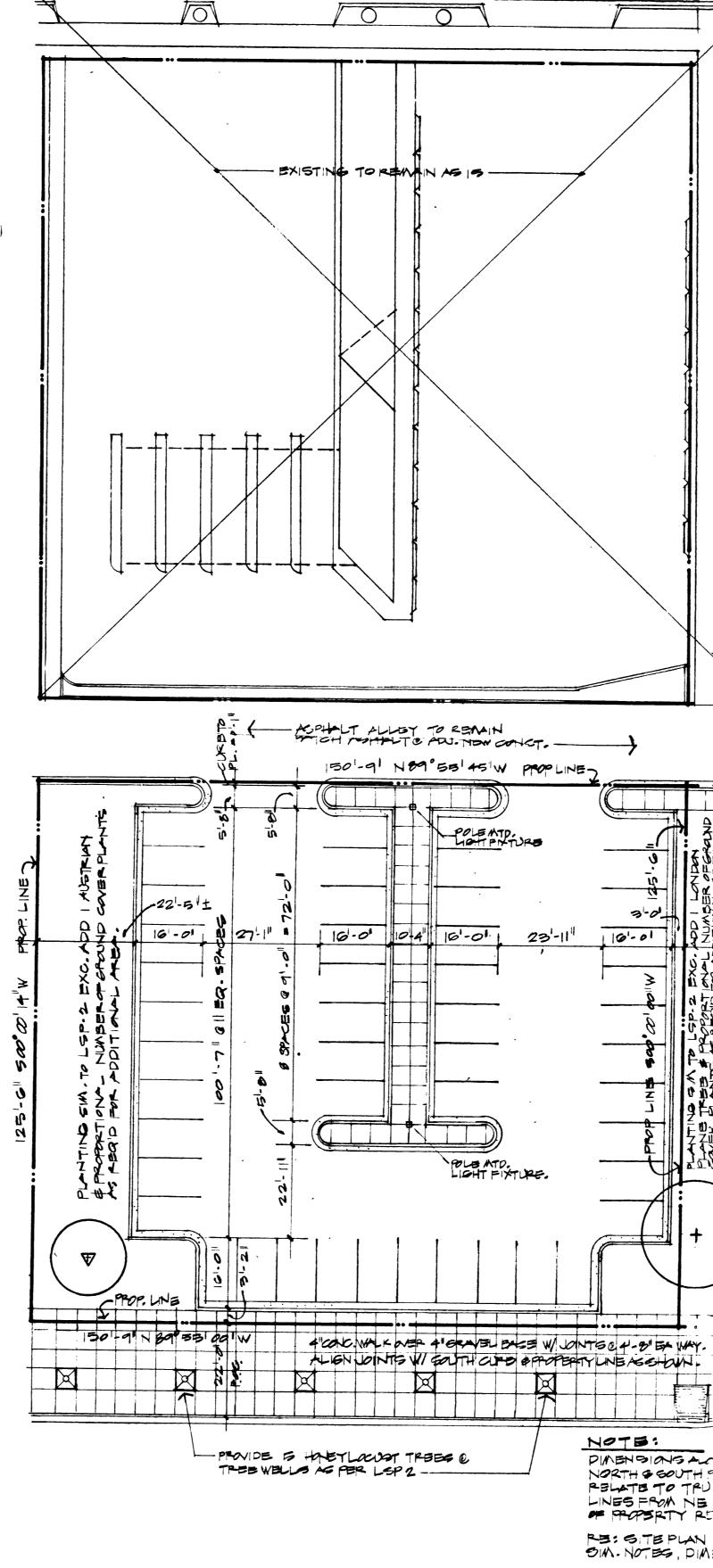
DEDUCTIVE ALTERNATES

GENERAL NOTES	
DEDUCTIVE ALTERNA DESCRIBED ON GP-2	
ALTERNATE C	
ALTERHATE C RELATES	
THIS SITE NOT SPECIFI	
DELETE ENTIPE O	
2. DELETE 2'-6" HGH 3. DELETE ALL 3 CO TYPE 'NN" POLE MTD	
ALTERNATE D	
CHILINATE D	
DELETE ALL RENODEL	



:

)



ALTERNATE "D" SITE PLAN EXISTING MOTOR BANK

1": 20'- 0"

Ν

 \bigcirc

-

 \frown

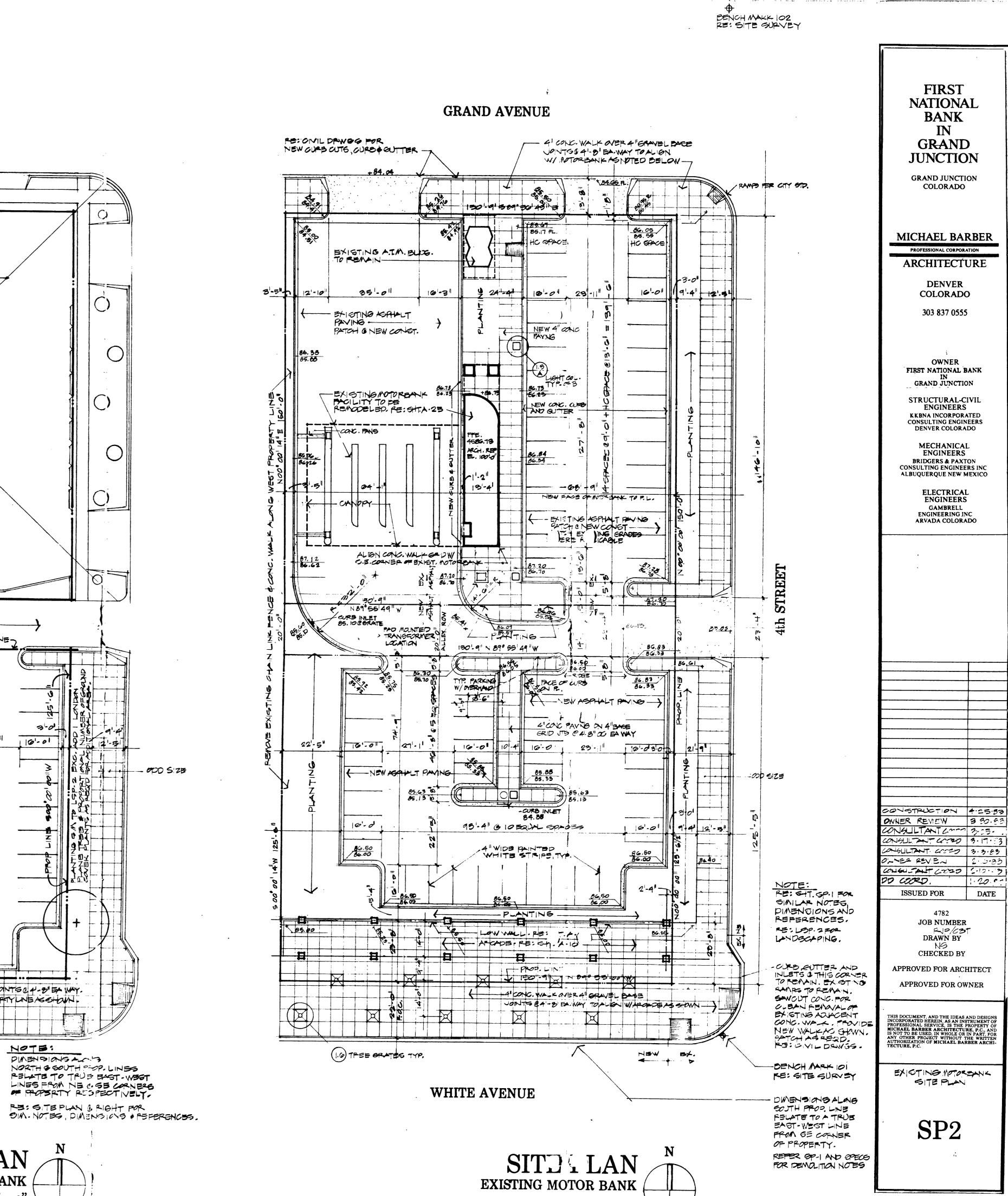
 \bigcirc

C

 $\left| \mathcal{O} \right|$

3-0-

117 X



1":20'-0"