

#### CURVE DATA RADIUS TANGENT ARC L CURVE DELTA 90°00' 20 0' 20.0' ତ୍ର 45.0' ତ୍ର 70.0' 70 69 90°00' 45 0' 130°36' 152 19' 159.56 20 0' 59°49′ 30″ 11.51 20.88 112°07' 30" 20 0' 29 72 39 | 4

26 47

75° 49'

# LEGEND

- Nº 5 Rebar w/cap set at all lot corners.
- Pipe or rebar found and used as shown.
- Mesa County Survey Monument Brass Cap.

# A 5 Oft easement to be dedicated for Tree Planting along all lot lines adjacent to the streets

# ARBOR VILLAGE

### DEDICATION

KNOW ALL MEN BY THESE PRESENTS:

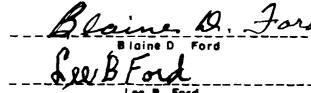
That the undersigned Blaine D. Ford and Lee B. Ford are the owners of that real property situated in the City of Grand Junction, County of Mesa, State of Colorado and located within the Southeast Quarter of the Northeast Quarter of Section 12, Township I South, Range I West of the Ute Principal Meridian as show on the accompanying plat thereof; said real property being more particularly described by metes and bounds as follows:

Commencing at the SE Corner of the W 1/4 SE 1/4 NE 1/4 of Section 12, TIS RIW Ute Meridian; thence NO°04'W 311,0 feet, thence N89°56'E 330.0 feet to the East Line of the W 1/2 SE 1/4 NE 1/4 of said Section 12, thence along the East Line of the W 1/2 SE 1/4 NE 1/4 of said Section 12 NO°04'W 848.96 feet to the Southerly right-of-way of the Grand Valley Canal, thence along said canal N63°51'07"W 281 26 feet, thence along said Canal N86°00'W 150.0 feet, thence along said canal N68°58'08"W 58.57 feet to the North Line of the SE 1/4 NE 1/4 of said Section 12, thence along North Line of the SE 1/4 NE 1/4 of said Section 12 S 89°56'W 203.42 feet, to the NW Corner of the SE 1/4 NE 1/4 of said Section 12, thence along the West Line of the SE1/4 NE1/4 of said Section 12 SO° 04'E 656.0 feet, thence N 89° 56'E 165.0 feet, thence S0°04'E 360.0 feet, thence N89°56'E 160.0 feet, thence S0°04'E 300.0 feet, thence N89°56'E 5.0 feet to the point of beginning Containing 13.981 acres more or less.

That said owner has caused the said real property to be laid out and platted as Arbor Village, a subdivision of a part of the City of Grand Junction, County of Mesa and State of Colorado.

That said owners do hereby dedicate and set apart all of the streets and roads as shown on the accompanying plat to the use of the public forever and hereby dedicate those portions of said real property which are labeled as utility easements on the accompanying plat as easements for the installation and maintenance of such utilities as telephone, electric and cable television lines, poles and cables, storm and sanitary sewer mains; water mains; gas pipe lines, and those portions of said real property which are labeled as irrigation easements on the accompanying plat as easements for the installation and maintenance of irrigation ditches flumes and conduits

IN WITNESS WHEREOF said Blaine D. Ford and Lee B Ford have caused their names to be hereunto subscribed this 9th day of Vanuary A.D. 1974.



STATE OF COLORADO } ss.

The foregoing instrument was acknowledged before me this 9th day of January AD 1974 by Blaine D. Ford and Lee B. Ford.

My Commission expires November 12,1977 Witness my hand and official seal






### CITY APPROVAL

This plat of Arbor Village, a subdivision of the City of Grand Junction, County of Mesa and State of Colorado was approved and accepted on this 20th day of March

Chairman, Grand Jct. City Planning Commission



CLERK AND RECORDER'S CERTIFICATE

STATE OF COLORADO SE 1065 155

I hereby certify that this instrument was filed in my office at 1:45 oclock P.M.,


Apr 4 AD, 1924, and is duly recorded in Plat Book No. 11, Page 100

Fee 10.00



# SURVEYOR'S CERTIFICATE

I, Clarence J. Bielak do hereby certify that the accompanying plat of Arbor Village, a subdivision of the City of Grand Junction, County of Mesa, State of Colorado, has been prepared under my direction and accurately represents a field survey of same.



Approved for content and form only and not to the accuracy of surveys, calculations, and drafting. Pursuant to C.R.S. 1963, 136-2-2 as amended



WESTERN ENGINEERS, INC. PLAT OF

ARBOR VILLAGE

CITY OF GRAND JUNCTION

MESA COUNTY, COLORADO SURVEYOR DE DRAWN G.J. TRACED GLA

GRAND JUNCTION, COLO. DWG 1-682-1 12/26/73