

KNOW ALL MEN THESE PRESENTS:


That the undersigned are the owne Quarter of Section 25, Township more particularly described as fo


Lots 3 through 5 inclusive in Block 1 of PARADISE HILLS FILING NO. FOUR A, Mesa County, Colorado.

That said Owners have caused the said real property to be laid out and surveyed as Lots A, B, & C in Block 1 of PARADISE HILLS FILING NO. FOUR A, a replat of Lots 3, 4, & 5 in Block 1 of PARADISE HILLS FILING NO. FOUR A, Mesa County, Colorado.

That said Owners do hereby dedicate and set aside all streets and public sites as shown on the accompanying plat to the public forever and hereby dedicate those portions of said real property which are labeled as utility easements on the accompanying plat as perpetual easements for the installation and maintenance of such utilities, but not limited to telephone and electric lines, poles and cables, storm and sanitary sewer mains, water mains, gas pipelines, and those portions of said real property which are labeled as irrigation easements on the accompanying plat as easements for the installation and maintenance of irrigation ditches, flumes and conduits.

That all expense of installation of utilities or ditches referred to above, for grading or landscaping and for street graveling or improvements shall be financed by the seller or purchaser, not MESA COUNTY.





STATE OF COLORADO) COUNTY OF MESA )<sup>SS</sup>

CLERK AND REC	CORDER'S CERTIFICATE
this $3/\frac{47}{585}$ Number $/585$	PRADO)   SA )   SA )   Lify that this instrumen        OCTGDer    OCTGDer    In Plat Book
inclusive.	
\$ 10 **	monika 100
Fees:	Clerk and Recorder
MESA COUNTY I	SOARD OF COMMISIONER'S
Approved this	30" day of Qu

COUNTY PLANNING COMMISION CERTIFICATE Approved this <u>South</u> day of <u>A</u> COMMISION, MESA COUNTY, COLORADO.


UTILITIES COORDINATING COMMITTEE

SURVEYOR'S CERTIFICATE

I, Cecil D. Caster, do hereby certify that the accompanying plat of Lots A, B, & C of PARADISE HILLS FILING NO. FOUR A, a replat of Lots 3, 4, & 5 of PARADISE HILLS FILING NO. FOUR A a subdivision of a part of Mesa County, Colorado, has been prepared under my direct supervision and accurately represents a field surveys the same.

8-20-91 Date

40



ROLLAND ENGINE 518 28 Roo Suite 8-103 Grand Junction, Colorad (303) 243-8300

Recorder's Note: Poor Legability On Document Provided for Recording

SCALE : 1" = 20'

ers of that real	property	situated in	the South	hwest
l North, Range l	West, of	the Ute Mer:	ldian and	being
				,

IN WITNESS WHEREOF, said Owners have caused their names to be hereunto subscribed this \_\_\_\_\_\_ day of \_\_\_\_\_\_\_ A.D., 1991.

The foregoing instrument was acknowledged before me this \_\_\_\_\_ day of \_\_\_\_\_\_ A.D., 1991. My Commision expires \_\_\_\_\_\_ Witness my hand and

rument was filed in my office at <u>//:4/</u> o'clock <u>A</u> M., A.D., 1991 and is duly recorded as Reception \_\_\_\_\_ at Page <u>2/</u>\_\_\_\_\_ through Drawer # Z 19 .odd

Chairperson

A.D., 1991, COUNTY PLANNING Aubust Chairp Chairperson

Curie D. Casta	Stol D. C. A.
Cecil D. Caster Registered Professio P.L.S. Number 24943	3 0 20212 5 5
	POWAL LAND SUPER

	NO.	DATE		REVISION		BY		
	REPLAT OF LOTS 3, 4, 8, 5 IN BLOCK I OF PARADISE HILLS							
r			••••					
FILING NO. FOUR A, MESA COUNTY, COLORADO								
EERING	LOCATED IN SW 1/4, Sec 25, TIN, RIW, U.M							
	DESIG	NED	CHECKED	JOB NO	SHEET			
<b>10 81501</b> 0	DRAW	Ň	DATE		ÔF			