CITY APPROVAL The Plat of Colony Park Filing No. 3, in Section 10, T.I.S., R.I.W., U.M., City of Grand Junction, County of Mesa, State of Colorado is approved and accepted on this \_\_\_\_\_ day of <u>AUGUSY</u>, A.D., 1991\_. time I Shemk President of the Grand Junction City Council City Engineer Jerry Don Nautos

COUNTY CLERK AND RECORDER'S CERTIFICATE State of Colorado )

) 55 County of Mesa 1

I hereby certify that the Plat of Colony Park Filing No. 3, Section 10, T.I.S., R.I.W., Ute Meridian, City of Grand Junction, County of Mesa, State of Colorado was filed for record in the office of the County Clerk and Recorder of Mesa County at \_\_\_\_\_M. on the \_\_\_\_\_ day of \_\_\_\_\_, A.D. 1992 in Book No.:\_\_\_\_, Page No.:\_\_ Reception No.:\_\_\_\_\_.

Mesa County Clerk and Recorder

Deputy

NOTICE: ACCORDING TO COLORADO LAW YOU MUST COMMENCE ANY LEGAL ACTION Based upon any defect in this survey within three years after you first DISCOVER SUCH DEFECT. IN NO EVENT MAY ANY ACTION BASED UPON A DEFECT IN THIS SURVEY BE COMMENCED MORE THAN TEN YEARS FROM THE DATE OF CERTIFICATION SHOWN HEREON.

## CERTIFICATE OF OWNERSHIP AND DEDICATION

KNOW ALL MEN BY THESE PRESENTS that George D. Young being the owner in fee simple of Portions of Colony Park Filing No. 3; A Replat of a Portion of Colony Park, Filing No. I, in Section 10, Township I South, Range I West, Ute Meridian, City of Grand Junction, County of Mesa, State of Colorado does hereby Replat, said real property in accordance with the Replat shown hereon and that said owner has caused the said real property to be layed out and surveyed as Colony Park, Filing No. 3 a subdivision of a part of the City of Grand Junction, County of Mesa, Colorado.

## DESCRIPTION OF A PORTION OF COLONY PARK, FILING NO. 3

A Portion of Colony Park Filing No. 3 is located in the E 1/2 of the NW 1/4 of the NE 1/4 of Section IO, Township I South, Range I West of the Ute Meridian, City of Grand Junction, County of Mesa, State of Colorado more fully described as follows:

Beginning at the northeasterly corner of a Portion of Colony Park, Filing No. 3, whence the 1/4 corner, a Mesa County Survey Marker, common to Sections 3 and 10, T.I.S., R.I. W., U.M. bears N 85° 44' 22" W, 1015.81 feet with the Section line between Sections 3 and 10 between the 1/4 corner and Section corner at 2-3-10-11 considered to bear N 89° 58' 25" W, and with all bearings listed herein relative thereto:

- Thence S 00° 02' 34" E, 423.06 feet; Thence N 89° 58' 31" W, 145.47 feet;
- Thence N 00° 01' 35" E, 3.78 feet;
- Thence northeasterly 29.37 test along the arc of a circular curve concave to the southeast with a radius of 38.00 feet, a delta of 44° 16′ 56″ and a chord bearing N 22° 10′ 03″ E,
- 28.64 feet; 5. Thence northerly 77.29 feet along the arc of a circular curve concave to the west with a radius of 50.00 feet, a delta of 88° 33′ 52″ and a chord bearing N 00° 01′ 35″ E, 69.82 feet; Thence northeasterly 29.37 feet along the arc of a circular curve concave to the northeast
- with a radius of 38.00 feet, a delta of 44° 16′ 56″ and a chord bearing N 22° 06′ 53″ W, 28.64 feet;
- 7. Thence N 00° 01' 35" E, 296.40 feet; 8. Thence S 89° 58' 25" E, 144.96 feet to the Point of Beginning.

The Portion of Colony Park, Filing No. 3 as described above contains 1.373 acres more or less.

DESCRIPTION OF A PORTION OF COLONY PARK, FILING NO. 3

A Portion of Colony Park, Filing No. 3 located in the E 1/2 of the NW 1/4 of the NE 1/4 of Section IO, Township I South, Range I West of the Ute Meridian, City of Grand Junction, County of Mesa, State of Colorado more fully described as follows:

Beginning at the northwesterly corner of a Portion of Colony Park, Filing No. 3, whence the 1/4 corner, a Mesa County Survey Marker, common to Sections 3 and 10, T.I S., R.I W., U.M. bears N 59° 54′ 34″ W. 762.00 feet with the Section line between Sections 3 and 10 between the 1/4 corner and Section corner at 2-3-10-11 considered to bear N 89° 58′ 25° W, and with all bearings listed herein relative thereto:

- Thence \$ 89" 58' 25" E, 124.96 feet; Thence S 00° 01' 35" W, 3.00 feet;
- Thence S 89" 58' 25" E, 31.22 feet;
- Thence southwesterly 15.74 feet along the arc of a circular curve concave to the northwest with a radius of 38.00 feet, a delta of 23° 43′ 42″ and a chord bearing S 32° 26′ 40″ W, 15.63 teet;
- 5. Thence southerly 77.29 feet along the arc of a circular curve concave to the east with a radius of 50.00 feet; a delta of 88° 33′ 52″ and a chord bearing S 00° 01′ 35″ W,
- 69.82 feet; Thence southeasterly 29.37 feet along the arc of a circular curve concave to the southwest with a radius of 38.00 feet, a delta of 44° 16′ 56″ and a chord bearing S 22° 06′ 53″ E. 28.64 teet;
- Thence S 00° 01' 35" W, 3.78 feet; 8. Thence N 69° 58' 31" W, 158.59 feet;
- 9. Thence N 00° 01' 17" E, 116.33 feet to the Point of Beginning.
- The Portion of Colony Pork, Filing No. 3, as described above contains 0.384 acres more or less.

That sold owner does hereby dedicate the streets shown in the plat shown hereon to the City or urang junction on benait of the public torever and does hereby dedicate those parts of Colony Park, Filing No. 3 which are labeled as Access, Drainage and Utility Easements in the Plat shown hereon are dedicated to the City of Grand Junction in behalf of the Public Utility Companies and the Public as perpetual easements for the installation and maintenance of utility, eccess and drainage facilities, including but not limited to transmission lines, electric lines, gas lines, water lines, sewer lines and telephone lines, together with the right to trim interfering frees and brush and with the perpetual right of ingress and egress for installation of such facilities, end those ereas labeled Open Space in the Plat shown hereon are hereby dedicated to the owners of the property within the Portions of Celany Park, Filing No. 3 for recreational and aesthetic purposes as determined appropriate by sold owners. Sold easements and rights shall be utilized in a reasonable prudent manner.

IN WITNESS WHEREOF, I hereunte set my hand this \_\_\_\_\_ day of \_\_\_\_\_ A.D., 1992.

George D. Young

## ACKNOWLEDGEMENT OF OWNERSHIP

State of Coloredo

County of Meso

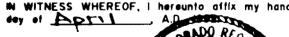
On this \_\_\_\_\_\_ day of \_\_\_\_\_, A.D., 1992, before me the undersigned officer, personally appeared George D. Young and ecknowledged that he executed the foregoing Certificate of Ownership, for the purposes therein contained.

IN WITNESS WHEREOF, I hereunte affix my hand and official seel. My commission expires \_\_\_\_

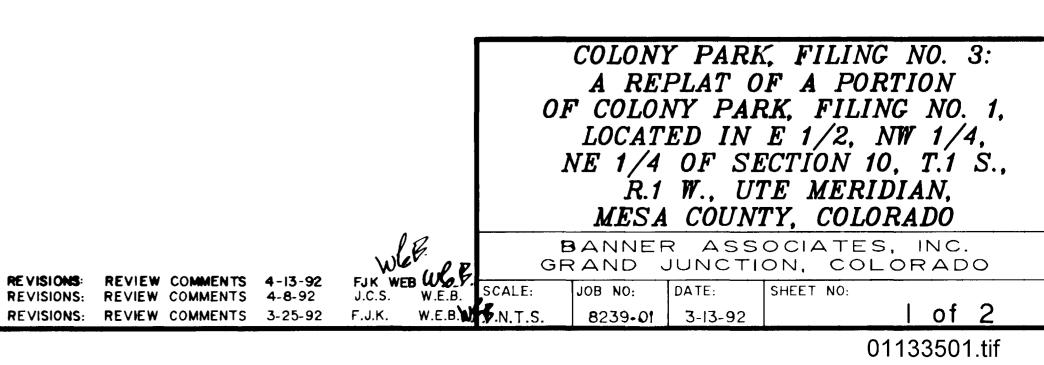
Notory Public

Address

SURVEYOR'S CERTIFICATE I, Wallace E. Beedle, a Professional Land Surveyor, licensed under the laws of the State of Colorado, do hereby certify that the Replat of those portions of Colony Park Filing No. 3, located in the E 1/2 of the NW 1/4 of the NE 1/4 of Section 10, T.I S., R.I W., Ute Meridian, Mesa County, Colorado, shown hereon has been prepared under my direct supervision and accurately represents a survey conducted under my direct supervision. This survey complies with applicable Mesa County and State of Colorado regulations to the best of my knowledge and belief. N WITNESS WHEREOF, I hereunto affix my hand and official seal this  $\_{\mathcal{B}}$ 

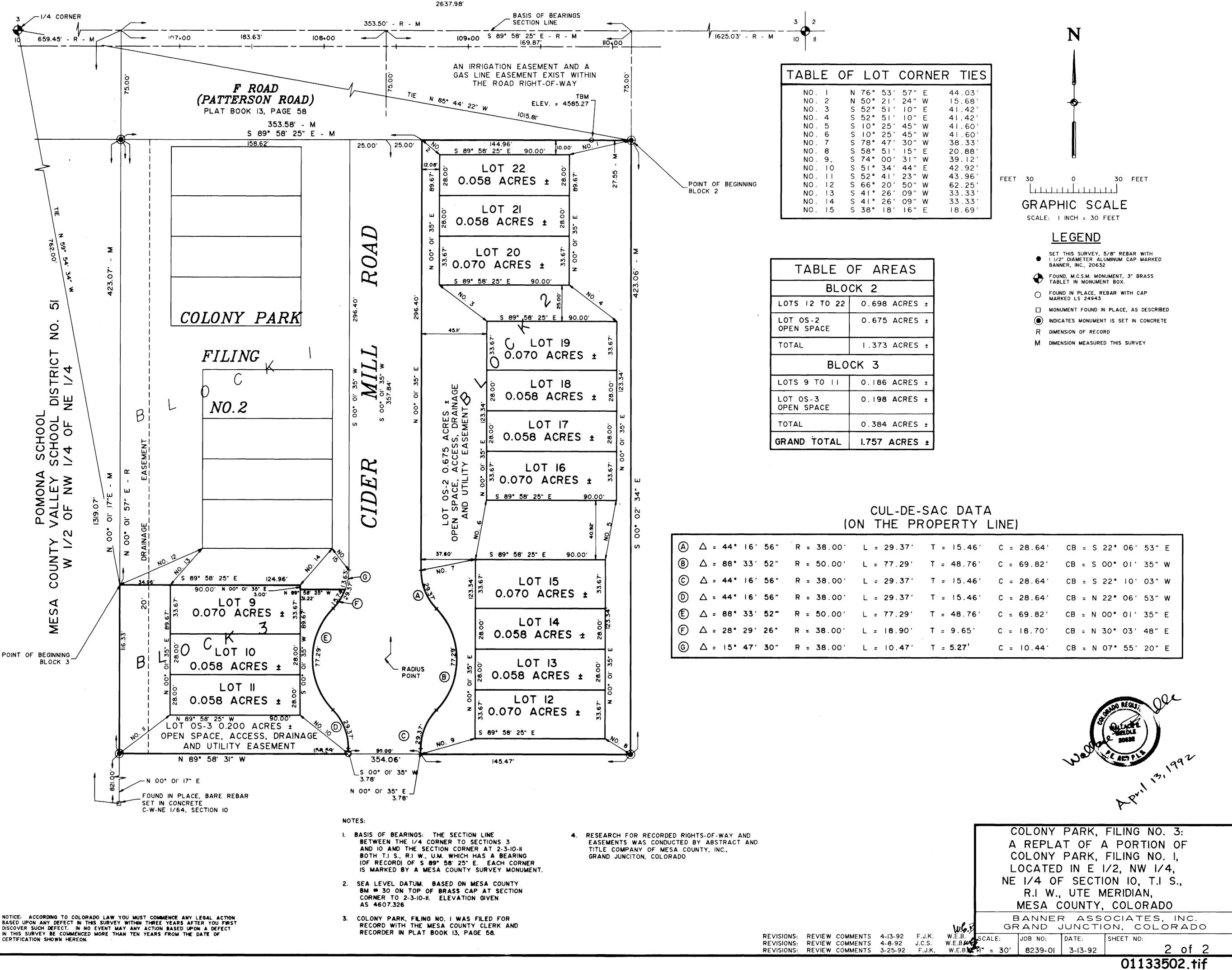






REVISIONS: REVIEW COMMENTS 4-8-92 J.C.S. W.E.B.

REVISIONS REVIEW COMMENTS 4-13-92 FJK WEB



	-					
СВ	=	s	22•	06′	53"	E
СВ	Ξ	S	00•	01'	35"	w
СВ	=	S	22°	10'	03"	w
СВ	=	Ν	22•	06 '	53″	w
СВ	=	N	00•	01'	35″	Е
СВ	=	Ν	30 <b>°</b>	03 <i>'</i>	48"	E
СВ	=	Ν	07•	55′	20″	E