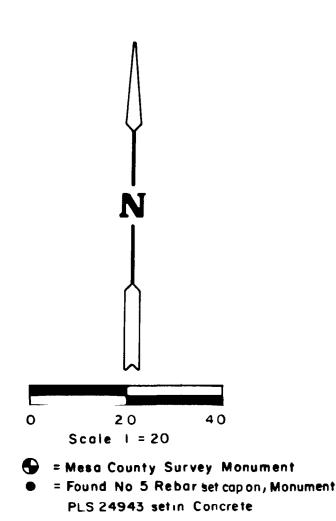
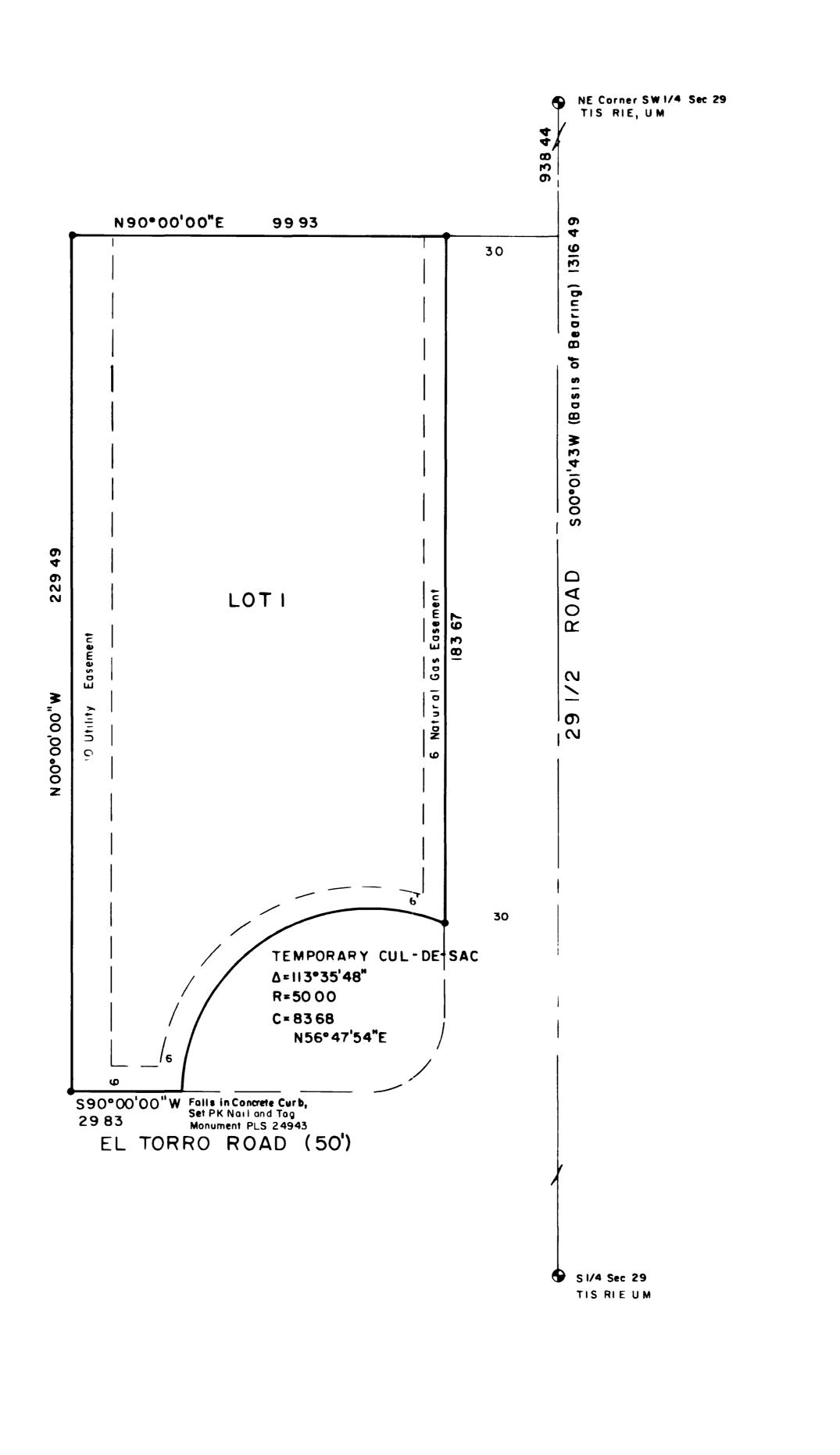
BAKER'S REPLAT of LOTS 7 and 8, BLOCK 7, LOMA LINDA SUBDIVISION, FIRST ADDITION.





DEDICATION

KNOW ALL MEN THESE PRESENTS

That the undersigned David A Baker and Connie J Baker are the Owner s of that real property as described in Book 1943 at Page 357 in the records of the Mesa County Clerk and Recorder's Office and being more particularly described as follows

Lots 7 and 8 in Block 7 of LOMA LINDA SUBDIVISION FIRST ADDITION Mesa County Colorado, Section 29 Township | South Range | East Ute Meridian

That said Owner's have caused that real property to be laid out and surveyed as BAKERS REPLAT of LOTS 7 and 8 BLOCK 7 LOMA LINDA SUBDIVISION FIRST ADDITION a subdivision in a part of Mesa County in the State of Colorado

That said Owner's do hereby dedicate and set apart all street and roads as shown on the accompanying plat to the use of the public forever and hereby dedicates to the Public Utilities those portions of real property which are labled as utility easements on the accompanying plat as perpetual easements for the instillation and subsequent maintenance of utilities irrigation and drainage facilities including but not limited to electrical lines gas lines and telephone lines together with the right to trim interfering trees and brush with perpetual rights of ingress and egress for the instulation and subsequent maintenance of such lines said easements and rights shall be utilized in a resonable and prudent manner

That the expense for street paving or improvements shall be borne by the seller or purchaser not Mesa County

IN WITNESS WHEREOF said Owner's have caused their names to be hereunto subscribed this g day of David a Bake David A Baker

STATE OF COLORADO

{ss COUNTY OF MESA

The foregoing instrument was acknowledged before me this day of Supter bire AD 1993 by David A Baker and Connie J Baker My Commision Expires + 1- 1911 Witness my hand and seal

-- ----

CLERK AND RECORDER S CERTIFICATE STATE OF COLORADO COUNTY OF MESA)'SS AAJ 15. XIM Charperso UTILITIES COORDINATING COMMI ohn L Ballagh **P**Mairperson

Mesa County County Planning Commision

SURVEYOR S CERTIFICATE

I Cecil D Caster do hereby certify that the accompanying of BAKER'S REPLAT of LOTS 7 and 8 BLOCK 7 LOMA LINDA SUBDIVISION FIRST ADDITION a subdivision of a part of Mesa County Colorado has been prepared under my diresct supervision and accurately represents a field survey of the s

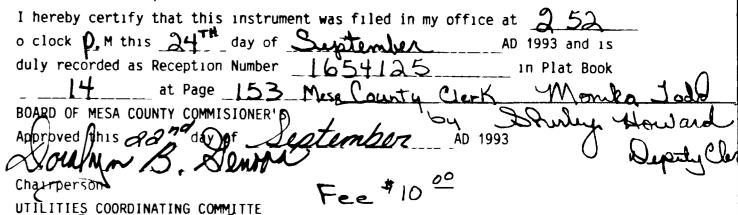
918193 Date

Krawn #

ben a loster Cecil D Caster Registered Professional Land P L S Number 24943

legal action bi after you first o upon any defe	ccording to Colorado law you must commence any used upon any defect in this survey within three years discover such defect. In no event, may any action based act in this survey be commenced more than ten years of the certification shown hereon	FIRS Locat UM
M	Monument Surveying Co 755 Rood Avenue Grand Junction CO 81501	DESIGNEDC
V V		CHECKED
\ <u>\$</u>		PREPARED FOR







BAKER'S REPLAT of LOTS 7 and 8, BLOCK7, LOMA LINDA SUBDIVISION, T ADDITION ed in the SW I/4, Sec 29, TIS, RIE,

> DC_____FIELD APPROVAL_____ DC_____ TECHNICAL APPROVAL_____ _____ APPROVED_____

David and Connie Baker

IOB NO UM 93-27 01215001.tif