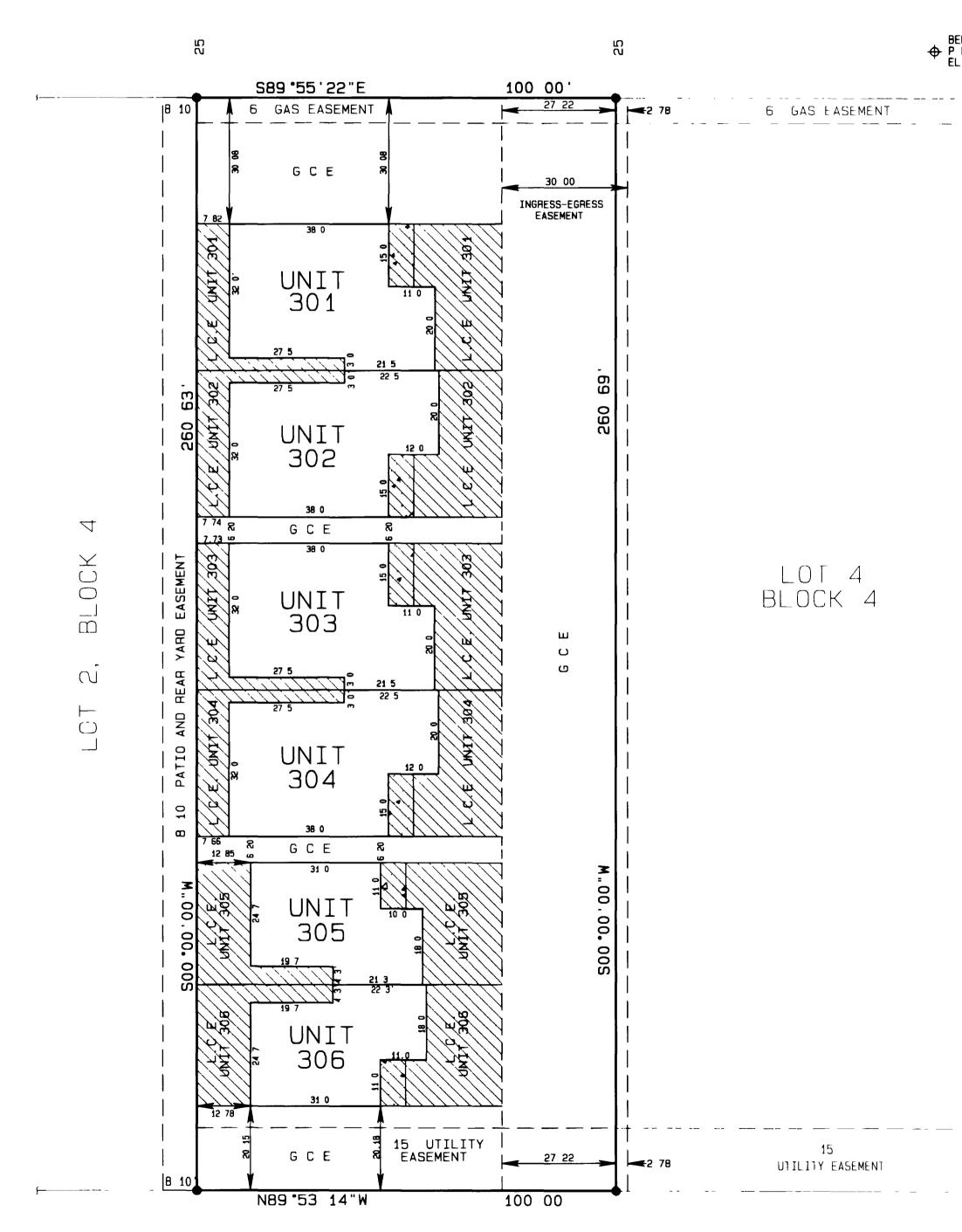
# PALACE ESTATES IX CONDOMINIUMS

PALACE ESTATES SUBDIVISION, MESA COUNTY, COLORADO

### BUNTING AVENUE



NOTICE According to Colorado law you must commence any legal action based upon any defect in this survey within three years after you first discover such defect. In no event may any action based upon any defect in this survey be commenced more than ten years from the date of the certification shown hereon CONDOMINIUM MAP OF

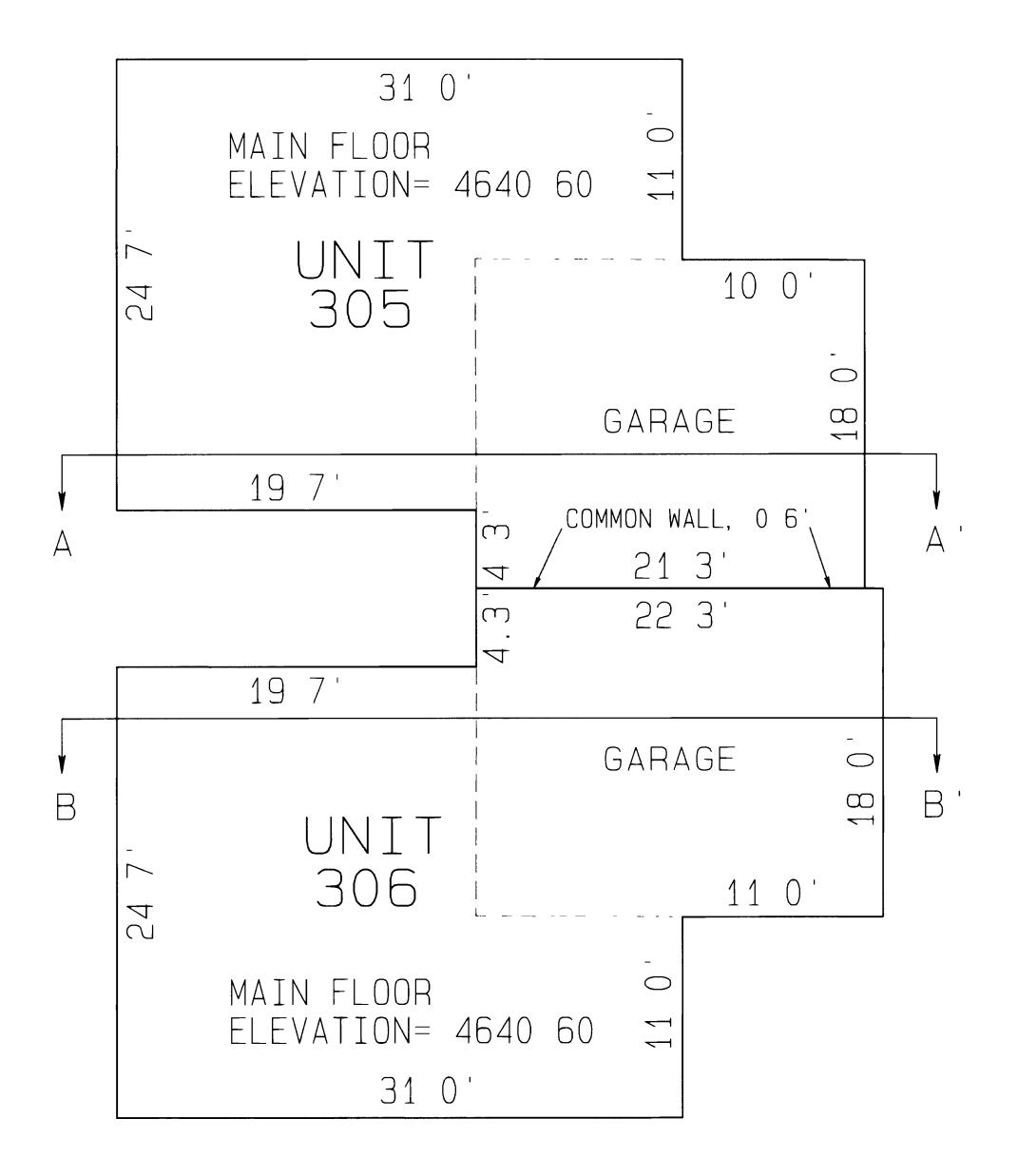
### LOT 3, BLOCK 4

BENCH MARK P K NAIL IN A EL =4639 94	SPHALT	John Davi Palace Es easements County Cl The owner has been for Palac Clerk and
	FINISH FLOOR ELEVATION   ADDRESS 2943 BUNTING AVENUE   UNIT MAIN LEVEL ELEVATION UPPER FLOOR ELEVATION   301 4642 03 NONE   302 4642 03 NONE   303 3641 56 NONE   304 4641 56 NONE   305 4640 60 4649 60   306 4640 60 4649 60   NOTE THE VERTICAL BOUNDARY OF EACH UNIT   CONTINUES THROUGH THE ROOF OF THE SINGLE STORY GARAGE	STATE OF COUNTY OF The forgo of Witness m Address My commis
	SET #5 REBAR W/2 ALUM CAP STAMPED D H SURVEYS INC L S 24306 CONCRETE L C E (LIMITED COMMON ELEMENT) G C E GENERAL COMMON ELEMENT AS NOTED	I herb at <u>12</u> Recept BK Mes
		SURVEYOR'S I Steven L do herby st the vertica from measur the informa Steven U
	GRAPHIC SCALE 1 = 20   0 20 40 60	

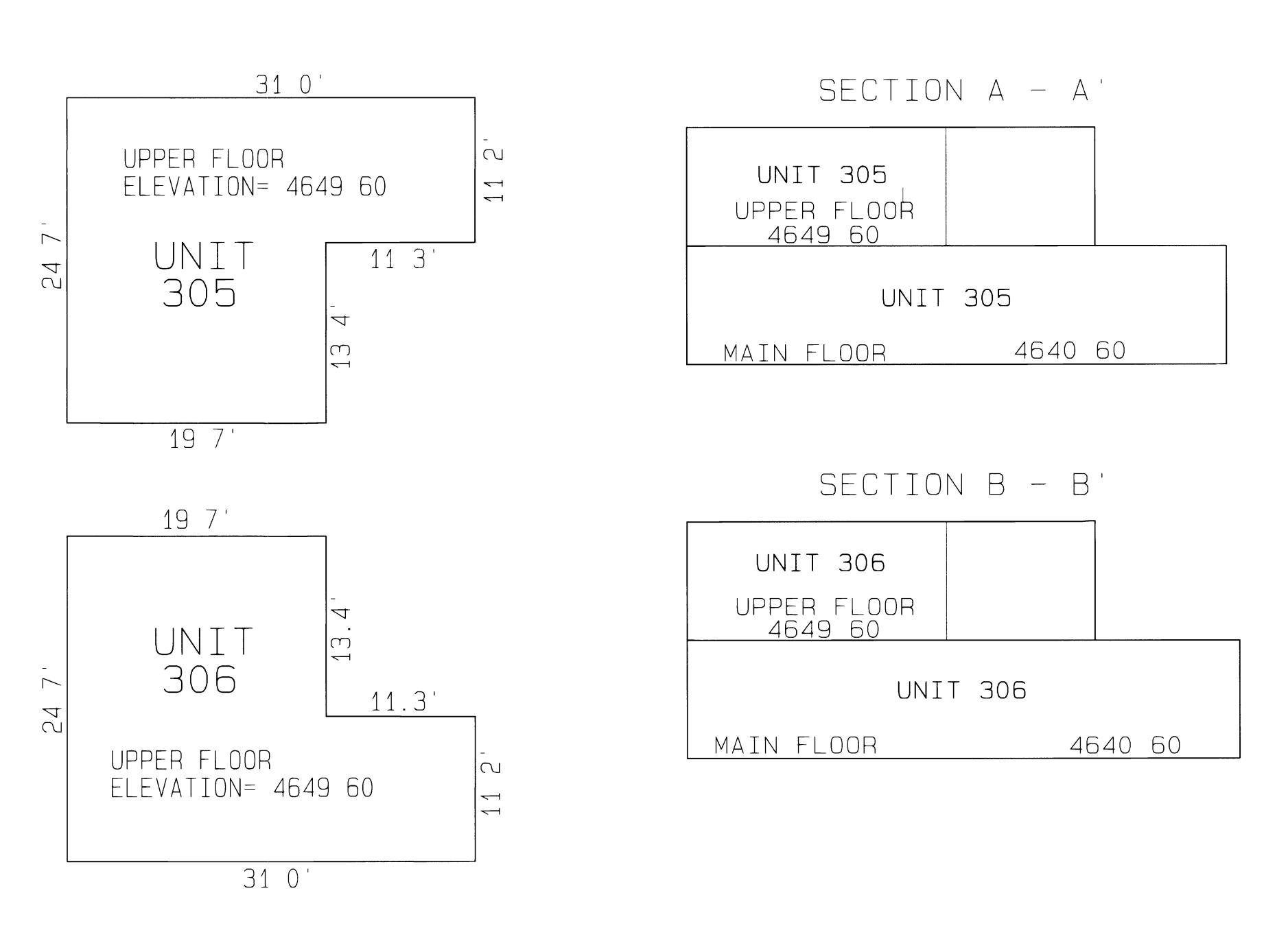
	OWNER'S CERTIFICATE
Estates Subdivision.	the following described property Lot 3 Block 4 Mesa County, Colorado together with those certain 2306, at Pages 120, 128 and 140 of the records of the Mesa
er certifies that the n prepared pursuant ace Estates IX Condo	nis Condominium Map of PALACE ESTATES IX CONDOMINIUMS to the purposes stated in the Condominium Declaration ominiums as recorded in Book 2306 at Page 660 in the e of Mesa County, State of Colorado
	en mesa county, state of colorado
	John Davis
	ARY PUB
	SUSAN J
DF COLORADO)	OTTMAN S
)ss OF MESA )	OF COLORADO
going owner s certi	November 2 1997 ficate was acknowledged before me this day
arch A D , 1997 by	John Davis
s my hand and officia	
557 Land,	Act, CO 81501
nission expires	11-2.97
CLERK	AND RECORDER'S CERTIFICATE
rby certify that thi 12 23 o clock P M	s instrument was filed for recording in my office this <b>12 Th</b> day of <b>March</b> A D 1997
ption No 1791051	Fee\$ 20." 142 SC
Monilea toll	Shirley Housed
esa Co Clerk L	Recorder Deputy (lerk
R'S STATEMENT	
······································	essional Land Surveyor licensed in the State of Colorado
state that this map cal and horizontal ]	was prepared under my direct supervision, that it depicts locations of each unit shown hereon and that it was made
mation required by (	thin the existing structures. This map also contains all C R S 38-33 3-209
WINDO MGUSTER	3.7.1997
Greedorm RLS 243	Date Date
MOMAL LAND	PALACE ESTATES IX CONDOMINIUMS
	LOCATED IN THE
	SE1/4 SW1/4 SEC. 8, T1S, R1E, U.M.
	D H SURVEYS INC.
	118 OURAY AVE – GRAND JUNCTION, CO
	(970) 245-8749

Date MARCH, 1997 Sneet 1 OF 2 01221401.tif

## PALACE ESTATES IX CONDOMINIUMS



#### NOT TO SCALE



CLERK AND RECORDER'S CERTIFICATE

I herby certify that this instrument was filed for recording in my offic at\_\_\_\_\_o clock\_\_\_M this\_\_\_\_\_day of\_\_\_\_\_A D , 1997 Reception No \_\_\_\_\_\_Fee\$\_\_\_\_\_

	PALACE EST	TATES IX CON	NDOMINIUMS
ıce	UNIT	S 305 ANI	D 306
	D H SURVEYS INC. 118 OURAY AVE - GRAND JUNCTION, CO. (970) 245-8749		
	Designed By S L H	Checked By M W D	Job No 198-97-23
	Drawn By TMODEL	Date MARCH, 1997	Sheet 2 OF 2
		01	221402.tif