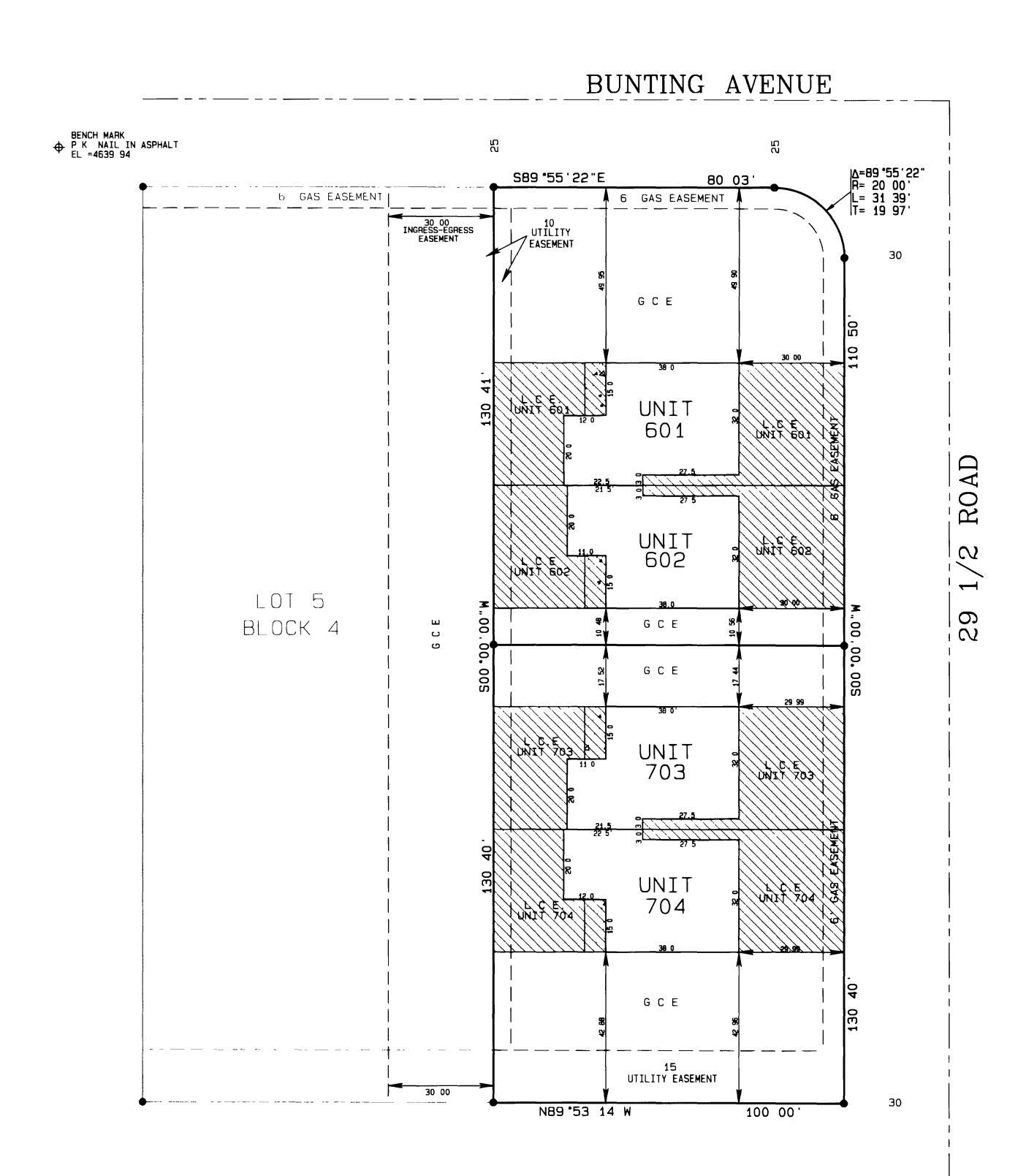
## CONDOMINIUM MAP OF

# PALACE ESTATES XII CONDOMINIUMS

LOT 6 & 7, BLOCK 4

PALACE ESTATES SUBDIVISION, MESA COUNTY, COLORADO



NOTICE According to Colorado law you must commence any legal action based upon any defect in this survey within three years after you first discover such defect. In no event may any action

based upon any defect in this survey be commenced more than

ten years from the date of the certification shown hereon

FINISH FLOOR ELEVATION ADDRESS 2949 BUNTING AVENUE ELEVATION

4644 00 602 4544 00 703 3643 08 4643 08

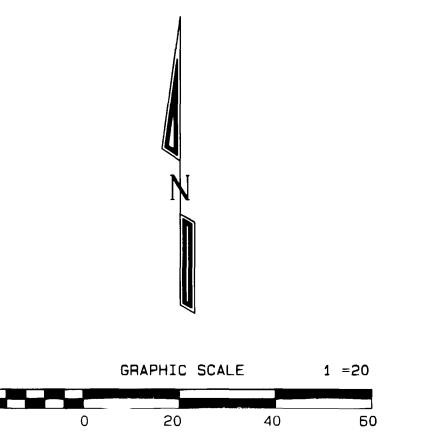
NOTE THE VERTICAL BOUNDARY OF EACH UNIT CONTINUES THROUGH THE ROOF OF THE SINGLE STORY GARAGE

> LEGEND SET #5 REBAR W/2 ALUM CAP STAMPED D H SURVEYS INC L S 24306

CONCRETE

L C E (LIMITED COMMON ELEMENT)

G C E GENERAL COMMON ELEMENT AS NOTED



#### OWNER'S CERTIFICATE


John Davis is the owner of the following described property. Lots 6 and 7, Block 4. Palace Estates Subdivision. Mesa County. Colorado. together with those certain easements recorded in Book 2306 at Pages 124 and 144 of the records of the Mesa County Clerk and Recorder. The owner certifies that this Condominium Map of PALACE ESTATES XII CONDOMINIUMS has been prepared pursuant to the purposes stated in the Condominium Declaration for Palace Estates XII Condominiums as recorded in Book. for Palace Estates XII Condominiums as recorded in Book 2306 at Page 717 in the Clerk and Recorder's Office of Mesa County State of Colorado

John Davis

STATE OF COLORADO) COUNTY OF MESA )

The forgoing owner s certificate was acknowledged before me this <u>lay</u>day of March A D 1997 by John Davis

My commission expires



#### CLERK AND RECORDER'S CERTIFICATE

I herby certify that this instrument was filed for recording in my office at 12.23 o clock P M this 12 day of March A D 1997

Reception No 1791054 Fee\$ 10 Pone 97 Drawn w106 Monitea Jodh Mesa Co Clark + Recorder by Seputy Clark

#### SURVEYOR'S STATEMENT

I Steven L Hagedorn a Professional Land Surveyor licensed in the State of Colorado do herby state that this map was prepared under my direct supervision—that it depicts the vertical and horizontal locations of each unit shown hereon—and that it was made from measurments upon and within the existing structures. This map also contains all the information required by C R S 38-33 3-209

3.7.1997

### PALACE ESTATES XII CONDOMINIUMS

LOCATED IN THE

SE1/4 SW1/4 SEC. 8, T1S, R1E, U.M.

D H SURVEYS INC.

118 OURAY AVE - GRAND JUNCTION, CO (970) 245-8749

Designed By S L H Checked By M W D

Drawn By TMODEL Date MARCH, 1997

01221701.tif

Job No 198-97-23