## N89°54'23"E 231.48 Found Rebor UTILITY AND IRRIGATION EASEMENT Lot 5 Lot 4 661 Ac 702 Ac CANYON LAND DRIVE N 89° 59 30" E - EASEMENTS scale 1'=40 Lot 2 Lot 3 .500 Ac THE BEARINGS CONSIDER THAT THE BEARING BETWEEN MCSM AT EI/4 AND CI/4 CORNERS FOUND MCSM FOUND REBAR 115 97 SET REBAR IN CONCRETE W/ALUM CAP AREA SUMMARY 3916 Acres ROADS & STREETS 0 444 Lot 1 1 507 Ac TOTAL ACRES 4 360 FOUND REBAR SET PK IN IN CONCRETE CONCRETE S 89° 54' 23" W 230.96 AT FENCE COR C 1/4 Section 16 E 1/4 Section 16 1650 28 SW Corner E I/4 SW I/4 NE I/4

## WILLIAM KEITH SUBDIVISION

## IN SWI/4 NEI/4 SECTION 16, T. IS., R.IE., UTE MERIDIAN MESA COUNTY, COLORADO

OWNERS STATEMENT AND DEDICATION

KNOW ALL MEN BY THESE PRESENTS: That the undersigned William Keith and Diane Keith are the owners of that real property situated in Mesa County, Colorado described as follows:

Beginning at the Southwest corner of the East of Section 16, Township 1 South, Range 1 East, of the Ute Meridian, thence S 89° 54' 23" W 230.94 feet, along the south line of the SWaNEa, thence N 0°00' 30" W 821.5 feet, thence N 89° 54' 23" E 231.48 feet to the west line of the Eastwanea of said Section 16, thence S 0° 01' 46" W 821.5 feet to the point of beginning.

That the said owners have caused the said real property to be laid out, platted and subdivided as shown on this plat under the name and style of William Keith Subdivision.

That the said owners do hereby dedicate the streets and roads, as shown, to the use of the public forever, and those portions labeled as utility easements are hereby dedicated for the installation and maintenance of utility lines or irrigation ditches and pipes.

That the expense for the improvements shall be financed by the seller or purchaser, and not by the County of Mesa.

IN WITNESS WHEREOF, William Keith and Diane Keith have caused their names to be subscribed.




STATE OF COLORADO )

COUNTY OF MESA)

The foregoing dedication was acknowledged before me this about of ALD., 1989, by William and Diane Keith.


Witness my hand and seal. My commission expires 6-7-93



SURVEYORS CERTIFICATE

I, Merritt P. Dismant, a Registered Land Surveyor in the State of Colorado, do hereby certify that the Survey of this subdivision was made under my supervision, and that the accompanying plat accurately and properly shows said subdivision.

Merrit P. Dismant, Colorado Land Surveyor 1009




APPROVALS:

Board of County Commissioners

Planning Commission

Utility Coordinating Committee



CLERK AND RECORDER'S CERTIFICATE

STATE OF COLORADO )

Fees Paid # 10.00

COUNTY OF MESA ) RECEPTION #: 1520261

I hereby certify that this instrument was filed in my office at

3:46 o'clock P.M. This 10th day of JULY A.D.,

1989, and is duly recorded in plat the Book 13 PAGE 442

Earl Source

Deputy

DRAWER J-37

Intermountain Technical Services Inc.

WILLIAM KEITH SUBDIVISION
IN SW 1/4 NE 1/4 SECTION 16
T.IS., R.IE. UTE MERIDIAN